Course Code: GEOG-502



FUNDAMENTALS OF NATURAL RESOURCE MANAGEMENT

M.A./M.Sc. 1st Semester



DEPARTMENT OF GEOGRAPHY AND NATURAL RESOURCE MANAGEMENT SCHOOL OF EARTH AND ENVIRONMENT SCIENCE UTTARAKHAND OPEN UNIVERSITY

(Teenpani Bypass, Behind Transport Nagar Haldwani (Nainital), Uttarakhand)



MANAGEMENT



DEPARTMENT OF GEOGRAPHY AND NATURAL RESOURCE MANAGEMENT SCHOOL OF EARTH AND ENVIRONMENT SCIENCE UTTARAKHAND OPEN UNIVERSITY Phone No. 05946-261123 Toll free No. 18001804025 Fax No. 05946-26424232, E. mail info@uou.ac.in Website: https;//uou.ac.in

Board of Studies			
Chairman	Convener		
Vice Chancellor	Professor P.D. Pant		
Uttarakhand Open University, Haldwani	School of Earth and Environment Science		
	Uttarakhand Open University, Haldwani		
Professor R.K. Pande (Retd)	Professor Subhakanta Mohapatra		
Head & Dean, Department of Geography	Head, Department of Geography		
DSB Campus, Nainital	IGNOU, New Delhi		
Professor Simrit Kahlon	Dr. Ranju Joshi Pandey		
Department of Geography	Department of Geography & NRM		
Panjab University, Chandigarh	School of Earth, and Environment Science		
	Uttarakhand Open University, Haldwani		
Dr. Pradeep Kumar Pant	Mr. Sudhanshu K.Verma		
Department of Geography & NRM	Department of Geography & NRM		
School of Earth and Environment Science	School of Earth and Environment Science		
Uttarakhand Open University, Haldwani	Uttarakhand Open University, Haldwani		

Programme Coordinator

Dr. Ranju Joshi Pandey Department of Geography and Natural Resource Management School of Earth and Environment Science Uttarakhand Open University, Haldwani

Sl. No.	Units Written By	Unit No.
1	Mr. Sudhanshu Kumar Verma Department of Geography and Natural Resource Management School of Earth and Environment Science Uttarakhand Open University, Haldwani, Nainital - 263139	1, 2, 7 & 9
2	Dr. Pushpa Assistant Professor Department of Geography Kumaun Kesari Pt. Badridutt Pandey, Govt. P. G. College Bageshwar-263642	3
3	Dr. Prabuddh Mishra Assistant Professor Department of Geography Shivaji College University of Delhi, New Delhi – 110027	4
4	Dr. Kritika Bora Assistant Professor DSB Campus, Nainital, - 263001	5, 6, & 8
5	Dr. Sonu Kaur Assistant Professor Department of Geography Doon University, Dehradun- 248001	10, 11 & 12

Unit Writes

Title	: Practical
ISBN	:
Copyright	: Uttarakhand Open University
Edition	: first (2023)

Published By : Uttarakhand Open University, Haldwani, Nainital-263139 Printed By :

CONTENTS

BLOCK-1 INTRODUCTION TO NATURAL RESOURCE MANAGEMENT

Unit-1	Definition, Nature & Classification of Resources	1-27
Unit-2	Concept, models and approaches to natural resources management	28-57
Unit-3	Problems of resource utilization; population pressure development	58-80
	and resource use	
Unit-4	Natural hazards and risk management	81-103
BLOCK	-2 SPATIAL DISTRIBUTION OF RESOURCES	
Unit-5	Global and Indian scenario; historical background	104-117
Unit-6	Resources exploitation, utilization vs exploitation	118-129
Unit-7	Resource depletion; soil, water, minerals, forests	130-168
BLOCK	-3 RESOURCE APPRAISAL	
Unit-8	Significance of resources appraisal in resource management	169-180
Unit-9	Appraisal of Land resources, geographical, geochemical	181-225
	geobotanical	
Unit-10	Use of GIS and remote sensing in resource appraisal	226-251
BLOCK	-4 RESOURCE DEVELOPMENT AND POLICY MAKING	
Unit-11	Gender issue and livelihood issues in natural resource	252-278
	management	
Unit-12	Community Based Natural Resource Management	279-297

BLOCK 1: INTRODUCTION TO NATURAL RESOURCES MANAGEMENT

UNIT 1 - DEFINITION, NATURE AND CLASSIFICATION OF RESOURCES

- 1.1 INTRODUCTION
- **1.2 DEFINITIONS**
- 1.3 DEFINITION, NATURE AND CLASSIFICATION OF RESOURCES
- 1.4 SUMMARY
- 1.5 GLOSSARY
- 1.6 ANSWER TO CHECK YOUR PROGRESS
- 1.7 REFERENCES
- 1.8 TERMINAL QUESTIONS

1.1 OBJECTIVES

After studying this chapter you will be able to:

- Providing a clear definition of natural resources.
- Discussing the different types of natural resources, including renewable and nonrenewable resources, and exploring the characteristics of each type.
- Examining the distribution of natural resources around the world, and discussing the implications of this distribution for economic development and geopolitical relations.
- Discussing the environmental impacts of natural resource extraction and use, and exploring the various strategies for mitigating these impacts and promoting sustainable natural resource management.

1.2 INTRODUCTION

Natural resources refer to the materials and substances found in the natural environment that can be used by humans for economic gain or other purposes. These resources can be either renewable or non-renewable. Renewable natural resources are those that can be replenished over time, either through natural processes or through human intervention. Examples of renewable resources include solar energy, wind energy, hydropower, timber, and fisheries. While nonrenewable natural resources, on the other hand, are finite and cannot be replenished once they are depleted. Examples of non-renewable resources include fossil fuels (coal, oil, and natural gas), minerals (such as iron, copper, and gold), and groundwater.

Natural resources are important for economic development and human well-being. They provide raw materials for industry, fuel for energy production, and food for sustenance. They also support ecosystems and provide habitat for a variety of plant and animal species. However, the exploitation of natural resources can also have negative impacts on the environment and local communities. Overexploitation can lead to the depletion of resources, environmental degradation, and conflicts over access and use of resources. Therefore, it is important to manage natural resources sustainably to ensure their long-term availability and benefits.

Natural resource management (NRM) is the process of managing the use and conservation of natural resources sustainably. It involves the use of scientific, technical, and

social knowledge to understand and manage the interactions between people and their environment and to promote the sustainable use of natural resources for the benefit of both present and future generations. Effective NRM requires a multidisciplinary approach, involving a wide range of stakeholders such as government agencies, local communities, NGOs, and private sector organizations. The process involves a range of activities such as resource assessment, planning, implementation, and monitoring and evaluation. The goal of NRM is to ensure that natural resources are used in a way that supports ecological sustainability, economic development, and social well-being. This involves balancing the needs of different stakeholders, including those of local communities, industry, and the environment. Effective NRM can lead to improved environmental outcomes, enhanced livelihoods for communities, and increased economic growth. There are several approaches to NRM, including community-based natural resource management (CBNRM), integrated natural resource management (INRM), and ecosystem-based management (EBM). These approaches emphasize the importance of involving local communities in decision-making, integrating natural resource management across sectors, and taking a holistic approach to ecosystem management.

One example of a successful NRM is the management of the Great Barrier Reef Marine Park in Australia. The Great Barrier Reef is the largest coral reef system in the world and is home to a wide range of marine biodiversity. The Marine Park was established in 1975 to protect the reef and its ecosystem and has since become a model for effective ecosystem-based management. The management of the Great Barrier Reef Marine Park involves a range of activities such as zoning, monitoring and research, and community engagement. Zoning is used to manage human activities such as fishing, tourism, and shipping, and to protect areas of high conservation value. Monitoring and research are used to track changes in the ecosystem and to inform management decisions. Community engagement is used to involve local communities in decision-making and to promote sustainable use of resources.

1.3 DEFINITION, NATURE AND CLASSIFICATION OF RESOURCES

Definitions:

Natural resources refer to the materials and substances that occur naturally in the environment and are used by humans to fulfill their needs. Here are some key definitions of natural resources:

Renewable resources: These are resources that are replenished naturally and can be used indefinitely without depleting their stock. Examples of renewable resources include solar energy, wind energy, hydropower, and biomass.

Non-renewable resources: These are resources that exist in finite amounts and cannot be replenished over a human time scale. Examples of non-renewable resources include fossil fuels (coal, oil, and natural gas), minerals (iron, copper, gold, and silver), and uranium.

Land resources: These are resources that occur naturally on land, such as soil, forests, grasslands, and minerals. Land resources provide a range of benefits, including food production, biodiversity, recreation, and cultural heritage.

Water resources: These are resources that occur naturally in bodies of water, such as rivers, lakes, and oceans. Water resources provide a range of benefits, including drinking water, irrigation, hydroelectric power, and recreational activities.

Air resources: These refer to the Earth's atmosphere, which is a mixture of gases that surround the planet. Air resources provide important benefits, including the regulation of the Earth's climate and the support of life through the provision of oxygen.

Biodiversity: This refers to the variety of life forms that exist in the environment, including plants, animals, and microorganisms. Biodiversity provides a range of benefits, including food production, genetic resources, and ecosystem services.

Natural resources are essential for human well-being and economic development, but their availability and quality can be affected by natural and human-made factors, such as climate change, pollution, overuse, and land-use change. Sustainable management of natural resources involves balancing the needs of current and future generations while minimizing negative impacts on the environment.

Natural resources management (NRM) is a complex and interdisciplinary field that involves the sustainable management and conservation of natural resources for the benefit of both present and future generations. NRM encompasses a wide range of activities, including planning, monitoring, and evaluation of natural resources, and involves the collaboration of multiple stakeholders such as government agencies, local communities, NGOs, and private sector organizations.

Some definitions of natural resources management:

"Natural resources management refers to the use of scientific, technical, and social knowledge to understand and manage the interactions between people and their environment, and to promote the sustainable use of natural resources for the benefit of both present and future generations".

"Natural resource management involves the coordination of multiple sectors, actors, and interests to achieve sustainable use and conservation of natural resources. This includes balancing ecological sustainability, economic development, and social well-being".

"Natural resources management is the process of using and protecting natural resources sustainably, taking into account social, economic, and environmental considerations, and involving stakeholders in decision-making processes".

Natural resources management and geography are closely related fields, as geography provides the spatial context and tools for understanding the distribution, availability, and use of natural resources. The integration of geography and natural resources management is essential for promoting sustainable use and conservation of natural resources.

Natural resources geography is a branch of geography that focuses on the spatial distribution, availability, and utilization of natural resources in the environment. Here are some key definitions related to natural resources geography:

Spatial distribution: This refers to the pattern of the occurrence of natural resources in space. Natural resources may be concentrated in certain areas or dispersed throughout a region or the globe. Understanding the spatial distribution of natural resources is important for their efficient and sustainable management.

Resource availability: This refers to the extent to which natural resources are present and accessible for use. Factors such as geology, climate, and land-use change can affect the availability of natural resources.

Resource utilization: This refers to how natural resources are used by humans for economic, social, and environmental purposes. Natural resources may be used for energy production, food production, industrial processes, recreation, or cultural purposes.

Resource management: This refers to the planning, implementation, and evaluation of strategies for the sustainable use and conservation of natural resources. Resource management involves balancing the needs of different stakeholders, including local communities, governments, and industries, while minimizing negative impacts on the environment.

Environmental sustainability: This refers to the use of natural resources in a way that does not deplete or degrade the environment, and that meets the needs of present and future generations. Sustainable natural resource management requires the integration of environmental, economic, and social factors in decision-making processes.

Natural hazards: These are natural events or processes that have the potential to cause harm to human life, property, or the environment. Natural hazards include earthquakes, floods, hurricanes, and wildfires, and can have significant impacts on natural resources.

Natural resources geography is an important field for understanding the interactions between human societies and the natural environment, and for developing strategies for sustainable natural resources management. By understanding the spatial distribution, availability, and utilization of natural resources, geographers can help inform policy decisions and contribute to the development of sustainable societies.

Some definitions of natural resources management of geography:

"Natural resources management of geography is a field that involves the application of geographic information and analysis tools to support the planning, monitoring, and evaluation of natural resources management activities. It includes the analysis of spatial patterns and processes of natural resources, as well as the social and cultural factors that affect their availability and use".

"Geography plays a critical role in natural resources management, as it provides the tools and methods for understanding and analyzing spatial patterns and processes. Geospatial analysis and mapping tools are used to identify and quantify natural resources, to assess the impact of human activities on the environment, and to plan and implement resource management strategies".

"Natural resources management of geography is a multidisciplinary field that combines the physical, social, and cultural dimensions of natural resources management. It encompasses the integration of ecological, economic, and social perspectives, as well as the participation of multiple stakeholders in decision-making processes".

Types of Natural Resources

Natural resources can be classified into various types based on their origin, characteristics, and uses. Here are some common types of natural resources, along with brief explanations and references:

Renewable resources: These are resources that can be replenished naturally and sustainably, such as solar, wind, water, geothermal, and biomass energy. They are considered environmentally friendly and are increasingly being used to meet growing energy demands.

Renewable resources are natural resources that can be replenished naturally and sustainably over a relatively short period. These resources are considered environmentally friendly and are increasingly being used as alternatives to non-renewable resources, which are finite and can have negative environmental impacts. Here are some common types of renewable resources, along with brief explanations:

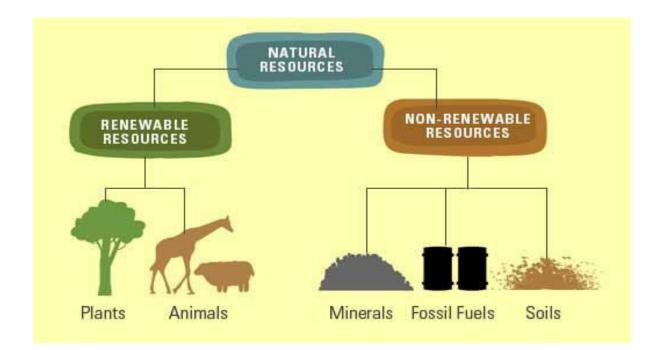


Fig: 1.1 Types of Natural Resources, Source Google Image

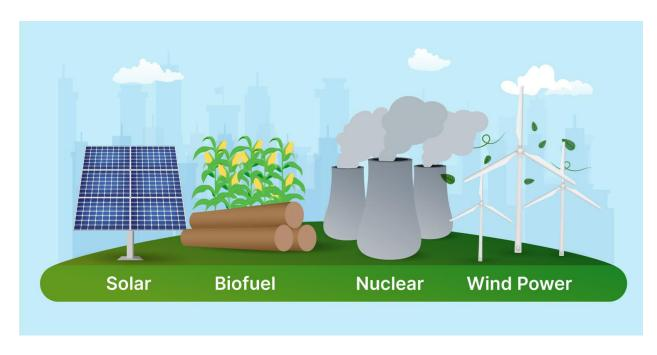


Fig: 1.2 Renewable resources, Source Google Image

Solar energy: This is energy derived from the sun, which can be captured and converted into electricity or heat through solar panels or thermal collectors. Solar energy is abundant and clean, and its use is rapidly growing worldwide.

Wind energy: This is energy derived from the wind, which can be captured and converted into electricity through wind turbines. Wind energy is also abundant and clean, and its use is growing rapidly in many countries.

Hydropower: This is energy derived from moving water, such as rivers or ocean tides, which can be captured and converted into electricity through turbines. Hydropower is a mature technology and is the largest source of renewable electricity worldwide.

Geothermal energy: This is energy derived from the heat of the earth's crust, which can be captured and converted into electricity or heat through geothermal power plants or heat pumps. Geothermal energy is a reliable and stable source of renewable energy, but its use is limited to areas with high geothermal activity.

Biomass energy: This is energy derived from organic matter, such as wood, crop residues, or animal waste, which can be burned or converted into biogas or liquid fuels. Biomass energy is widely used in developing countries and can help reduce reliance on fossil fuels.

The use of renewable resources is seen as a key solution to addressing the challenges of climate change, energy security, and sustainable development. However, their deployment and integration into energy systems require overcoming technical, economic, and social barriers.

Non-renewable resources: These are resources that are finite and cannot be replenished once they are depleted, such as fossil fuels (coal, oil, natural gas), minerals (iron, copper, gold), and precious stones (diamonds, rubies). They are essential for economic development but their extraction and use can have negative environmental impacts.

Non-renewable resources are natural resources that are limited in supply and cannot be replenished over short periods. These resources are often referred to as finite resources, and their exploitation can have negative environmental impacts. Here are some common types of nonrenewable resources, along with brief explanations: **Fossil fuels:** These are energy sources derived from ancient organic matter, such as coal, oil, and natural gas. They are the primary sources of energy for electricity generation, transportation, and heating. Fossil fuels are finite and emit greenhouse gases when burned, contributing to climate change.

Minerals and metals: These include metals like copper, iron, and aluminum, and minerals like gold, silver, and diamonds. They are used in a variety of industrial and consumer products, from



Fig: 1.3 Fossil fuels, Source Google Image

electronics to construction materials. Mining and processing of these resources can have negative environmental impacts, such as soil erosion and water pollution.

Nuclear fuel: This includes uranium and other radioactive materials used in nuclear power plants to generate electricity. Nuclear energy is a non-renewable resource that emits low amounts of greenhouse gases, but the production, transportation, and disposal of nuclear waste is a major concern.

The exploitation of non-renewable resources poses significant environmental, social, and economic challenges, including resource depletion, air and water pollution, habitat destruction, and conflicts over resource ownership and distribution. To address these challenges, there is growing interest in transitioning to more sustainable and renewable sources of energy and materials.

Land resources: These are resources that are derived from land, such as soil, water, and forests. They are critical for agriculture, forestry, and biodiversity conservation, but their misuse can lead to land degradation, desertification, and deforestation.

Land resources refer to the natural resources present on the earth's surface, such as soil, water, forests, minerals, and wildlife. These resources are essential for human survival and economic development, and their sustainable management is crucial for the long-term well-being of both humans and the environment. Here are some examples of land resources:



Fig: 1.4 Land Resource, Source Google Image

Soil: Soil is a natural resource that is essential for agriculture and forestry. It is the foundation for growing crops and supporting natural vegetation. Soil is also important for filtering and storing water, regulating the climate, and providing habitat for wildlife.

Water: Water is a critical resource for human and animal consumption, agriculture, and industrial uses. It is essential for maintaining ecosystems and supporting biodiversity. However, water resources are becoming increasingly scarce due to population growth, climate change, and pollution.



Fig: 1.5 Water resource, Source Google Image

Forests: Forests are a vital resource for providing timber, fuelwood, and other forest products. They also provide ecosystem services such as carbon storage, water regulation, and biodiversity conservation. However, deforestation and forest degradation are major environmental challenges that can lead to soil erosion, water pollution, and habitat loss.



Fig: 1.6 Forest resource, Source Google Image

Minerals: Minerals are non-renewable resources that are extracted from the earth for use in a variety of industrial and consumer products. They include metals such as iron, copper, and gold, as well as non-metallic minerals such as salt and gypsum. Mining and processing of minerals can

have negative environmental impacts, including soil erosion, water pollution, and habitat destruction.

Wildlife: Wildlife is an important land resource that supports ecological processes and provides cultural and economic benefits. It includes wild animals, birds, and fish that are hunted, fished, or harvested for food, recreation, or trade. However, overexploitation, habitat loss, and climate change are major threats to wildlife populations.



Fig: 1.7 Wildlife, Source Google Image

The sustainable management of land resources is critical for ensuring their long-term availability and maintaining ecosystem services that support human well-being. This requires careful planning, monitoring, and regulation to ensure that land use practices are sustainable and do not cause harm to the environment.

Water resources: These are resources that are derived from freshwater and saltwater sources, such as rivers, lakes, oceans, and groundwater. They are essential for human consumption, agriculture, industry, and ecosystem services, but their overuse and pollution can lead to water scarcity and degradation.

Water resources are one of the most important natural resources on Earth, and they play a crucial role in supporting human societies and ecosystems. Water resources refer to all of the water present on Earth, including surface water (lakes, rivers, and streams), groundwater, and atmospheric water. Here are some key aspects of water resources:

Availability: Water resources are not evenly distributed around the world, and some regions experience water scarcity due to physical, economic, or social factors. Climate change is also expected to affect the availability of water resources in many parts of the world, leading to increased water stress and competition among different users.

Quality: The quality of water resources is essential for ensuring their suitability for different uses, including human consumption, agriculture, industry, and ecosystem services. Water quality can be affected by natural and human-made factors, such as pollution, land use practices, and climate change.

Management: The sustainable management of water resources is essential for ensuring their availability and quality for future generations. Water management involves a range of activities, including water allocation, water treatment and distribution, and water conservation and efficiency. Effective water management also requires collaboration among different stakeholders and the use of integrated approaches that consider social, economic, and environmental factors.

Challenges: There are several challenges associated with water resources management, including competing demands for water, unsustainable use practices, water pollution, and climate change. These challenges require innovative solutions and policies that balance the needs of different users and ensure the long-term sustainability of water resources.

Solutions: Some several approaches and technologies can help address the challenges facing water resources management. These include water reuse and recycling, desalination, improved irrigation practices, and watershed management. In addition, policies and regulations that promote sustainable water use and protect water quality are also essential.

The sustainable management of water resources is critical for ensuring their availability and quality for future generations. This requires a comprehensive understanding of the complex interactions between water, society, and the environment, as well as innovative solutions and policies that balance the needs of different users.

Air resources: These are resources that are derived from the atmosphere, such as oxygen, nitrogen, and carbon dioxide. They are essential for human survival and climate regulation, but their pollution by human activities can lead to air quality degradation and climate change.

Air resources refer to the Earth's atmosphere, which is a mixture of gases that surrounds the planet. The atmosphere provides important benefits, including the regulation of the Earth's climate and the support of life through the provision of oxygen. Here are some key aspects of air resources:

Composition: The Earth's atmosphere is composed of several gases, including nitrogen, oxygen, carbon dioxide, and trace amounts of other gases. The composition of the atmosphere can be affected by natural and human-made factors, such as volcanic activity, forest fires, and industrial emissions.

Quality: Air quality is essential for human health and the environment. Poor air quality can cause respiratory problems, cardiovascular disease, and other health effects. Air quality can be affected by natural and human-made factors, such as pollution, weather patterns, and emissions from transportation and industry.

Management: The management of air resources involves the control of emissions and the monitoring of air quality. Air pollution control measures include the use of emission controls on vehicles and industry, the promotion of cleaner energy sources, and the enforcement of regulations and standards.

Challenges: There are several challenges associated with the management of air resources, including the increasing demand for energy, the need for economic growth, and the impact of climate change. Addressing these challenges requires innovative solutions and policies that balance economic, social, and environmental considerations.

Solutions: Some several approaches and technologies can help address the challenges facing air resources management. These include the promotion of energy efficiency and conservation, the

use of renewable energy sources, the adoption of low-emission transportation systems, and the enforcement of regulations and standards to control emissions.

The sustainable management of air resources is critical for protecting human health and the environment. This requires a comprehensive understanding of the complex interactions between the atmosphere, society, and the environment, as well as innovative solutions and policies that balance the needs of different users.

Nature of Natural Resource Management:

The nature of natural resources management (NRM) is complex and dynamic, as it involves the sustainable use and conservation of natural resources in a constantly changing environment. NRM is a multidisciplinary field that integrates scientific, economic, social, and cultural perspectives and involves the participation of multiple stakeholders, including government agencies, local communities, NGOs, and private sector organizations.

Multidisciplinary: NRM is a multidisciplinary field that integrates knowledge from various disciplines, including ecology, economics, sociology, anthropology, geography, and political science, to address the complex and interrelated challenges of managing natural resources sustainably.

Dynamic: NRM is dynamic, as it involves the management of natural resources in a constantly changing environment, affected by natural processes, human activities, and global changes such as climate change and globalization.

Participatory: NRM is participatory, as it involves the participation of multiple stakeholders in decision-making processes, including local communities, indigenous peoples, women, youth, and other vulnerable groups.

Sustainable: NRM is focused on promoting the sustainable use and conservation of natural resources, taking into account the ecological, economic, and social dimensions of sustainability.

Nature of Natural Resources Management special reference to Geography

The nature of natural resources management (NRM) is inherently spatial, and therefore geography plays a critical role in the study and management of natural resources. Geography

provides the spatial context and tools for understanding the distribution, availability, and use of natural resources, and enables the analysis of spatial patterns and processes of natural resources.

Spatial: Geography is a spatial science, and therefore plays a critical role in the study and management of natural resources. Geography provides the tools and methods for analyzing spatial patterns and processes of natural resources and enables the identification of resource hotspots, resource depletion areas, and areas of conflict over natural resources.

Multidisciplinary: NRM is a multidisciplinary field that integrates scientific, economic, social, and cultural perspectives, and geography plays a critical role in integrating these different perspectives into a spatially explicit framework.

Participatory: NRM is participatory, and geography provides the tools and methods for participatory mapping, which enables local communities and stakeholders to participate in decision-making processes related to natural resources management.

Dynamic: NRM is dynamic, as it involves the management of natural resources in a constantly changing environment, affected by natural processes, human activities, and global changes such as climate change and globalization. Geography provides the tools and methods for modeling and predicting the impacts of these changes on natural resources.

Classification of Natural Resources Management:

Natural resource management (NRM) is a broad term that encompasses the management of all resources that are derived from natural ecosystems. NRM includes the management of both renewable resources (such as forests, wildlife, and water) and non-renewable resources (such as minerals and fossil fuels). There are many ways to classify NRM, depending on the criteria used. Here are some common classifications:

Based on the type of resource: This classification divides NRM into different categories based on the type of resource being managed. For example, some common categories include forest resource management, wildlife management, water resource management, and fisheries management.

Natural Resources Management Classification Based on the Type of Resource:

Classification of Natural Resource Management based on the type of resource being managed includes several categories. Here are some common categories in detail:

Forest Resource Management: Forest resource management involves the conservation, protection, and sustainable use of forest resources. It includes activities such as forest inventory, forest planning, forest protection, and forest restoration. Forest resource management also includes the management of timber, non-timber forest products, and wildlife in forests. The Forest Stewardship Council (FSC) is one of the organizations that promote sustainable forest management.

Wildlife Management: Wildlife management involves the conservation, protection, and sustainable use of wildlife resources. It includes activities such as wildlife population monitoring, wildlife habitat management, wildlife disease control, and wildlife hunting regulation. Wildlife management also includes the management of wildlife in protected areas such as national parks, game reserves, and wildlife sanctuaries. The International Union for Conservation of Nature (IUCN) is one of the organizations that promote wildlife conservation.

Water Resource Management: Water resource management involves the conservation, protection, and sustainable use of water resources. It includes activities such as water quality monitoring, water allocation management, water use efficiency, and water pollution control. Water resource management also includes the management of water supply for domestic, agricultural, industrial, and environmental purposes. The World Water Council is one of the organizations that promote sustainable water resource management.

Fisheries Management: Fisheries management involves the conservation, protection, and sustainable use of fishery resources. It includes activities such as fish stock assessment, fishing quota management, fishing gear regulation, and fishing vessel monitoring. Fisheries management also includes the management of aquaculture, which is the farming of fish, shellfish, and aquatic plants. The Food and Agriculture Organization of the United Nations (FAO) is one of the organizations that promote sustainable fisheries management.

Based on the scale of management: This classification divides NRM into different categories based on the scale at which the management is being carried out. For example, some common categories include national-level NRM, regional-level NRM, and local-level NRM.

Natural Resources Management Classification Based on the Scale of Management:

Classification of Natural Resource Management based on the scale of management includes several categories. Here are some common categories in detail:

National Level NRM: National level NRM involves the management of natural resources at the country level. It includes activities such as policy formulation, legislation, and coordination among various government agencies. National-level NRM also involves the management of large-scale natural resources such as national parks, protected areas, and large river basins.

Regional Level NRM: Regional level NRM involves the management of natural resources within a region or a sub-national level. It includes activities such as land use planning, watershed management, and biodiversity conservation. Regional-level NRM also involves the management of shared natural resources such as transboundary rivers, shared forests, and shared marine resources.

Local Level NRM: Local level NRM involves the management of natural resources at the community level. It includes activities such as community-based natural resource management, participatory forest management, and community-based wildlife conservation. Local-level NRM also involves the management of small-scale natural resources such as community forests, community fisheries, and community-based tourism.

Global Level NRM: Global level NRM involves the management of natural resources at the international level. It includes activities such as international treaties, conventions, and agreements related to natural resource management. Global-level NRM also involves the management of global natural resources such as the oceans, atmosphere, and biodiversity.

Based on the approach: This classification divides NRM into different categories based on the approach used for management. For example, some common categories include ecosystem-based management, community-based management, and integrated resource management.

Natural Resources Management Classification Based on the Approach:

Classification of Natural Resource Management based on the approach includes several categories. Here are some common categories in detail:

Ecosystem-based approach: This approach to natural resource management recognizes the importance of natural ecosystems and their services in sustaining human well-being. It involves managing natural resources in a way that maintains the integrity of ecosystems and their functions. This approach emphasizes the need to address the root causes of ecosystem degradation, rather than just treating the symptoms.

Community-based approach: This approach to natural resource management involves empowering local communities to manage their natural resources sustainably. It recognizes that local communities have a deep knowledge of their environment and the natural resources within it. This approach involves working with communities to develop their natural resource management plans and providing them with the necessary support to implement them.

Market-based approach: This approach to natural resource management involves using market mechanisms, such as payments for ecosystem services, to incentivize sustainable natural resource management. It recognizes that natural resources have an economic value and that this value can be harnessed to support sustainable management practices. This approach involves working with market actors to create incentives for sustainable natural resource management.

Integrated approach: This approach to natural resource management involves considering the interactions between different natural resources and their management needs. It recognizes that natural resources are interconnected and that managing them in isolation can lead to unintended consequences. This approach involves developing integrated natural resource management plans that consider the needs of different stakeholders and the interactions between different natural resources.

Natural Resources Management based on the objective: This classification divides NRM into different categories based on the objective of the management. For example, some common categories include conservation-oriented NRM, sustainable development-oriented NRM, and disaster risk reduction-oriented NRM.

Natural Resources Management Classification Based on the Objective:

Classification of Natural Resource Management based on the objective includes several categories. Here are some common categories in detail:

Conservation-oriented NRM: This type of natural resource management aims to preserve and protect natural resources for their intrinsic value and biodiversity conservation. It involves activities such as protected area management, habitat restoration, and endangered species conservation.

Sustainable use-oriented NRM: This type of natural resource management aims to use natural resources in a way that maintains their productivity and ensures their availability for future generations. It involves activities such as sustainable forestry, fisheries management, and sustainable agriculture.

Development-oriented NRM: This type of natural resource management aims to use natural resources to support economic development and poverty reduction. It involves activities such as mineral extraction, hydropower development, and tourism development.

Risk-oriented NRM: This type of natural resource management aims to reduce the risk of natural disasters and manage the impacts of climate change. It involves activities such as flood management, drought management, and adaptation to climate change.

1.4 SUMMARY

Natural resources are materials and substances that exist in nature and have economic, environmental, and social value. They are essential for human survival, development, and wellbeing. Natural resources can be classified into various categories such as renewable and nonrenewable resources, land resources, water resources, and air resources.

Effective management of natural resources is crucial for sustainable development and the preservation and protection of our planet's ecosystems. The management of natural resources is a complex and multidisciplinary field, requiring collaboration between different fields such as ecology, economics, geography, and policy. The classification of natural resources management

based on the approach, scale, and objectives provides a framework for understanding the different ways in which natural resources can be managed.

The sustainable management of natural resources requires a balance between the needs of different stakeholders, including local communities, governments, and industries, while minimizing negative impacts on the environment. Natural resources geography plays an essential role in understanding the spatial distribution, availability, and utilization of natural resources.

1.5 GLOSSARY

- Adaptive management: A management approach that involves continuous monitoring and evaluation of natural resources and adjusting management practices based on new information and changing conditions.
- Air resources: Natural resources that include the atmosphere, air quality, and climate, and are essential for human health and the environment.
- **Biodiversity:** The variety of life on Earth, including the diversity of species, ecosystems, and genetic variation within species.
- Ecological footprint: The amount of land and resources required to support human activities and consumption patterns, and the impact of those activities on the environment.
- Ecosystem services: The benefits that people derive from natural ecosystems, including provisioning services (such as food, water, and raw materials), regulating services (such as climate regulation and pest control), cultural services (such as recreation and spiritual value), and supporting services (such as nutrient cycling and soil formation).
- Ecosystem-based management: A management approach that focuses on the conservation and management of entire ecosystems, rather than individual species or resources.
- **Integrated natural resources management:** A management approach that considers the interrelationships between different natural resources and integrates multiple management strategies to achieve sustainable development.
- Land resources: Natural resources that include soil, forests, grasslands, and wetlands, and provide the basis for agriculture, forestry, and other land-based activities.

- **Natural resources management:** The process of managing natural resources sustainably to meet the needs of the present and future generations.
- **Natural resources:** Materials and substances that occur naturally in the environment and have economic, environmental, and social value.
- Non-renewable resources: Natural resources that are finite and cannot be replenished within a human time frame, such as fossil fuels and minerals.
- **Participatory management:** A management approach that involves the active participation of local communities and stakeholders in decision-making processes.
- **Renewable resources:** Natural resources that can be replenished or regenerated within a relatively short period, such as solar, wind, water, and biomass.
- **Sustainable development:** Development that meets the needs of the present without compromising the ability of future generations to meet their own needs.
- Water resources: Natural resources that include surface water, groundwater, and precipitation, and are essential for human survival, agriculture, and industry.

1.6 ANSWER TO CHECK YOUR PROGRESS

1. What is natural resource management (NRM)?

- a. The use and conservation of natural resources
- b. The exploitation of natural resources for profit
- c. The destruction of natural resources for industrial growth
- d. The abandonment of natural resources for environmental protection

Answer: a.

2. What are the two broad categories of natural resources?

- a. Renewable and non-renewable
- b. Indigenous and foreign
- c. Public and private
- d. Organic and inorganic

Answer: a.

3. Which of the following is a non-renewable resource?

- a. Water
- b. Timber

- c. Petroleum
- d. Wind

Answer: c.

4. Which of the following is an example of sustainable natural resource management?

- a. Clear-cutting a forest for timber production
- b. Overfishing a lake for commercial purposes
- c. Implementing rotational grazing practices on a ranch
- d. Polluting a river for industrial development

Answer: c.

5. What is the goal of natural resource management?

- a. To exploit natural resources for profit
- b. To destroy natural resources for industrial growth
- c. To conserve natural resources for future generations
- d. To abandon natural resources for environmental protection

Answer: c.

6. Which of the following is an example of a renewable resource?

- a. Fossil fuels
- b. Minerals
- c. Solar energy
- d. Natural gas

Answer: c.

7. What is the relationship between natural resource management and sustainable development?

- a. Natural resource management is the opposite of sustainable development
- b. Natural resource management is an important component of sustainable development
- c. Natural resource management has no impact on sustainable development
- d. Natural resource management is detrimental to sustainable development

Answer: b.

8. What is the role of government in natural resource management?

- a. To exploit natural resources for profit
- b. To regulate the use and conservation of natural resources

- c. To destroy natural resources for industrial growth
- d. To abandon natural resources for environmental protection

Answer: b.

9. Which of the following is a common challenge in natural resource management?

- a. Lack of public awareness and involvement
- b. Overuse and depletion of natural resources
- c. Insufficient funding for natural resource management programs
- d. All of the above

Answer: d.

10 Which of the following is a type of natural resource management?

- a. Wildlife management
- b. Climate change denial
- c. Industrialization
- d. Deforestation

Answer: a.

1.7 REFERENCES

Gassner, A., Langer, L., & Pfefferkorn, W. (2017). Geography and natural resources management. In The SAGE Handbook of Environmental Management (pp. 3-17). Sage Publications.

Lu, D., Mausel, P., Brondizio, E., & Moran, E. (2004). Change detection techniques. International Journal of Remote Sensing, 25(12), 2365-2407.

Stanturf, J. A., Madsen, P., & Lamb, D. (2014). Forest landscape restoration: Integrating natural and social sciences. World Forests, Springer.

United Nations Water. (2021). Water resources. Retrieved from https://www.unwater.org/water-facts/water-resources/

United States Environmental Protection Agency. (2021). Water quality. Retrieved from https://www.epa.gov/waterquality

United States Environmental Protection Agency. (2021). Air quality. Retrieved from https://www.epa.gov/air-quality

World Health Organization. (2021). Air pollution. Retrieved from https://www.who.int/news-room/air-pollution

Convention on Biological Diversity. (2021). Ecosystem-based approaches to adaptation. Retrieved from https://www.cbd.int/ecosystem/

United Nations Environment Programme. (2021). Integrated natural resources management. Retrieved from https://www.unep.org/resources/report/integrated-natural-resources-managem

United Nations Office for Disaster Risk Reduction. (2021). Risk reduction and resilience. Retrieved from https://www.undrr.org/what-we-do/risk-reduction-and-resilience

1.8 TERMINAL QUESTIONS

- 1. What are renewable natural resources, and how are they different from non-renewable natural resources?
- 2. What are some examples of non-renewable natural resources, and how are they extracted and used?
- 3. What are the different types of energy resources, and how do they impact the environment?
- 4. How do we manage water resources, and what are some of the challenges associated with water resource management?
- 5. How do we manage land resources, and what are some of the environmental and social impacts of land use?
- 6. What are some of the most important biodiversity hotspots in the world, and how can we protect them?
- 7. What are some of the key issues associated with managing natural resources in developing countries, and how can we address these issues?
- 8. How do we balance economic development and natural resource management, and what are some of the key strategies for achieving sustainable development?

- 9. What are some of the ethical considerations associated with natural resource management, and how can we ensure that natural resources are managed in a just and equitable way?
- 10. How can we engage local communities in natural resource management, and what are some of the benefits of community-based natural resource management?
- 11. What is the definition of a natural resource, and how do we classify different types of natural resources?
- 12. How do natural resources contribute to economic development, and what are some of the challenges associated with managing natural resources for sustainable development?
- 13. How are natural resources distributed around the world, and what are some of the geopolitical implications of natural resource distribution?
- 14. What are some of the key drivers of natural resource extraction and use, and how do these drivers vary across different regions and sectors?
- 15. How do natural resources interact with the environment, and what are some of the environmental impacts of natural resource extraction and use?

UNIT 2 - CONCEPT, MODELS AND APPROACHES TO NATURAL RESOURCES MANAGEMENT

2.1 OBJECTIVES

2.2 INTRODUCTION

2.3 CONCEPT, MODELS AND APPROACHES TO NATURAL RESOURCES MANAGEMENT

- 2.4 SUMMARY
- 2.5 GLOSSARY

2.6 ANSWER TO CHECK YOUR PROGRESS

2.7 REFERENCES

2.8 TERMINAL QUESTIONS

2.1 OBJECTIVES

Reading this Unit will help the students in clearing their concepts as regards the following:

- > Introduce the concept of natural resource management.
- > Explore different models and approaches used in natural resource management.
- ▶ Highlight the benefits and challenges associated with each approach.
- Promote a holistic perspective that considers the interconnections between natural resources, human communities, and the environment.
- > Provide a foundation for further exploration and study of natural resource management.

2.2 INTRODUCTION

Natural resources management (NRM) is a critical field that encompasses the planning, implementation, monitoring, and evaluation of the sustainable use and conservation of natural resources. Geography plays a vital role in NRM by providing a spatial context for understanding the distribution and characteristics of natural resources and the human activities that impact them. There are several models and approaches to NRM, including the ecosystem approach, adaptive management, community-based natural resources management (CBNRM), and integrated natural resources management (INRM). Each approach has its strengths and weaknesses, and the choice of approach depends on the specific context and objectives of management.

This chapter will provide an in-depth analysis of the concept, models, and approaches to NRM with special reference to geography. It will explore the role of geography in NRM and the tools and techniques used in the field, such as geographic information systems (GIS), remote sensing, and spatial analysis. The chapter will also examine case studies of successful NRM implementation and discuss the challenges and opportunities for NRM in the future.

2.3 CONCEPT, MODELS AND APPROACHES TO NATURAL RESOURCES MANAGEMENT

Definition of Natural Resources Management from a Geographical Perspective:

Natural resources management (NRM) refers to the sustainable use and conservation of natural resources, such as water, land, forests, wildlife, and minerals, in a way that meets the needs of present and future generations. Geography plays a crucial role in NRM by providing a spatial context for understanding the distribution and characteristics of natural resources and the human activities that impact them.

From a geographical perspective, NRM involves the identification, mapping, and analysis of natural resources and their distribution across landscapes, regions, and countries. It also involves the consideration of the physical, biological, and social processes that shape natural resource systems and the interactions between these processes and human activities. Geographic information systems (GIS), remote sensing, and spatial analysis are among the tools and techniques used in NRM to collect, process, and analyze spatial data.

The concept of NRM from a geographical perspective emphasizes the importance of understanding the spatial patterns and processes that influence natural resources and their management. This understanding can help to identify areas of high conservation value, areas of high resource use, and areas where conflicts may arise between different stakeholders. By integrating spatial information with socio-economic data, NRM can facilitate the development of effective policies and management strategies that balance conservation and development objectives.

Spatial Distribution of Natural Resources and its Implications for Management:

The spatial distribution of natural resources refers to their arrangement across the landscape or region, including their abundance, diversity, and accessibility. Understanding the spatial distribution of natural resources is essential for effective natural resources management

(NRM) as it can help identify areas of high conservation value, areas of high resource use, and areas where conflicts may arise between different stakeholders. In this section, we will discuss the implications of spatial distribution for NRM and provide examples from different natural resource sectors.

Water resources: The spatial distribution of water resources varies greatly depending on factors such as climate, topography, and hydrology. In arid and semi-arid regions, water is often scarce, and its availability is unevenly distributed. Understanding the spatial distribution of water resources can help identify areas of high water stress and inform water allocation and management decisions. For example, the Water Poverty Index (WPI) is a spatial analysis tool that combines various indicators to assess water availability, access, use, and environmental sustainability at a local level.

Forest resources: The spatial distribution of forest resources depends on factors such as climate, topography, and human activities. Forests provide a range of ecosystem services, such as carbon sequestration, biodiversity conservation, and water regulation. Understanding the spatial distribution of forest resources can help identify areas of high conservation value and prioritize forest management activities. For example, the Forest Landscape Restoration (FLR) approach aims to restore degraded forest landscapes and enhance their capacity to provide multiple ecosystem services.

Mineral resources: The spatial distribution of mineral resources depends on geological factors and exploration activities. Minerals are essential for economic development, but their extraction can have negative environmental and social impacts. Understanding the spatial distribution of mineral resources can help identify areas of high mineral potential and inform land use planning and mineral exploration activities. For example, the Marine Spatial Planning (MSP) approach aims to manage the use of marine resources in a way that balances economic, social, and environmental objectives.

Regional Variations in Natural Resources Management Practices:

Natural resources management practices vary across regions depending on several factors, including cultural norms, economic conditions, political systems, and environmental

conditions. In this section, we will discuss some examples of regional variations in natural resource management practices.

Africa: In many African countries, natural resource management is closely linked to rural livelihoods and subsistence agriculture. Traditional community-based approaches to natural resources management, such as community forestry and customary land tenure systems, are prevalent in many parts of Africa. However, the rapid growth of population and urbanization is putting pressure on natural resources, leading to increased conflicts between different stakeholders. In recent years, there has been a shift towards more inclusive and participatory approaches to natural resources management, involving different stakeholders in decision-making processes.



Fig: 2.1 Africa, Source Google Image

Asia: In many Asian countries, natural resource management is closely linked to economic development, particularly in the extractive industries. Large-scale mining, logging, and hydropower projects are prevalent in many parts of Asia, leading to significant environmental

and social impacts. However, there is also a growing recognition of the importance of sustainable natural resources management, particularly in the context of climate change. There has been a shift towards more integrated approaches to natural resources management, such as landscapelevel planning and management, to balance economic development with environmental and social objectives.

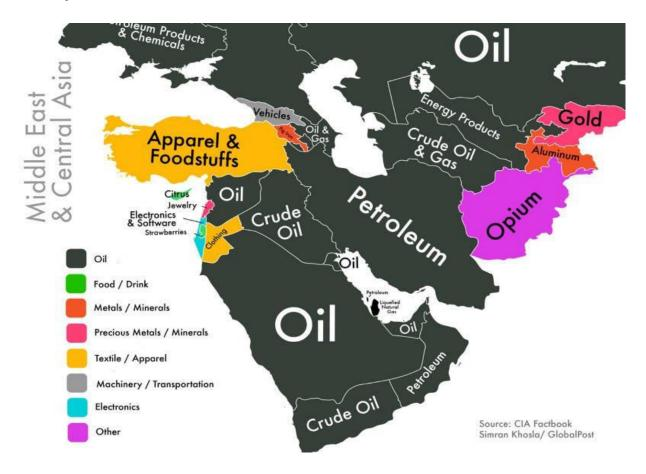


Fig: 2.2 Natural resource in the Middle East & Central Asia, Source Google Image

Latin America: In many Latin American countries, natural resource management is closely linked to indigenous peoples' rights and environmental conservation. Traditional indigenous knowledge and practices are often incorporated into natural resources management, particularly in the context of community-based conservation and protected areas. However, there are also significant challenges related to land tenure, conflicts between different stakeholders, and environmental degradation due to the rapid expansion of agriculture and mining activities.

The Role of Geography in Understanding the Complex Interactions Between Natural Resources and Society:

Geography plays a critical role in understanding the complex interactions between natural resources and society. This is because natural resources are distributed unevenly across the globe, and their availability, accessibility, and utilization are influenced by physical, social, economic, and political factors that vary across space and time. In this section, we will discuss the role of geography in understanding the complex interactions between natural resources and society.

Spatial analysis: Geography provides a set of tools and techniques for analyzing spatial patterns, relationships, and processes related to natural resources and society. Spatial analysis allows us to examine how natural resources are distributed, how they are used and managed, and how they interact with social and economic systems. For example, geographic information systems (GIS) can be used to map the distribution of natural resources, model the impacts of human activities on the environment, and identify areas that are vulnerable to natural hazards or climate change.

Contextualization: Geography provides a context for understanding the complex interactions between natural resources and society. This involves examining the physical, social, economic, and political factors that influence the availability, accessibility, and utilization of natural resources in different regions and communities. For example, geography can help us understand how cultural norms, land tenure systems, and governance structures influence natural resource management practices in different parts of the world.

Multidisciplinarity: Geography is a multidisciplinary field that brings together different perspectives, theories, and methods for understanding natural resources and society. This includes insights from ecology, economics, sociology, anthropology, and political science, among others. Multidisciplinary approaches are essential for understanding the complex interactions between natural resources and society, as they allow us to examine the social, economic, and political drivers of environmental change and identify potential solutions that address multiple objectives.

Importance of Sustainable Management of Natural Resources:

The sustainable management of natural resources is of critical importance to ensure the well-being of both present and future generations. Natural resources such as water, forests, minerals, and biodiversity provide essential goods and services that support human life and economic activities. However, the overuse, degradation, and depletion of these resources have negative impacts on ecosystems, economies, and societies. In this section, we will discuss the importance of sustainable management of natural resources.

Environmental sustainability: Sustainable management of natural resources is essential to maintain the ecological balance and the functioning of ecosystems. It ensures that the natural resources are used in a way that does not exceed their regenerative capacity, minimizes pollution and waste, and preserves biodiversity and ecosystem services. This is important for mitigating the impacts of climate change, protecting habitats, and preserving the natural heritage for future generations.

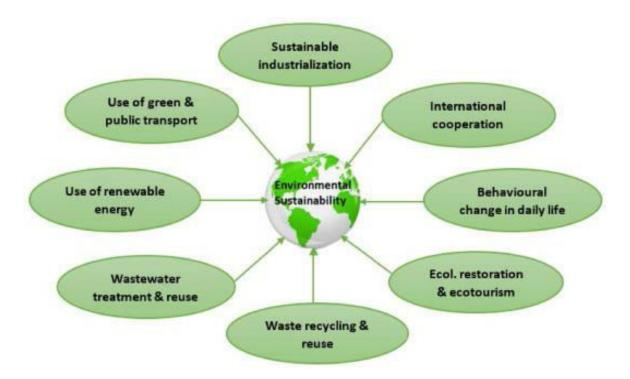


Fig: 2.3 Environmental sustainability, Source Google Image

Economic sustainability: Sustainable management of natural resources is essential for economic development and poverty reduction. Natural resources provide inputs for many economic

activities, including agriculture, forestry, mining, and tourism. However, overexploitation, degradation, and depletion of natural resources can undermine economic growth and human well-being. Sustainable management of natural resources can enhance economic productivity, create employment opportunities, and promote sustainable livelihoods.

Social sustainability: Sustainable management of natural resources is essential for social equity and justice. Natural resources are often a source of conflict and competition between different users, such as communities, governments, and corporations. Sustainable management of natural resources can ensure that the benefits and costs of resource use are distributed fairly and equitably and that the rights of marginalized and vulnerable groups are protected.

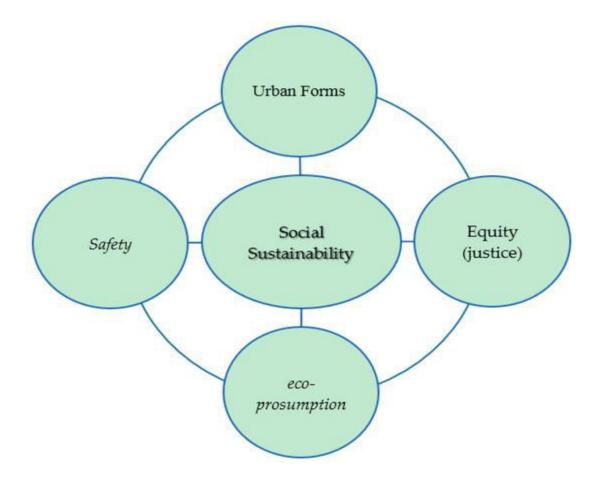


Fig: 2.4 Social sustainability, Source Google Image

Principles of Natural Resources Management:

Natural resources management (NRM) involves the use, protection, and conservation of natural resources for the benefit of present and future generations. To achieve sustainable management of natural resources, several principles have been developed based on the scientific understanding of the complex interactions between natural systems and human activities. In this section, we will discuss the key principles of natural resource management.

Adaptive management: Adaptive management is a process that involves monitoring, evaluation, and adjustment of natural resources management strategies and interventions based on new information and feedback. It recognizes that natural systems are complex, dynamic, and uncertain and that management interventions must be flexible and responsive to changing conditions and feedback. Adaptive management promotes learning, innovation, and continuous improvement in natural resources management.

Ecosystem-based approach: Ecosystem-based approach (EBA) is an approach that recognizes the fundamental role of ecosystems in supporting human well-being and livelihoods. It aims to maintain or restore the functioning and resilience of ecosystems by addressing the underlying drivers of ecosystem change and by taking into account the interconnections and feedback between different ecosystem components. EBA promotes the integration of ecological, social, and economic considerations in natural resource management.

Participation and stakeholder engagement: Participation and stakeholder engagement are key principles of natural resources management that recognize the importance of involving and empowering local communities, indigenous peoples, and other stakeholders in decision-making and management processes. It promotes transparency, accountability, and social equity in natural resources management and enhances the legitimacy and effectiveness of management interventions.

Precautionary principle: The precautionary principle is a principle that guides natural resources management by promoting caution and preventive action in the face of scientific uncertainty and potential risks to the environment or human health. It recognizes that the absence of scientific certainty should not be used as an excuse for inaction and that management interventions should err on the side of caution to prevent irreversible harm.

Models of Natural Resources Management:

There are various models of natural resources management (NRM) that have been developed over the years to guide the planning and implementation of sustainable management practices. In this section, we will discuss some of the commonly used models of natural resources management.

Integrated Natural Resources Management (INRM) Model: The INRM model is a participatory approach that aims to integrate different natural resources sectors, such as forestry, agriculture, water management, and biodiversity conservation, to achieve sustainable development goals. This model emphasizes collaboration and communication between different stakeholders to promote holistic and sustainable natural resources management.

Adaptive Co-management (ACM) Model: The ACM model is a collaborative approach to NRM that involves the sharing of power and responsibility between different stakeholders, including local communities, government agencies, and non-governmental organizations. The ACM model emphasizes adaptive management practices that allow for flexibility and learning, as well as the development of social capital and trust between stakeholders.

Ecosystem-based Management (EBM) Model: The EBM model is a holistic approach to NRM that emphasizes the integration of ecological, social, and economic considerations to achieve sustainable management of ecosystems. This model recognizes the interdependence between human societies and the natural environment and seeks to balance ecological integrity with human needs and aspirations.

Payments for Ecosystem Services (PES) Model: The PES model is a market-based approach to NRM that involves the provision of financial incentives to landowners or communities for the provision of ecosystem services, such as carbon sequestration, water regulation, and biodiversity conservation. This model seeks to create economic incentives for sustainable natural resource management practices and promote the recognition of the value of ecosystem services.

Community-based Natural Resources Management (CBNRM) Model: The CBNRM model is a bottom-up approach to NRM that involves the active participation of local communities in the management and conservation of natural resources. This model emphasizes community

empowerment, ownership, and participation in decision-making processes, and recognizes the importance of local knowledge and practices in natural resource management.

These models of natural resource management have been developed to address different challenges and contexts of sustainable development. They emphasize the need for collaborative and participatory approaches to natural resource management and recognize the interdependence between human societies and the natural environment.

Geographic Variations in the Application of Different Models of Natural Resources Management:

Geographic variations exist in the application of different models of natural resources management due to differences in the availability and types of natural resources, institutional frameworks, cultural values, and socio-economic conditions across regions. Here, we discuss some examples of geographic variations in the application of different models of natural resources management:

Community-Based Natural Resources Management (CBNRM): CBNRM is an approach that involves local communities in the management and conservation of natural resources. It has been widely applied in Africa, where it is effective in promoting the sustainable use of natural resources, improving livelihoods, and reducing poverty. However, the success of CBNRM depends on the capacity and willingness of local communities to participate in decision-making processes and implement management plans. In some regions, such as Latin America, CBNRM has not been widely adopted due to the lack of supportive legal frameworks and weak institutional structures.

Integrated Water Resources Management (IWRM): IWRM is an approach that aims to balance competing demands for water resources by integrating social, economic, and environmental considerations in decision-making processes. It has been applied in various regions, including Europe, Asia, Africa, and Latin America. In Europe, IWRM has been promoted as a means of achieving the objectives of the European Water Framework Directive, which aims to protect and restore the quality of surface waters and groundwater. In Africa, IWRM has been adopted as a means of addressing the challenges of water scarcity and

improving water security. However, the implementation of IWRM has been hindered by a lack of political will, inadequate institutional frameworks, and weak stakeholder engagement.

Payments for Ecosystem Services (PES): PES is an approach that involves the payment of monetary incentives to landowners and communities for the provision of ecosystem services. It has been applied in various regions, including Latin America, Asia, and Africa. In Latin America, PES has been used to promote the conservation of forests, which provide critical ecosystem services such as carbon sequestration and water regulation. In Asia, PES has been used to address the challenges of soil erosion and improve soil fertility. However, the implementation of PES has been hindered by a lack of financial resources, weak governance structures, and conflicts between different stakeholders

Case Studies of Successful and Unsuccessful Applications of Different Models in Different Regions:

Approaches to Natural Resources Management:

There are several case studies of successful and unsuccessful applications of different models of natural resources management in various regions. Here are a few examples:

Successful Case Study: Joint Forest Management in India: The Joint Forest Management (JFM) approach in India is considered a successful case study of natural resources management. Under this approach, local communities are given the right to manage and use forest resources, which has led to an improvement in forest health, increased biodiversity, and reduced conflicts between local communities and the government. The success of JFM has been attributed to the active participation of local communities, the creation of legal frameworks for community forest management, and the provision of financial incentives.

Unsuccessful Case Study: Water User Associations in Nepal: The Water User Association (WUA) approach in Nepal is an example of an unsuccessful application of natural resources management. The WUA approach was intended to promote community participation in the management of water resources, but the approach has been criticized for being elitist and excluding marginalized groups. The approach also did not address the power dynamics between different stakeholders, leading to conflicts and ineffective management of water resources.

Successful Case Study: Marine Protected Areas in Mexico: The establishment of Marine Protected Areas (MPAs) in Mexico is another example of a successful approach to natural resources management. MPAs were created to protect marine biodiversity and promote sustainable fishing practices. The establishment of MPAs has resulted in increased fish populations, improved ecosystem health, and increased economic benefits for local communities.

Unsuccessful Case Study: Payment for Ecosystem Services in Costa Rica: The Payment for Ecosystem Services (PES) approach in Costa Rica is an example of an unsuccessful application of natural resources management. The PES approach was intended to provide financial incentives for conservation efforts, but the approach has been criticized for prioritizing conservation over social equity. The approach has also led to the exclusion of marginalized groups and the commodification of nature. These case studies highlight the importance of context-specific approaches to natural resources management and the need for continuous evaluation and adaptation of management models.

Benefits and Drawbacks of Natural Resources Management:

Natural resources management has both benefits and drawbacks, and these can vary depending on the specific approach, model, and context. Some of the potential benefits of natural resources management include:

- Sustainable use of resources: By sustainably managing natural resources, it is possible to ensure that they are used in a way that does not deplete them or cause long-term damage to the environment.
- Economic benefits: Proper management of natural resources can provide economic benefits through the creation of jobs, revenue from resource extraction, and increased trade.
- Environmental benefits: Proper management of natural resources can also have environmental benefits, such as the conservation of biodiversity and the protection of ecosystems.
- Social benefits: The management of natural resources can also have social benefits, such as improved access to clean water and food security.

Regional Differences in the Challenges Faced in Natural Resources Management:

Natural resources management is a complex process that involves the effective and sustainable use of natural resources. It is influenced by various factors such as social, economic, cultural, and environmental conditions. Therefore, challenges in natural resources management can vary from region to region. In this response, I will describe the regional differences in the challenges faced in natural resources management with references.

Sub-Saharan Africa: Sub-Saharan Africa faces several challenges in natural resources management such as poverty, political instability, and limited technological resources. These factors have led to the degradation of natural resources such as forests, water resources, and wildlife habitats. Climate change is another significant challenge affecting natural resources management in the region. It has led to declining agricultural productivity, water scarcity, and increased risk of natural disasters.



Fig: 2.5 Poverty in Sub-Saharan Africa, Source Google Image

South Asia: In South Asia, natural resources management faces challenges such as population growth, poverty, and food security. The region is highly populated, and the increasing demand for food, water, and energy has led to overexploitation of natural resources. Climate change is also a significant challenge in South Asia, with extreme weather events such as floods, droughts, and cyclones becoming more frequent.

Country	Survey year(s)	Populat ion	Number of poor (millions)	Poverty rate (%)	Poverty gap (%)	Poverty gap/rate (%)
India	2011.5	1311.19	175.7	13.42	2.4	17.7
Bangladesh	2010 and 2016	160.53	24.4	15.16	2.8	18.1
Pakistan	2013.5 and 2015.5	190.38	9.9	5.23	0.7	13.2
Nepal	2010.17	28.57	2.0	7.03	1.4	19.8
Sri Lanka	2012.5 and 2016	25.00	0.2	0.77	0.1	11.7
Bhutan	2012 and 2017	0.81	0.0	1.66	0.3	16.3
Maldives	2009.5	0.37	0.0	4.08	0.8	20.3
Afghanistan	NA	35.53	NA	NA	NA	NA

 Table-2.1: Measures in Poverty and Shared Prosperity Report 2018.

Latin America and the Caribbean: The region faces challenges such as deforestation, land degradation, and water scarcity. The exploitation of natural resources for economic development has led to the destruction of forests, loss of biodiversity, and soil erosion. Climate change is another significant challenge in the region, with rising temperatures affecting agriculture, water resources, and human health.

North America: In North America, natural resources management faces challenges such as climate change, habitat loss, and water scarcity. The exploitation of natural resources such as oil

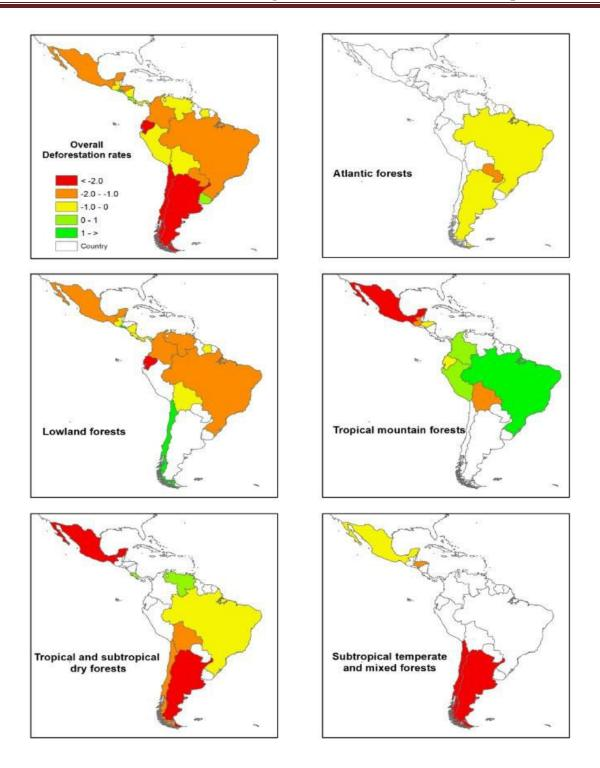


Fig: 2.6 Deforestation dynamics and drivers in different forest types in Latin America: Three decades of studies (1980–2010)

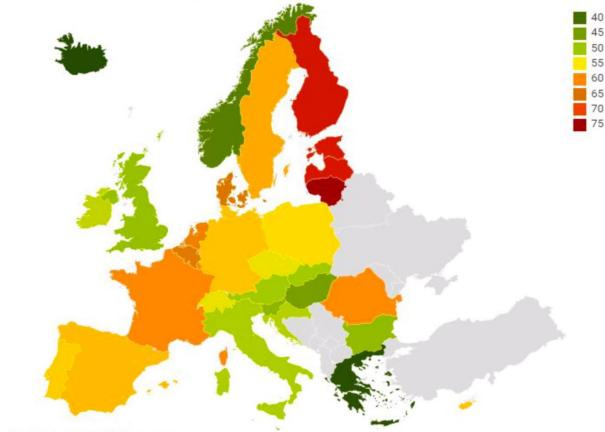
Author links open overlay panelDolors Armenteras^a, Josep María Espelta^b, Nelly Rodríguez^a, Javier Retana

and gas has led to environmental degradation, affecting the health of ecosystems and human populations. Climate change is a significant challenge in the region, with rising temperatures affecting agriculture, water resources, and human health.

Europe: In Europe, natural resources management faces challenges such as climate change, land degradation, and water pollution. The region has experienced a decline in biodiversity due to the exploitation of natural resources for economic development. Climate change is also a significant challenge in the region, with rising temperatures affecting agriculture, water resources, and human health.

Climate Change Effects on European Countries

Based on the scale from 0 to 100. The higher the score, the more the country has been affected.



Source: GreenMatch - Created with Datawrapper

Fig: 2.7 Climate Change Effect on European Countries map, Source Google Image

In conclusion, natural resources management faces regional differences in challenges due to various factors such as population growth, poverty, political instability, and climate change. Addressing these challenges requires the implementation of effective policies and strategies that are tailored to the specific needs of each region.

Strategies for addressing geographic challenges in natural resources management:

Natural resources management is a complex task that involves various challenges, including geographic challenges. Addressing these challenges requires strategic planning and implementation of appropriate strategies. In this section, we will discuss some strategies for addressing geographic challenges in natural resources management, with references to relevant literature.

Collaborative approaches: Collaborative approaches involve working together with stakeholders, including local communities, governments, and private organizations, to develop and implement natural resources management plans. Such an approach is crucial in addressing geographic challenges as it enables local people to participate actively in the management process, making it easier to identify and address geographic issues. Collaborative approaches have been successful in various natural resources management initiatives, such as forest management and marine protected areas.

Adaptive management: Adaptive management involves a continuous process of learning, monitoring, and adjusting management plans based on feedback and new information. This approach is particularly useful in addressing geographic challenges, such as climate change, which can lead to unpredictable changes in natural resources. Adaptive management has been used in various natural resources management initiatives, such as fisheries and water resources management).

Geographic information systems (GIS): GIS is a powerful tool that enables the analysis, visualization, and interpretation of spatial data. It has been widely used in natural resources management to address geographic challenges, such as mapping and monitoring natural resources, identifying and assessing threats, and predicting future changes. GIS has been applied in various natural resources management initiatives, such as forest management and water resources management.

Payment for ecosystem services (PES): PES is a market-based mechanism that involves paying individuals or communities for the provision of ecosystem services, such as carbon sequestration and water regulation. This approach can help to address geographic challenges by providing incentives for natural resource conservation and management. PES has been used in various natural resources management initiatives, such as forest conservation and watershed management.

Capacity building: Capacity building involves developing the skills and knowledge of local people to manage natural resources effectively. This approach can help to address geographic challenges by empowering local people to identify and address issues specific to their area. Capacity building has been used in various natural resources management initiatives, such as community-based forest management and wildlife conservation.

Benefits of natural resources management:

Natural resources management (NRM) has numerous benefits for both the environment and society. Some of the key benefits are as follows:

Conservation of natural resources: NRM is aimed at the sustainable use and conservation of natural resources, which helps to protect biodiversity and maintain ecological balance. Proper management practices can prevent over-exploitation and depletion of natural resources, thus ensuring their availability for future generations.

Improved productivity: Effective NRM practices can lead to improved productivity in agriculture, forestry, and other natural resource-based industries. This can result in increased income for rural communities and contribute to poverty reduction.

Climate change mitigation: NRM practices can help to mitigate climate change by reducing greenhouse gas emissions, increasing carbon sequestration, and improving adaptive capacity to climate change impacts.

Enhanced ecosystem services: Proper management of natural resources can lead to enhanced ecosystem services, such as improved water quality, soil health, and pollination. This, in turn, can support sustainable livelihoods and economic development.

Social benefits: NRM can also provide social benefits, such as improved health and well-being, community cohesion, and empowerment of marginalized groups.

2.4 SUMMARY

The Unit "Concept, Models and Approaches to Natural Resources Management" provides an overview of the various concepts, models, and approaches used in natural resource management (NRM). The chapter begins with a discussion of the concept of NRM, which refers to the sustainable use and conservation of natural resources to meet the needs of present and future generations. The chapter then goes on to describe different NRM models, including the systems approach, the sustainable development approach, and the resilience approach.

The Unit also highlights several NRM approaches, including community-based natural resource management (CBNRM), integrated natural resource management (INRM), ecosystembased management (EBM), market-based approaches, and adaptive management. CBNRM involves the participation of local communities in decision-making and resource management, while INRM recognizes the interconnectedness of natural resources and their management. EBM seeks to manage natural resources at the ecosystem level, while market-based approaches use market mechanisms to promote sustainable resource use. Adaptive management emphasizes learning and flexibility in NRM decision-making.

The unit concludes by emphasizing the need for a holistic approach to NRM that recognizes the complex interactions between natural resources, human communities, and the broader environment. The chapter provides a comprehensive list of references that readers can use to explore the topic of NRM further.

2.5 GLOSSARY

- Adaptive management: An NRM approach that emphasizes learning and flexibility in decision-making, and seeks to monitor and evaluate the impacts of management actions.
- Certification schemes: Market-based approaches that involve third-party certification of sustainable resource use, such as the Forest Stewardship Council (FSC) and the Marine Stewardship Council (MSC).

- **Community-based natural resource management (CBNRM):** An NRM approach that involves the participation of local communities in decision-making and resource management.
- Ecosystem-based management (EBM): An NRM approach that seeks to manage natural resources at the ecosystem level.
- Integrated natural resource management (INRM): An NRM approach that recognizes the interconnectedness of natural resources and their management.
- Market-based approaches: NRM approaches that use market mechanisms to promote sustainable resource use.
- **Natural resource management (NRM):** The process of managing natural resources sustainably to meet the needs of present and future generations.
- **Resilience approach:** An NRM model that seeks to promote the ability of natural systems to withstand and recover from disturbances.
- Sustainable development approach: An NRM model that seeks to meet the needs of the present generation without compromising the ability of future generations to meet their own needs.
- **Systems approach:** An NRM model that considers the natural resource system as a whole, including the various components and their interrelationships.

2.8 ANSWER TO CHECK YOUR PROGRESS

1. What is natural resource management?

a) The process of exploiting natural resources without considering their sustainability

b) The process of managing natural resources sustainably to meet the needs of present and future generations

c) The process of conserving natural resources without considering their economic value

d) The process of managing natural resources without considering the needs of future generations

Answer: b)

2. Which NRM model considers the natural resource system as a whole?

- a) Sustainable development approach
- b) Resilience approach

- c) Systems approach
- d) Ecosystem-based management approach

Answer: c)

3. Which NRM approach involves the participation of local communities in decision-

making and resource management?

- a) Integrated natural resource management
- b) Ecosystem-based management
- c) Community-based natural resource management
- d) Sustainable development approach

Answer: c)

4. Which NRM approach seeks to manage natural resources at the ecosystem level?

- a) Community-based natural resource management
- b) Ecosystem-based management
- c) Market-based approaches
- d) Adaptive management

Answer: b)

5. What do market-based approaches use to promote sustainable resource use?

- a) Command-and-control mechanisms
- b) Third-party certification schemes
- c) Regulations and legislation
- d) Government subsidies

Answer: b)

6. Which NRM approach emphasizes learning and flexibility in decision-making?

- a) Sustainable development approach
- b) Resilience approach
- c) Adaptive management
- d) Market-based approaches

Answer: c)

7. What is the primary goal of certification schemes?

- a) To promote unsustainable resource use
- b) To monitor and regulate resource use

- c) To promote sustainable resource use
- d) To reduce the economic value of natural resources

Answer: c)

8. What is the main advantage of the resilience approach?

- a) It promotes sustainable resource use
- b) It is easy to implement
- c) It promotes the ability of natural systems to withstand and recover from disturbances
- d) It does not consider the needs of future generations

Answer: c)

9. What does the sustainable development approach seek to do?

a) Exploit natural resources for economic gain

b) Promote the ability of natural systems to withstand disturbances

c) Meet the needs of the present generation without compromising the ability of future generations to meet their own needs

d) Promote the use of market mechanisms to manage natural resources

Answer: c)

10. What does the systems approach consider when managing natural resources?

a) Only the economic value of natural resources

b) Only the environmental impacts of natural resource use

c) The natural resource system as a whole, including the various components and their interrelationships

d) The needs of the present generation without considering the needs of future generations

Answer: c)

2.7 REFERENCES

Berkes, F., et al. (1998). Community-based natural resource management: Perspectives from the social sciences. IDRC.

Debajit, T., et al. (2020). GIS and remote sensing applications in natural resource management: A review. Journal of Geovisualization and Spatial Analysis, 4(1), 1-16.

Burgess, N. D., et al. (2005). The use of spatial analysis in the planning and management of nature reserves. Landscape and Urban Planning, 71(2-4), 257-276.

FAO. (2000). Integrated natural resources management. FAO Land and Water Bulletin, 8.

Douvere, F., & Ehler, C. (2011). The importance of marine spatial planning in advancing ecosystem-based sea use management. Marine Policy, 35(2), 175-178.

Guariguata, M. R., et al. (2017). Forest landscape restoration: Progress in the last decade and remaining challenges. In Annual Review of Environment and Resources (Vol. 42, pp. 439-468).

Sullivan, C., & Meigh, J. (2005). The Water Poverty Index: Development and application at the community scale. Natural Resources Forum, 29(1), 1-11.

McElwee, P. D. (2012). Resource governance dynamics: The challenge of 'new' extractive economies in Asia. Journal of Peasant Studies, 39(3-4), 649-675.

Nelson, F., et al. (2007). Community-based natural resource management: From practice to theory and back again. Society and Natural Resources, 20(6), 527-540.

Redford, K. H., et al. (2013). Indigenous peoples and conservation. Conservation Biology, 27(6), 1487-1490.

Anselin, L. (2010). Thirty years of spatial econometrics. Papers in Regional Science, 89(1), 3-25.

Bryant, R. L. (2017). Political ecology: An expanding and inclusive research agenda. Geoforum, 88, 255-257.

Lele, S., & Norgaard, R. B. (2005). Practicing interdisciplinarity. BioScience, 55(11), 967-975.

Folke, C., Polasky, S., Rockström, J., Carpenter, S. R., Crépin, A. S., Daily, G., ... & Steffen,W. (2016). Our future in the Anthropocene biosphere. Ambio, 45(3), 225-230.

Leach, M., Scoones, I., & Stirling, A. (2018). Dynamic sustainabilities: technology, environment, social justice. Routledge.

World Bank. (2015). Natural resources management. Retrieved from https://www.worldbank.org/en/topic/environment/brief/natural-resources-management

Lee, K. N. (1999). Appraising adaptive management. Conservation Ecology, 3(2), 3.

UNEP. (1998). The precautionary principle. United Nations Environment Programme. Retrieved from https://www.unep.org/resources/report/precautionary-principle

Armitage, D., Marschke, M., & Plummer, R. (2008). Adaptive co-management and the paradox of learning. Global Environmental Change, 18(1), 86-98.

Christie, P., et al. (2009). Ecosystems, Governance and Globalization: The Case of Marine Fisheries. Marine Policy, 33(4), 654-660.

Fabricius, C., et al. (2004). Community-based natural resource management: confronting the challenges of the decentralization of natural resource management in southern Africa. Ecology and Society, 9(2), 27.

Van Noordwijk, M., et al. (2007). Integrated natural resource management: From promise to practice. Agriculture, Ecosystems & Environment, 121(3), 317-332.

Wunder, S. (2005). Payments for Environmental Services: Some Nuts and Bolts. CIFOR Occasional Paper No. 42. Center for International Forestry Research.

Blomley, T., Ibarra, J. T., & Vira, B. (2010). The role of property rights in natural resource management: Understanding the context of Latin American community-based strategies. Journal of Environment and Development, 19(1), 27-50.

Campbell, B. (2003). The local/global nexus: Rural development in the era of globalization. Journal of Rural Studies, 19(2), 137-153.

Child, B., Dzingirai, V., & Muvengwi, J. (2015). Conservation, communities, and livelihoods: A review of community-based natural resources management in southern Africa. Environmental Management, 56(6), 1386

Fabricius, C., Collins, S., Folke, C., & Steffensen, J. F. (2014). Moving beyond the millennium ecosystem assessment: An alternative evaluation framework for ecosystem services. Current Opinion in Environmental Sustainability, 7, 1-7.

Mowo, J. G., Massawe, F. J., Sawe, E. N., & Ayiemba, E. H. (2016). Integrating scientific and local knowledge in natural resources management in East Africa: From concepts to practices. Journal of Environmental Management, 183, 358-367.

Pagiola, S., Honey-Rosés, J., & Freire-González, J. (2014). How effective are payments for environmental services? A review of the evidence. World Development, 64, 684-699.

Agrawal, A. (2001). Common property institutions and sustainable governance of resources. World Development, 29(10), 1649-1672.

Dhungel, R. (2013). Participatory irrigation management in Nepal: Critical evaluation of Water User Associations. International Journal of Water Resources Development, 29(2), 269-282.

Aburto-Oropeza, O., et al. (2011). Mangroves in the Gulf of California increase fishery yields. Proceedings of the National Academy of Sciences, 108(43), 17237-17238.

Muradian, R., et al. (2012). Payments for ecosystem services and the fatal attraction of winwin solutions. Conservation Letters, 5(4), 245-251.

Murphree, M. W. (2013). Community-based natural resource management in Africa: Issues and challenges. Conservation and Society, 11(3), 243-256.

Stavins, R. N. (2010). The US sulfur dioxide cap-and-trade program: Success or failure?. Journal of Environmental Economics and Management, 60(3), 173-192.

Zimmerer, K. S. (2007). Geographies of conservation, sustainability, and justice: Indigenous agroecology in Andean Bolivia. Environment and Planning A, 39(3), 581-600.

Ahmed, N., & Mirza, M. (2019). Benefits and drawbacks of natural resources management: A case study of Pakistan. Journal of Sustainable Development, 12(3), 1-13. Bhattarai, B., & Krishna, A. (2018). Benefits and challenges of natural resources management: Evidence from community forestry in Nepal. Sustainability, 10(10), 3653.

Koning, R., & Savenije, H. H. G. (2019). Natural resources management: Balancing benefits and drawbacks. Science of the Total Environment, 651, 2389-2398.

Sarkar, S. (2017). Natural resource management: Prospects and challenges. Journal of Natural Resources and Development, 7, 36-47.

Chomba, S., Chulu, R., & Mulenga, B. P. (2019). Community-based natural resources management in Zambia: Challenges and opportunities for sustainable development. Journal of Sustainable Development, 12(3), 34-48.

Jones, B. (2014). Community-based natural resource management and poverty reduction in Namibia: A policy analysis. Journal of Sustainable Development in Africa, 16(6), 89-102.

Kosoy, N., Martinez-Tuna, M., Muradian, R., & Martinez-Alier, J. (2007). Payments for environmental services in watersheds: Insights from a comparative study of three cases in Central America. Ecological Economics, 61(2-3), 446-455.

Larson, A. M., Petkova, E., & Paavola, J. (2013). Decentralization revisited: Forest certification and community-based forest management in Indonesia. Environment and Planning A, 45(9), 2095-2110.

Muradian, R., Corbera, E., Pascual, U., Kosoy, N., & May, P. H. (2013). Reconciling theory and practice: An alternative conceptual framework for understanding payments for environmental services. Ecological Economics, 69(6), 1216-1227.

Prayogo, C., Wollenberg, E., & Moeliono, M. (2018). Forest certification in Indonesia: Between global pressures and local realities. Forest Policy and Economics, 97, 142-151.

ADB. (2017). Climate Change in South Asia: A Comprehensive Guide to Impacts and Adaptation. Asian Development Bank.

EEA. (2019). The European environment—state and outlook 2020: knowledge for transition to a sustainable Europe. European Environment Agency.

IPCC. (2014). Climate Change 2014: Impacts, Adaptation, and Vulnerability. Cambridge University Press.

USGCRP. (2018). Fourth National Climate Assessment: Volume II: Impacts, Risks, and Adaptation in the United States. U.S. Global Change Research Program.

Bettinger, P., Merry, K., & Oliver, C. (2017). Forest Management and Planning (2nd ed.). Academic Press.

Borrini-Feyerabend, G., Farvar, M. T., & Nguinguiri, J. C. (2000). Collaborative Management of Protected Areas: Tailoring the Approach to the Context. IUCN.

Chen, X., Liu, J., & Peng, H. (2014). Payment for Ecosystem Services in Watershed Management: A Review of Theory and Practice. Journal of Environmental Management, 146, 552-567.

Choi, J. H., Lee, J. W., & Kim, J. H. (2019). Spatial Analysis of Hydrological and Agricultural Characteristics of Watersheds for Sustainable Water Resources

Kumar, R., Singh, R., Sharma, S., & Sharma, A. (2020). Natural resource management: A review. Journal of Environmental Management, 269, 110759.

Millennium Ecosystem Assessment (MEA). (2005). Ecosystems and Human Well-being: Biodiversity Synthesis. https://www.millenniumassessment.org/documents/document.354.aspx.pdf

Gunderson, L. H., & Holling, C. S. (2002). Panarchy: Understanding transformations in human and natural systems. Island Press.

Carney, D. (1998). Sustainable rural livelihoods: What contribution can we make? DFID.

Brown, K., & Westaway, E. (2011). Agency, capacity, and resilience to environmental change: lessons from human development, well-being, and disasters. Annual Review of Environment and Resources, 36, 321-342.

Campbell, B. M., & Luckert, M. K. (2002). Unpacking policy reform: Actors, ideas and institutions in agricultural and natural resource policy change. Agricultural Systems, 73(1), 7-25.

Pahl-Wostl, C., Craps, M., Dewulf, A., Mostert, E., Tabara, D., & Taillieu, T. (2007). Social learning and water resources management. Ecology and Society, 12(2), 5.

2.8 TERMINAL QUESTIONS

- 1. What is the primary goal of natural resource management?
- 2. What is the difference between the systems approach and the resilience approach in natural resource management?
- 3. How does community-based natural resource management empower local communities?
- 4. Explain the concept of integrated natural resource management and its benefits.
- 5. What are the key principles of ecosystem-based management?
- 6. How do market-based approaches promote sustainable resource use?
- 7. What is adaptive management and why is it important in natural resource management?
- 8. Discuss the role of certification schemes in market-based approaches to natural resource management.
- 9. How does the sustainable development approach balance the needs of the present and future generations in natural resource management?
- 10. Explain the concept of adaptive co-management and its significance in natural resource management.

UNIT-3 PROBLEMS OF RESOURCES UTILIZATION; POPULATION PRESSURE, DEVELOPMENT, AND RESOURCE USE

3.1 OBJECTIVES

3.2 INTRODUCTION

3.3 PROBLEMS OF RESOURCES UTILIZATION; POPULATION PRESSURE, DEVELOPMENT, AND RESOURCE USE

3.4 SUMMARY

3.5 GLOSSARY

3.6 ANSWER TO CHECK YOUR PROGRESS

3.7 REFERENCES

3.8 TERMINAL QUESTIONS

3.1 OBJECTIVES

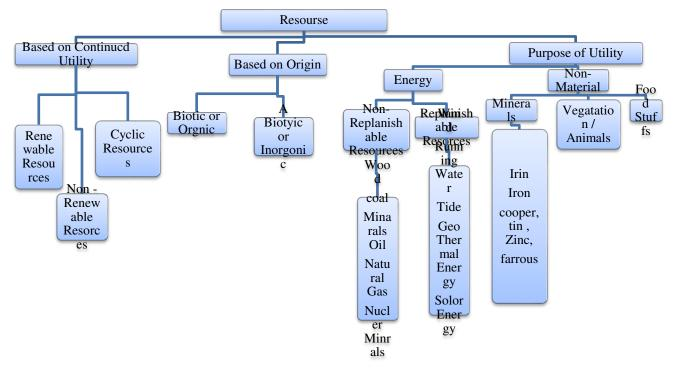
After having the detailed study of this unit you will be able to:

- To identify the problems of resources utilization.
- Know about the Strategies for Sustainable Resource Utilization.
- To describe different types & importance of natural resources.
- To identify the effects of population pressure on resource utilization.
- To give reasons for unequal utilization of resources and their availability.
- To suggest various methods of conserving resources.
- To assess the methods of managing resources in consonance with our policies and plan.

3.2 INTRODUCTION

Anything which has some utility for us is called a resource. Some resources have economic value, while some do not. A resource is any physical material consisting part of Earth that people need and value. Anything that exists in nature and has utility to mankind is a resource. Natural materials become resources when humans value them (fig.1). The uses and values of resource change from culture to culture and from time to time. There are two most important factors that can turn any substance into a resource- time and technology. With the help of technology, innovation humans can transform a natural or man- made substance into a resource. Three basic resources-land, water and air are essential to survival. Natural resources: anything and everything that is available naturally on earth is a natural resource.

Man-made resources: when humans use natural things to make something new that provides utility and value to our lives, it is called human made resources. For instance, when we use metals, wood, cement, sand, and solar energy to make building, machinery, vehicles, bridges, roads etc. they become man made resources. Likewise, technology is also a man made resources. These resources are mostly renewable. Humans have the skills, intelligence and knowledge, and use technology to transform a natural resource into usable and valuable things, they themselves become a resource.



Types of Resources

Fig. 1 flow chart of types of resources.

Utilization of resources: Resources become usable when they are processed. For example, cotton is converted into varn. On further processing, it is converted into fabric, then finally into garments. Thus, at various stages value addition is possible by applying skill and technology. Generally, the utilization of resources depends upon various factors, such as: Availability of resources, Skill of human beings, Availability of capital, water, Advancement of technology (tools, machines, etc.) and Availability of transport and communication facilities, etc. In the initial stages of economic development, availability of resources played a very important role. With the advancement of technology, availability of capital and skilled labour became a necessity for the utilization of resources. For example, USA is termed as a developed country because it is economically self-sufficient and technologically advanced. On the other hand, India is still in a developing stage. Though resources are essential for development, but their mere presence does not guarantee development. Other factors also play a crucial role. After the fisheries industry, particularly the marine sector, has witnessed a independence, massive transformation from a traditional and subsistence type enterprise to market driven **UNIT-3 PROBLEMS OF RESOURCES......** Page 60 of 297 multi core industry. Currently, India exports nearly 55 categories of marine products to South Asian, and European countries and U.S.A.

3.3 PROBLEMS OF RESOURCES UTILIZATION; POPULATION PRESSURE, DEVELOPMENT, AND RESOURCE USE

Population Pressure and its Implications

Due to the increase in the human population, natural resources are being used up at a more rapid rate than in the past. Although renewable natural resources can be replenished, when they are used too rapidly they cannot replenish fast enough to meet the human demand. Population growth and natural resources are intricately linked and play role in climate disruption and farmers' ability to adapt to climate change especially in developing countries with rapid demographic changes and economies mostly dependent on natural resources. Although literature exists on population issues, emphasis was given to positive roles of population growth providing only incomplete picture for stakeholders and policy makers. This constrained climate change adaptation and mitigation strategies, improving food security and attaining sustainable development goals. Rapid population growth continues to be a major underlying force of environmental degradation and a threat to sustainable use of natural resources. It reduces the quality and quantity of natural resources through overexploitation, intensive farming and land fragmentation. Regions with high population pressure face scarcity of arable land, which leads to shortened/removed fallow period, declining soil fertility and farm income due to farm subdivision.

The remedial measures may be taken as disseminating encouraging active participation of all for the conservation process. The remedial measures may be taken is follows:

1) In the rural areas, the family welfare programs should be initiated honestly and sincerely.

2) To meet the demand of fuel, fodder and timber for increasing population, implementation of horticulture or agro-forestry system is the need of the hour.

3) Infrastructural development is compulsory, so the forest department has to undertaken more plantation programs in the degraded areas of the region.

4) Environmental Awareness Programs at all levels should be sponsored by Governmental and Non-Governmental agencies engaged in environment development. They should create awareness about the importance of forest among the villagers.

5) Programs should be organized to create awareness about harmful effects of burning of fuel wood on health. Interactive workshop to promote the usages of bio-gas plants, LPG and pressure cookers are also equally important.

6) The new policy of the state preservation and restoration of ecological balance wherever needed, conserving natural heritage of Assam by preserving forests checking, erosion in catchment areas of rivers increasing forest cover in the forest deficient areas and meeting benefited livelihood need for the poor people including tribal.

Effects of Population Pressure on Resource Utilization

Population growth, combined with other direct factors such as poverty, corruption, and weak property rights, contributes to forest loss and severe environmental degradation. In recent years, integrated management of population pressure and natural resources are widely implemented by researchers. Intense population pressure on the environmental resources is the leading factor in modifying the land use pattern of an area. Forest resource is a vital element that supports life on the surface of the earth, but human pressure on land has raised several environmental problems and created a huge impact on forests. There is a strong link between demographic and socio-economic trends on one hand, and the depletion of resources and environmental degradation, on the other (Sinha, B.K and Choudhary, S. 2008). Growing demand for forest and agricultural products to feed increasing rural and urban populations will continue to put pressure on forests.

The World Health Organization, the World Economic Forum and other organizations have pointed to air pollution, climate change and water scarcity (fig.2) as some of the biggest threats to human well-being. These are environmental challenges that also intersect with threats

to biodiversity. By 2050, the world's population is projected to be 10 billion. We'll see accelerated impacts on natural resources that intensify this challenge and others, such as the already harsh impacts of climate change on both people and nature. The question of whether we can advance both conservation and human development is the driving force behind a new study by 13 institutions, including The Nature Conservancy and the University of Minnesota. Together with the University of Minnesota and 11 other institutions, The Nature Conservancy designed a study based on realistic assumption about how the world will change between now and 2050. Below is the projection we used, followed by a contrast of the two paths. (Fig. 3)

PROJECTED GROWTH IN POPULATION AND RESOURCE DEMANDS BY 2050

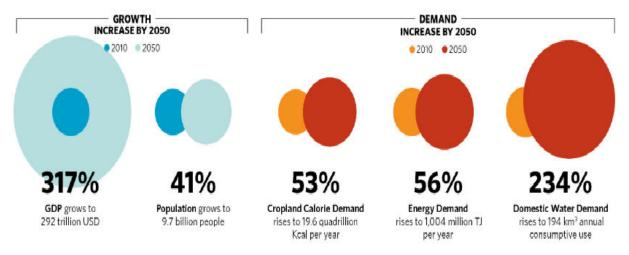


Fig. 3 Projected Growths in Population and Resource Demands by 2050.



Fig .2 Population Growths Affects Water Scarcity.

The facet of forest cover has been changing continuously in all parts of North East India. The changes have been increased in last few decades mainly due to human activities. As the population pressure is very high and consequently the scarcity of food has been increased day by day so the result is agricultural expansion. Simultaneously illegal cutting of trees mainly depletes the forest land. Deforestation not only affects the areas of occurrence, but also has a long affect in environmental perspective. Cutting or felling of trees, shifting cultivation in the hilly areas, cleaning of forest areas for settlement, clearing of forest land for establishment of small tea gardens and human encroachment for other reasons are the major causes of declining or negative changes of area under forest. Burning the forest for shifting cultivation or "slash and burn" also called jhoom cultivation, which is widely practiced in the hilly tribal dominated areas. Thus the practice of shifting cultivation is also responsible for progressive loss of forest cover. The main reasons for deforestation are felling of trees, along with illegal encroachment in the forest areas. Deforestation has also increased in a large scale in insurgency affected areas specially in the Bhutan Himalayan region. The landholding size and frequency of rotation in Jhoom cultivation has been shrinking, as a result, a forestation cannot be done adequately.

In the present century, environmental degradation due to deforestation along with increasing trend of population have emerged as a major global concern for human survival. The whole world is facing the problems of environmental degradation due to technological, scientific development on one hand, and over population, urbanization and industrialization on the other. Environmental pollution is the result of mass unplanned and unwise use of technology. Thus, the impact of rapidly growing population manifests in the environmental disasters are discussed in the following few heads. a) Impact on human health is the most striking direct implications of growing densities of population are its impact upon human health. It has led to large scale undernourishment and malnutrition, particularly in the backward regions of the study region. The root cause of human health hazard is the improper disposal of sewage and wastes which lead to the spread of disease causing micro- organisms (Kalita and Sarma, 2017).

Reduction of agricultural production is caused due to increase rate of soil erosion caused due to deforestation results in colossal loss of fertile topsoil and agricultural production. The natural vegetation has been cleared extensively for agricultural use; the land use has changed significantly. Moreover, large numbers of new settlements have came up over the time; and the demand for land for various non- agricultural uses has been increasing (Kalita and Sarma, 2017).

Soil Erosion and Flooding is another affect of deforestation. In addition to their previously mentioned roles, trees also function to retain water and topsoil, which provides the rich nutrients to sustain additional forest life. Without them, the soil erodes and washes away, causing farmers to move on and perpetuate the cycle. The barren land which is left behind in the wake of these unsustainable agricultural practices is then more susceptible to flooding, specifically in coastal areas (Kaushik and Kaushik, 2004).

Biodiversity loss is one of the prime threats to the living being due to growing population 4253 Journal of Positive School Psychology© 2021 JPPW. All rights reserved by directly or indirectly endangering the extinction of certain species and thus reducing the biological diversity of the planet. Deforestation is a major cause of bio-diversity loss and species extinction; some of life forms have totally vanished, while some others are categorized as endangered (Kalita and Sarma, 2017).

The concept of population pressure and deforestation is tried to explain that growing population pressure is a vital factor and can be regarded root cause for affecting the forest cover area in North – East India. Along with population pressure, urbanization is also increasing and putting additional pressure on forest to accommodate habitation and also collecting food, fuel, fodder, shelter, etc. This has adverse effect on the quality of forest, changing dense forest into open forest or scrub. Economic growth is important to meet the demand of increase population but not at the cost of natural resources, which is important to protect the environment and ecosystem. The existing mode of infrastructural development is posing major threat to the prospect of sustainable development. The Changing nature of forest area has directly being been effecting on environment, which is very detrimental to our future generation. So all-out effort is necessary at all levels to make people aware about the

preservation of forest. So, appropriate steps including rules and regulation to be implemented in true sense. Strategies for future forest protection to be taken and new policies for decreasing population to be work out to reduce population pressure on the study region. Agro-forestry should be implemented to meet the demand of the increasing population instead of clearing forest for cultivation. Hence, more attention need to be given to forest management and appropriate and useful steps to avoid further deforestation and conservation of biodiversity are needed to be taken expeditiously.

Relationship between Development and Resource Utilization

An Introduction to Resources and Development Resources are the greatest blessing of nature. These resources help in the existence of human life along with the development in all the spheres. If we talk about human life or other forms of life, these resources play a vital role. Here, we've provided a summary of resources and development. Go through it to find out why resource utilization and development planning is important. Resource development means the development of natural resources effectively and efficiently without harming the environment or human existence. The benefits of resource development are not only for the present but also for future generations. National Resources are those which come under the territory of any nation. Resources coming under 12nm from the coast of the country are called national resources. A nation can acquire private property as well for public welfare. International Resources are those which do not belong to anyone particular country such as open sea and space etc. These resources are managed by international institutions. In Terms of Status of Development -Potential, Mineral Reserves and Stock these can be classified into the following four categories: Potential Resources are those resources of any region which have great potential but have not been utilized. Such as oil reserves of the Middle East, dark soil of the Deccan plateau, etc. Developed Resources are those which have been surveyed for the determination of their presence but their development is based on technology or their feasibility levels. Stock is a form of those resources which are abundant in nature but human beings do not know how to utilize them. For example, Hydrogen can be a great source of energy but we don't know how to use it. Reserves are considered to be part of stocks. These resources can be used with presently available technology but have not been started yet. For example water in the dams is a reserve.

Development of Resources is the vital gift of nature which is most important for human survival on this earth. The world has developed so much because of the availability of a wide range of resources. Extreme usage of natural resources for centuries led to the major problems: continuously depletion of resources for the fulfillment of greedy human needs, division of the society into two parts. Haves and have not because of the accumulation of major resources in a few rich hands, the emergence of global crises such as pollution, global warming, ozone depletion, and climate change etc. If we continue to use and exploit the resources, then the future of the earth and human existence is in danger. Therefore, resource planning is necessary for equitable distribution and proper utilization as well as the development of the resources. It plays an important in a country like India. There are regions that have huge resources but lack other facilities. For example, there are huge water resources available in Arunachal Pradesh but it lacks infrastructural development. Rajasthan also has great potential for solar energy development but has not been yet utilized. Thus, resource planning is required at local, regional, state, and national levels. Steps in resource planning: identification and documentation of the various resources of the country through survey, mapping, measurement, etc. Creation of planning structure to implement the resource development plans with the help of skills, technology, and set up institutions. Complement the resource plans with national plans. Conservation of Resources extreme usage of resources will lead to various problems for the environment and human existence. Therefore, the conservation of resources is necessary to conserve them for future generations. The lithosphere is an important part of the biosphere where life actually exists. The land is utilized for various purposes like forests, agriculture, non-agriculture purposes, houses, etc. Following land conservation and planning steps can be taken to protect the land resource: Keeping a check on the various human activities such as deforestation, overgrazing, mining, etc. Waste disposal is done by the industries in water which leads to land degradation also needs to be check, managing and using the waste Lands, usage of barren land for non-agricultural purposes. Soil Conservation It takes a number of years for the formation of the soil which helps in plant growth and is the home of various living organisms. Excessive use of soil leads to soil erosion and degradation. The following methods can be adopted for the conservation of the soil. Ploughing should be done in the right way as per the form of the soil Contour ploughing can be done to decelerate the flow of water down the slopes. Terrace farming

can be adopted in hilly areas Strip cropping can be done by forming strips of grass in large areas. We have read the summary of resources and development. Now, let us find out an interesting fact about it. The first-ever environmental summit at the international level was done in the year 1992 in Rio de Janeiro in Brazil where more than 100 states participated to discuss and finding solutions to environmental problems. This summit is called Earth Summit 1992 as well.

Challenges and opportunities in balancing development and resource use

The exploitation of natural resources is an essential condition of human existence, throughout the history of mankind; humans have exploited natural resources to produce the materials they needed to sustain growing human populations. Natural resources utilization, mining and processing have caused different types of environmental damages. Sustainable development is a dynamic process and it necessitates continual adjustments to cope with changes in the economy and the environment. It is recommended that to ensure environmental sustainability and sustainable development in the exploitation of natural resources, the concept of material stewardship should be adopted and implemented. To encourage study and adapt techniques for risk assessment, resource pricing and exploitation which are favorable to the environment. Environmental Impact Assessment (EIA) should be well documented, guide lines for implementation should be put in place and undertake monitoring and evaluation of environmental degradation and carryout environmental reports so that natural resource exploitation bodies should carry out mandatory precaution, remedies or compensation for damage done. To establish a system for continuous monitoring of natural resources by the government and social groups in order to encourage public participation in the activities aimed at sustainable development of natural resources like: recycling, waste reduction, afforestation, pollution control, bioremediation and game reserves, and to set up a mechanism for coordination or elimination of discrepancies arising during the implementation of some policies related to utilization of natural resources and provide appropriate sanctions.

Strategies for Sustainable Resource Utilization: There are several strategies that can be used to promote the sustainable use of natural resources. Here are some of them:

- 1. **Conservation and Protection**: One of the most important strategies for promoting the sustainable use of natural resources is conservation and protection. This includes measures such as establishing protected areas, enforcing regulations against illegal activities such as poaching, and promoting sustainable land-use practices.
- 2. **Sustainable Harvesting**: Another strategy is to promote sustainable harvesting practices. This involves using natural resources in a way that allows them to regenerate naturally and not be depleted beyond their capacity to recover. This can include measures such as setting quotas for fishing or harvesting timber and ensuring that they are not exceeded.
- 3. **Recycling and Reusing**: Recycling and reusing natural resources is also an important strategy for promoting sustainability. This can include measures such as recycling paper, plastic, and other materials, as well as using renewable energy sources like solar and wind power.
- 4. Education and Awareness: Educating people about the importance of sustainable use of natural resources and the impact of their actions on the environment is also critical. This can include programs in schools and communities, as well as public awareness campaigns.
- 5. **Collaborative Management**: Collaboration among different stakeholders, including government agencies, local communities, and private organizations, is also essential for promoting sustainable use of natural resources. This can include partnerships to manage protected areas, sustainable tourism initiatives, and sustainable resource management practices.
- 6. **Incentives**: Providing incentives for sustainable practices can also be effective. For example, offering tax breaks or other financial incentives for businesses that use sustainable practices or promoting eco-tourism can encourage sustainable use of natural resources.

Overall, promoting sustainable use of natural resources requires a combination of measures, including conservation, sustainable harvesting, recycling and reusing, education, collaboration, and incentives.

Sustainable Development Principles and Practices

Sustainable development is the economic development process that seeks to satisfy the requirements of the present generation without affecting the needs of future generations. It is maximizes the well-being of current and future populations. Sustainable consumption is using resources efficiently to minimize environmental impact, protecting the ecosystem for future generations. Explore the complexities of this concept, evaluating the balance between the economy and environment. The five principles of sustainable development are as follows:

- Conservation of the ecosystem or the environment.
- Conservation of biodiversity of the planet.
- Sustainable development of the society.
- Conservation of human resources.
- Population control and management.

Natural resources are limited which makes it crucial to utilize them efficiently. Sustainable development aims at restoring the environmental deterioration while developing competent techniques to meet the primary demands of the population. Some of the steps towards sustainable development are harvesting energy from renewable sources, crop rotation, sustainable transport, etc. Different approaches, evaluations, methodologies and advanced studies on this subject have been included in this book. It is appropriate for students seeking detailed information in this area as well as for experts.

Renewable Energy and Alternative Resource Options

The main objective of the Natural resources management is to promote, develop the ideas of renewable resources, the renewability criterion care for the resource classification automatically develop the relation of an exploitation strategy on resources.- Community Based Approach challenges the assumption that conservation is only possible through the exclusion of human activities. This is a new people centered thinking in conservation and management which gradually emerging quite important among the developing countries including India, mainly derived from a political reaction against the environmental authoritarianism of the state. - The resulting picture of the future availability of natural resources is: Critically important to stakeholders: Despite exhortations by some to decouple economic growth from the increasing use of resources, the world's current economic systems require reliable access to natural resources to deliver populations with even a minimal quality of life.

Resources can be classified in several ways: on the basis of renewability, origin and utility. Generally, the energy sources that are freely available are considered as the non-commercial energy sources. The examples of non- commercial energy sources are straw, dried dung, firewood. The non- commercial energy sources are known as renewable sources of energy. The examples include solar energy, bio-energy, tidal energy and wind energy (fig.4).

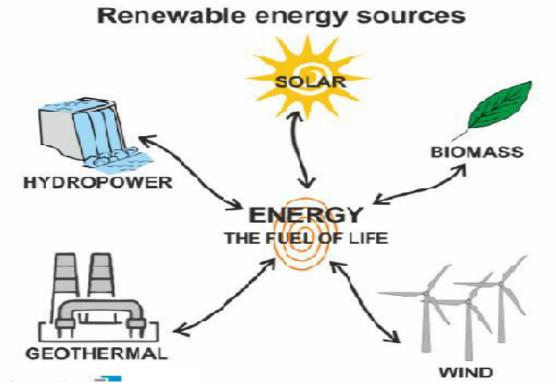


Fig. 4 Renewable Energy Sources.

Classification Based on Renewability: Renewable resources are also known as inexhaustible resources. Resources, which can be renewed either naturally or by human efforts, are known as renewable resources, for example, solar energy, air and water. Some of the renewable resources are always available and do not get exhausted by human activities, for example, solar and wind energy. The quality of these resources can be affected by improper usage. Resources, which take millions of years to form or renew, are known as non-renewable resources. They are also known as exhaustible resources as they cannot be renewed. Energy resources, such as coal, petroleum, natural gas and other minerals are the examples of non-renewable resources. There is a concern about their over-exploitation. They are available in limited amount on the earth's surface and complete utilization of such resources would result in their exhaustion. These Resources have to be used very carefully as complete exhaustion of these resources would have an adverse.

We can reduce the environmental pressure by following the concept named 3R's, which means to Reduce, Recycle, and Reuse.

Reduce: It means to use the natural resources less, which can be done by: like,

- Switching off the electrical appliances when they are not in use.
- Saving fuel by walking or using public transport.
- Saving food by cooking limitedly or not wasting it, and so on.

Recycle: It is defined as the processing or recycling of waste to form new products. Practicing the concept of recycling saves resources, costs, and also reduces the piling of waste materials.

Reuse: It is defined as using an item more than once like,

- Reuse the envelope.
- The containers of jams and pickles should be reused by storing other food items or groceries.
- Use cloth/jute bags instead of the polythene ones, and so on.

3.4 SUMMARY

Man develops natural elements and objects in resources. Unless utilized by men, resources remain inert as a neutral stuff. Man has utilized natural elements and forces of nature for his benefits in several ways. To satisfy their needs, humans have been using resources for time immemorial. This process is called resource utilization. Human skills, technical know-how, and hard work convert the neutral stuff into a commodity or service to serve material and spiritual needs of the human society. Thus, resources are created by man. But he needs the help of culture to convert the neutral stuff into valuable resources. Culture includes all the equipment and machines, means of transport and communication as well as efficient management, group cooperation, recreation, intellectual work, education, training, improved health, and sanitation. Without culture, man has only a limited capacity to work and produce. In the modern age, the application of science and technology has increased the human capacity and capability to use resources in efficient manner for production purposes. For example, united States of America and west European countries have high developed economies for efficient use of their natural wealth with advanced technologies. On the other hand, several countries in Africa, Asia and Latin America are lagging far behind in development level in spite of abundant Since, these countries are lagging behind in terms of advanced natural resources there. technology. Extent of resource utilization in India the natural resources have played a significant role in the socio-economic development of our country. Today, India is the second largest agricultural giant in the world. It is because India has varied climatic conditions and an endless growing season to grow different crops. India's large mineral wealth has enabled India to be industrially developed. In recent decades, in our desire not only to feed the rapidly growing population but also to accelerate economic well-being to vast Indian population, the exploitation of resources has increased phenomenally. This has led to environmental and ecological imbalances as resources were used on unsustainable basis. Production of resources has been motivated by the maximization of output and profit maximization rather than the optimization of net social benefits. The precious resource of land is under the threat of degradation, because of soil erosion,

deforestation, overgrazing, and careless management of forests. Unscientific farming practices like Jhuming in northeast India and an excessive use of chemical fertilizers and pesticides coupled with over irrigation result in loss of soil nutrients, water logging, and salinity, under the pressure from rapid population growth, the available resources of water are being exploited and depleted at a fast rate. Due to lack of technology only 37% of total annual flow of Indian rivers and equal proportion of the available ground water resource is available for use. Now, let's review human population growth and how it is influencing resource consumption. The human population has been steadily increasing and reached over eight billion people in 2023. All human require resources for survival, and this rapid population growth is putting a great deal of stress on natural resources, which are substances and energy sources that we take from the environment and use.

3.5 GLOSSARY

Afforestation: The action of planting trees on an area of land in order to make a forest.

Agro forestry: Agriculture incorporating the cultivation of tree.

Bio-diversity: The diversity of species of plants and animals in an ecosystem with specific environmental conditions is called bio-diversity.

Concentration of resources: This has divided the society into haves and have not or the rich and the poor.

Depletion: When quantity or number of something continuously reduces.

Deterioration: Process of gradually becoming worse.

Development: The process of becoming bigger, stronger, better etc.

Environmental degradation: It is a process through which the natural environment is compromised in some way, reducing biological diversity and the general health of the environment.

Global ecological crisis: Over-utilization of resources has led to the global ecological crisis such as global warming, depletion or ozone layer, pollution and land degradation.

Irrigation: Watering the land or crops through canals, tube wells, drip or sprinkler method, etc.

Navigation: Movement of ships, boats, etc., from place to place through waterways.

Over exploitation: The action or fact of making excessive use of a resources. It refers to harvesting a renewable resource to the point of diminishing returns.

Population growth: The increase in the number of the people in a given areas.

Population pressure: Rapid population growth continues to be a major underlying force of environmental degradation and a threat to sustainable use of natural resources.

Renewable energy: Energy from a source that is not depleted when used, such as wind or solar power.

Resource scarcity: A low supply and high demand of a limited resource.

Resource utilization: Resource utilization is the measure of how much available resource are currently using.

Resources: A resource is any physical material constituting part of earth that human need and value.

Skill: Ability to perform certain task with efficiency.

Static: Lacking in movement or not changing.

Sustainable resource utilization: Natural resource management refers to the sustainable utilization of major natural resources, such as land, water, air, minerals, forests, fisheries and wild flora and fauna.

Sustainable: Involving the use of natural products and energy in a way that does not harm the environment.

3.6 ANSWER TO CHECK YOUR PROGRESS

 Some regions of India are rich in certain resources and poor in some other resources. E.g. Rajasthan is poor in water resources but rich in solar and wind energy.

- Some regions are self sufficient while other regions very poor in important resources, ex. Madhya Pradesh is rich in many resources but Ladakh is poor in resources.
- 3. Wastage of resources can be avoided by planning.
- 4. Environmental pollution can be reduced.
- 5. Over exploitation of resources can be avoided.
- 6. Depletion of resources- Over utilization has led to the depletion of the resources for meeting the greed of few individuals. For example, over utilization of petroleum products has led to a situation where most of the countries of the world are facing energy crisis.
- 7. Rising population is pressure on natural resources: natural resources are the constant things required for the growth and development of mankind. However, the availability of natural resources is limited. An increase in population directly increases the need for such natural resources.
- 8. Agro-forestry is a collective name for land-use systems and technologies where woody perennials (trees, shrubs, palms, bamboos etc.) are deliberately used on the same land management units as agricultural crops and animals, in some form of spatial arrangement or temporal sequence.
- 9. Resource Planning is a technique or skill of proper utilization of resources. There are two stages of resource planning:-
- 10. Identification and listing of resources: Surveying, mapping and the measurement of the qualities and the quantities of the resources ate the important activities undertaken at this stage.
- 11. Planning for exploitation: Develop a planning structure with suitable technology, skill and institutional setup.
- 12. Match resource development plans with national development plans.

3.7 REFERENCES

Aina A. T. and Salau A. T., (1992): The Challenges of Sustainable Development in Nigeria. Nigerian Environmental Study/Action Team (NEST), Rio-De-Janeiro, 8-16, Brazil.

Das, M.M. (1995): Environmental Degradation and Sustainable Development, North Eastern Geographer, Vol. 26, (No 1 &2).

Hazarika B, (2014): Population Growth and Problems of Development in Northern Part of Kamrup (rural) district, Assam; An Unpublished Ph. D Thesis, Guwahati University, Guwahati.

Hazarika, B. and Bhattachary, N. (2022): POPULATION PRESSURE AND ITS IMPACT ON FORES. *Journal of Positive School Psychology*, Vol.6, No.4, 4245-4255 Resources in North East India, <u>http://journalppw.com</u>

Kalita, M and Sarma N (2017): Education ethics and excellence, Lakshi Publisher, New Delhi. pp 97-98

Kaushik A and Kaushik C.P. (2004): perspective on environmental studies, New Age International Publisher, New Delhi. P-37

Lindkvist E, Ekeberg O, Norberg J. (2017) Data from: Strategies for sustainable management of renewable resources during environmental change. Dryad Digital Repository.(<u>http://dx.doi.org/10.5061/dryad.527pn</u>) rspb.royalsocietypublishing.org Proc. R. Soc. B284: 20162762 8 Downloaded from

Liyanage, C.P. & Yamada, K., (2017): Impact of Population Growth on the Water Quality of Natural Water Bodies. Sustainability 9:1405.

Maja, M.M., & Ayano, S. F., (2021): The Impact of Population Growth on Natural Resources and Farmers' capacity to Adapt to Climate Change in Low-Income Countries, *Earth System and Environment*, Springer Nature Switzerland AG. <u>https://doi.org/10.1007/s41748-021-00209.6</u>

Omofonmwan, S.I., and G. I. Osa-Edoh. (2008): The Challenges of Environmental Problems in Nigeria, *Journal of Human Ecology* 23.1: 53-57.

Planas and Florent(2012) The Exploitation of Natural Resources, *Un An Pour La Planete*. Retrieved- 04 July, 2013.

Sinha, B. K & Choudhury, (2008): Environment, Pollution and Health Hazards; APH Publishing Corporation, New Delhi.

Internet sources: https://www.weforum.org/reports/the-global-risks-report-2018.

3.8 TERMINAL QUESTIONS

Answer the following questions.

- 1-What is resource utilization?
- 2-What are the best strategies and approaches for efficient resource utilization?

3- How does population affect the environment and natural resources?

- 4- How rising population is a pressure on natural resources?
- 5- Population explosion is the root cause for depletion of natural resources. Explain.
- 6- How is the utilization of natural resources linked with development?
- 7- What strategies can be used to promote the sustainable use of natural resources?

8- Discuss the problem which has been caused due to over utilization of resources? Suggest any two ways to save the resource?

- 9- A. Tick ($\sqrt{}$) the correct option.
- 1. Future generations will depend on solar energy because it is—
- (a) Biotic (b) man-made
- (c) Inexhaustible (d) non-renewable
- 2. Which one of the following resources can be recycled?
- (a) Gold (b) coal
- (c) Land (d) natural gas

- 3. All the a biotic resources include—
- (a) Living beings (b) non-living things
- (c) Inexhaustible resources (d) renewable resources
- 4. Available resources which are not being tapped fully for the time being are called—
- (a) Actual resources (b) man-made resources
- (c) Biotic resources (d) potential resources
- 5. Which one does not promote conservation of resources?
- (a) Use resources more efficiently. (b) Optimum utilization of resources.
- (c) Use as much resources as required. (d) Reduce wastage of resources.

B. Fill in the blanks.

- 1. -----Can be used again and again after processing.
- 2. On the basis of occurrence, resources are classified into two categories ---- and

-----.

3. With advancement of technology, availability of------ and ----- labour are necessary for resource utilization.

- 4. Developed countries are economically self-sufficient and------ advanced.
- 5. The----- resources need a detailed survey for estimating their quantity and quality.
- C. Write a technical term or an appropriate word for each of the following statements.
- 1. Any material which is used to satisfy human needs.
- 2. Resources which cannot be renewed.
- 3. Resources which are created by human beings.
- 4. The resources which are surveyed and developed.
- 5. Sustainable and optimum utilization of resources.
- D. Answer the following questions in brief.

1. 'Utility and value of a resource vary from time to time and place to place.' Give any three examples to support the statement.

- 2. Why are human beings considered the most important resource for development?
- 3. Differentiate between biotic and a biotic resources. Give examples for each.
- 4. Why is there a need for resource planning? Give any three reasons.
- 5. Mention any six factors on which the utilization of resources depends.

UNIT 4: NATURAL HAZARDS AND RISK MANAGEMENT

4.1 INTRODUCTION

4.2 LEARNING OBJECTIVES

4.3 NATURAL HAZARDS AND RISK MANAGEMENT

4.4 SUMMARY

4.5 GLOSSARY

4.6 ANSWER TO CHECK YOUR PROGRESS

4.7 REFERENCES

4.8 TERMINAL AND MODEL QUESTIONS.

4.2. OBJECTIVES

After reading this unit you will be able to understand:

- Difference between the concept of hazard, hazard event, secondary hazards, multiple hazards.
- The classification of natural hazards and types of natural hazards.
- The causes that is responsible for the occurrence of various types of natural hazards.

4.1 INTRODUCTION

Since 1995, the world has experienced the deadliest tsunami caused by a massive Indian Ocean earthquake and devastating tsunami in Japan caused by the largest and the costliest earthquake in the history. Heavy and catastrophic flooding situation in Venezuela, Pakistan and central Europe, Haiti earthquake, deadliest hurricanes and tornados in North America and wildfires in various parts of the world are the some of the examples of world's biggest natural hazards. Volcanic eruptions cause by active volcanos has led to shut down of various domestic as well as international airports. Every year natural hazards are affecting millions of people's lives. For the occurrence of a hazardous event various natural process are involved which eventually becomes turns into a big disaster like volcanic eruptions, earthquakes, flooding, landslides etc. Some of the process takes place deep inside the earth and some process takes place on the earth surface. For example volcanic eruption and earthquake events are the outcome of some events that take place inside the earth, while events like flood, drought, cyclone phenomenon occur on the earth surface due to external process. Some events involve both internal and external process in detail. You will also learn the ways of disaster risk management or disaster risk reduction.

Data from world Meteorological Organization of major natural hazards shows that cyclones and flood has causes maximum damage during 1963-2002. (Table4.1) Each continent in the world, is effected by natural hazards resulting in millions of deaths and loss of property every year. Asia's (41%) share to natural hazard is the maximum among all the continents, followed by Americas (25%), Europe (15%), Africa (14%) and Oceania (5%) (fig.4.1)

Natural Hazard Types in the world	Damage due to Natural hazards (%)
Floods	32
Tropical Cyclones	30
Draught	22
Earthquakes	10
Other Hazards	6

 Table: 4.1 Damage caused by Natural Hazard worldwide

Source: World Meteorological Organization

The United Nation Disaster Relief Coordinator (UNDRCO) report reveals that about 90% of all the reported natural hazards take place in the regions of developing countries. These types of observation may not be true because of the fact that natural hazards do not know any political, social-economic boundaries and do not consider any of them at all. These observations and research is based on the fact that most of the developing countries face natural disasters due to their location in tropical or subtropical region. In these regions most of the atmospheric process occurs and they cause numerous types of natural hazards such as floods, draught, cyclones, forest fire etc. Natural hazards like earthquake, volcanic eruption is also widespread in the region due to tectonic processes.

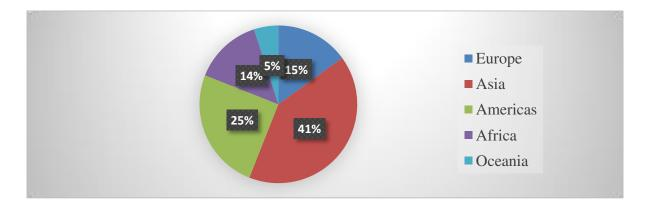


Fig: 4.1. Worldwide Distribution of Natural Hazards

In the developing countries, factors such as rapid rate of urbanization, expansion of industrial areas, agricultural development, increasing population and social development continuously accelerating the magnitude and frequency of natural hazards. Due to high frequency of such hazards it can be said that developing countries are continuously facing or living with natural hazards. The development program in these countries have often been destroyed and, therefore, disturb their progress level and their future plans also get halted due to the funds that are to be needed for the relief and recovery activities. It is to be noted, that a single hazard can damage a nation's social infrastructure to a great extent (Hewit, 1997).

India is vulnerable to many natural hazards. The most commonly experienced natural hazards in India includes flood, cyclone, earthquake, cloud burst, tsunami, landslide, drought, snow avalanche, forest fire, heat wave, coast line erosion and inundation and lightning. Besides, these natural hazards, like other countries in the world, India is also vulnerable to other new and emerging hazards such as biological, chemical, radiological and nuclear emergencies but these hazards are not to be included to study in deep in this unit as these all are man-made hazards and we are discussing only about natural hazards. It has been found that developing countries all around the world are most affected and there exist very high average annual loss to lives and properties. India is also affected by some of the very deadliest natural disasters due to its geographical location, climate and geological settings.

In india cyclones and flood hazards has caused maximum amount of damage and also millions of people each years which also claims huge loss of lives and livelihood. Both cyclones and flood hazards affect 8% and 12% landmass respectively each years in which more than 40 million hectare and is affected by flood only. In India eastern coastal regions are mostly affected due to cyclones and associated flooding. Tamilnadu, Andhra Pradesh and Odisha are the most affected states in India in which super cyclone in Odisha in 1999 have affected millions of people with large number of human casualties. Similarly in 1997, 1990and 1996 Andhra Pradesh was badly affected by the cyclones with estimated loss of more than 20 billion. Bihar, Odisha, Uttarakhand, Karnataka, Assam, Andhra Pradesh J&K are most flood prone states in India. In north Bihar Kosi flood in 2008 has affected more than 19,323 livestock perished. Every years events like flood and draught covert thousands of hectares into infertile land. In india more than haft of the landmass which is nearly 58.8% is prone to earthquakes of moderate intensity to very high magnitude. India has 7516 kms long coastline out of which about 5700 kms coastline is prone to tsunamis and cyclone. At the same time about 68 % of the cultivable area which consists of

around 116 districts is vulnerable to draught. In india a large portion of hilly areas are under continuous risk of landslide. (NIDM, 2018)

4.3 NATURAL HAZARDS AND RISK MANAGEMENT

Concept and Definition of Natural Hazards:

The frequent occurrence of various natural hazards/disaster of different magnitudes and intensities in the recent past has brought the situation, where the basic concepts of Hazards, Disasters, Vulnerability, Risk, Mitigation and Management need to be discussed and should have clear understanding. A natural hazard is a natural event or process which has the potential threat to damage the life, property, people's livelihood, and environment socio-economic structures. These events or process are not hazard in them but they become hazard when they occur in area areas which affect people and associated livelihoods due to their close proximity to these events. The word hazard owes its origin from a classic old French word 'hasard' and an Arabic word 'azzahr' meaning chance or luck.

Difference between the concept of hazard event, secondary hazard and multiple hazard:

Hazard event: Environmental events become hazardous only when they threaten to affect human and his surroundings. If these events do not affect human beings, they are simply called as natural phenomena, not natural hazards. Any natural phenomenon, even or process that occurs in populated areas and causes serious damages is called as hazardous event. Magnitude, frequency and intensity of a hazard determine the level of harm it can cause to human and his surroundings at the point of its occurrence (Singh, 2006). The frequency and severity of a natural hazards can be increased by the intervention of human.

Secondary hazards: The hazards that follow other hazards or are the outcomes of any pervious hazard are called as secondary hazard. For example there are various secondary hazards associated with an earthquake such as Tsunami, landslide, Collapse of Buildings, dam failures etc.

Multiple hazards: When more than one hazard event impacts the same area, there arises a multiple hazard situation. These different hazard events may occur at the same time or may be spaced out in time. For example earthquake, tsunami and landslide all together can impact the same area in a single day or in a week.

Natural Hazards and Types and Causes:

Geological Hazards	Landslide, Earthquake, Volcanic eruption, Laher Avalanche,		
	Tsunami		
Hydrological Hazards	Flood, Draught, Wave action, Glacial Avalanche		
Atmospheric Hazards	Cyclones , Hurricanes , Tornados , Hailstorm, Heatwaves		
	Wildfires, Blizzards, Thunderstorm		

Natural Hazards are classified into following categories:

Landslides:

The term landslide describes various types of down slope movement of rocks, soil or other materials such as artificial fills by sliding, falling or flowing due to gravitational pull. This event may occur very rapidly or slowly depending upon the material. Landslides are generally associated with the movement of rocks in mountainous areas but it also can occur in the areas of open pit mining or surface excavation for various activities.

Types of Landslides: The definition of landslide various for various professionals such as engineers, geologist or planners. There is a large diversity in the definition of landslide hazards. There are various types of landslide given below.

- Slides: In the term 'landslide' several kinds of mass movement is included. There are two major type of slides given below.
 - a) **Rotational landslide:** In this type of landslide the downward or outward movement of mass takes place through a slip surface which is concavely upward which is commonly in spoon shape. The materials of the failed blocks tend to rotate on an axis parallel to the slip surface. fig. 4.2 (a)

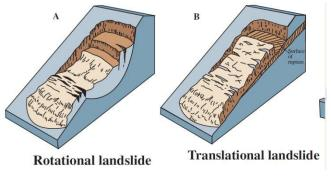


Fig: 4.2. Source: Prepared by Author

- b) Translational landslides: In this type of slide movement of mass takes place through a roughly planner and inclined slip surface with very less rotational movement or backward inclination. Transitional landslide involves movements of materials such as loose and unconsolidated soil or at some instance large slabs of rocks. Fig 4.2 (b)
- c) Block slide: This type of slide involves the movement of a large single unit of mass or some relatively or closely coherent mass. Fig. 4.3 (c)
- ii) Falls: The free fall, rolling and bouncing movements of detached materials from the cliffs of steep slopes. Fig. 4.3 (d).

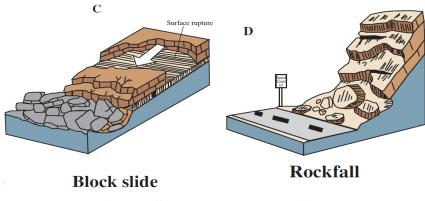


Fig: 4.3 Source: Prepared by Author

- iii) **Topple:** The fall, bounce or downward rolling movement of a block of a rock which rotates or tilt forward. Fig. 4.4 (E)
- iv) Flows: Mass movements of several types such as debris avalanche, earthflow, debris flow, mudflow and creeps are included in a wider term known as flows.
 - a) **Debris Flow:** It involves rapid mass movements in the form of slurry which is mainly caused by heavy surface water flow which erodes and mobilises loose soils, and organic matters and rocks. Fig 4.4 (F)

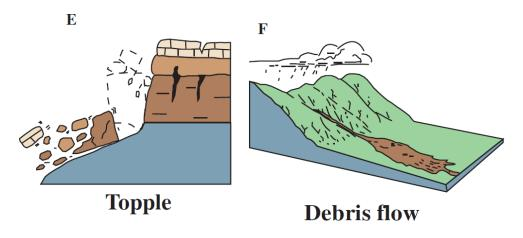


Fig4.4 Source: Prepared by Author

- **b) Debris avalanche:** This is mainly an advanced or another form of extremely rapid debris flow. Fig 4.5 (C)
- c) Earth flow: This has a hourglass shape characteristics in which liquefied material runs down and a hollow depression is formed at the head. Fig. 4.5 (H).

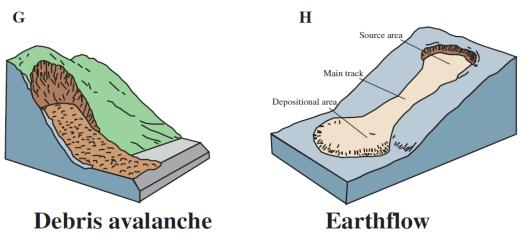


Fig: 4.5 Source: Prepared by Author

- Mud flow: Mud flow is a flow of comparatively smaller size materials in which more than 50 percent of the material is consists of sand, silt or fine clay sized particles.
- e) Creep: The movement of soils, rocks or any other material through very slow or steady process or speed is called as creep. Fig. 4.6 (I).

f) Lateral spreads: The horizontal movements of materials which takes place on a more gentle slopes which usually occurs due to liquefaction of saturated sediments. Fig 4.6 (J)

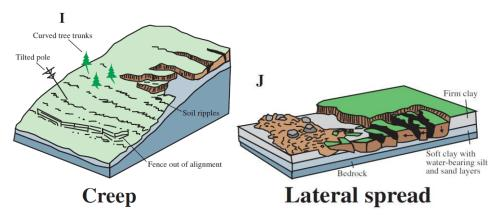


Fig: 4.6 Source: Prepared by Author

v) Complex movements: It is the combination movements such as topple, slides, falls, flows and spreads.

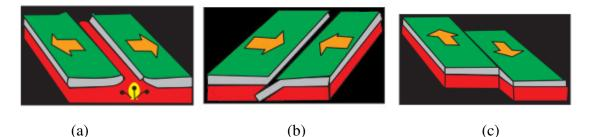
Causes of Landslides: There are multiple causes of a landslide which can be classified under geological, hydrological and human induced causes. Geological causes of landslide involves weak or sensitive materials, weathered, sheared, fissured or jointed materials. Stiffness of any material or adversely oriented discontinuity also leads to landslides. The morphological causes of landslide involves tectonic or volcanic uplift, glacial rebound, various types of erosions and weathering due to freeze and thaw actions. The human activities that leads to landslide are excavation and loading of slopes, deforestation, mining, artificial vibrations, drawdown of reservoirs or leakage of water from the utilities.

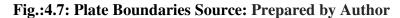
Earthquake:

Earthquake is one of the most destructive natural hazard in which crust of the earth starts suddenly shaking. Earthquakes come without any warning any time in day or night which is near impossible to predict. It can cause damage to infrastructures and buildings within seconds. It does not only cause damage to life and property but it also disrupts the normal functioning of the society, economy and government.

Cause of Earthquake: The earth on which we like and perform various activities is consists of three different layers. These three layers are named as core, mantle and crust. Core is the innermost layer of the earth which mantle layer is situated between core and the crust which is the uppermost and comparatively a thin layer. The thickness of the uppermost layer of the earth varies at different continents and oceans. It ranges from 10 kilometers under the sea and 65 kilometers under the continents. The study of earth's interior becomes important to study here because it provides us with numerous shreds of evidence to study about the causes of earthquake. The uppermost layer of the earth is not in one single piece. It is consists of different small and large portions which vary from a few kilometers to hundreds of kilometers. The plate tectonic theory of Alfred Wegener suggests that these small and large portions are like plates. According to this theory these tectonic plates are floating on more mobile layer of upper mantle. These plates are driven by some mechanism of thermal convection currents. Due to movements of these sudden shake in the earth's crust. According to movement of these plates these stresses can be classified as;

- a) Divergent plate boundaries
- b) Convergent plate boundaries
- c) Transform plate boundaries





Earthquakes are generally originated due to movements of plates towards these plate boundaries. The stress areas of these plate boundaries release huge amount of cumulated energy due to rupturing or slipping. The zones of stress caused by movement of these plates are known as 'faults'. The earth's crust continuously stresses due to movement of tectonic plates and reaches to a point of maximum supportable strain point. To release such strain rapture is generated along with the fault line and the rock starts to rebounds itself by using its own elastic stress. Due to occurrence of this fault rapture, a vibration is generated which is called as seismic waves. These waves radiate in all the direction from its focus. The point from where the energy is released is called as focus of an earthquake. The focus can be located either very deep inside the crust or it may be located near the surface. The point which is located directly above the focus on the earth surface is called 'epicenter' of an earthquake. This is also the point where the earthquake is felt first. (Fig. 4.8)

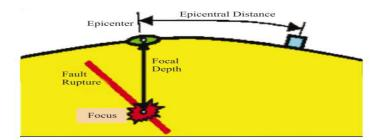


Fig: 4.8 Focus and Epicenter of an earthquake Source: Prepared by Author

The vibrations occurred due to actual rapture varies in terms of velocity and frequency. Some minor vibrations may last for few seconds while for major earthquake it can last as long as one minute. The vibration in the surface is mainly caused by 'surface' and 'body waves'. There are three types of earthquakes according to their focus depth.

- Shallow Earthquake (less than 60 kms deep)
- Medium Earthquake (60 to 300 kms deep)
- Deep Earthquake (300 to 700 kms deep)

Deep earthquakes are less destructive in comparison to medium and shallow earthquakes because the impact of waves reduces by the time it reaches to the surface. Due to close proximity to the earth surface shallow earthquakes are more common and extremely destructive. Earthquakes can be measured on different scales. Generally it is measures by the two different scales which show magnitude and intensity. Seismograph is the instrument which records the vibration of the earth surface. It measures the energy or magnitude of the earthquake. The amount of energy or magnitude of the earthquake is measured by 'Seismograph' which is an instrument that records vibration in the earth surface. This scale which measures the magnitude of the earthquake is known as Richer scale. This scale was named after a seismologist Charles Richter who developed this scale. Another type of scale measures the intensity of an earthquake and its impacts where it occurs. This scale was developed by an Italian seismologist Mercalli in 1902. This scale was modified and extended accordingly to suit present times which are known as Modified Mercalli Scale. This scale uses the values from I to XII to measure the intensity of earthquake in terms of its impact on the people, physical structure and earth surface. Earthquake with intensity of VI on this scale, people tremors can be felt and cracks can be seen on the walls. Earthquake with an intensity of XII on this scale make the buildings and structures collapse which leads to total disruption in the people's lives and normal functioning of society and governance. Although it is claimed by some scientists that they can predict the earthquake, but exact and accurate prediction of earthquake is still not possible. Possible risk reduction or mitigation measures for earthquake hazard include community preparedness, planning, and public education and improved engineering structures. Enabling community is of vital importance in earthquake hazards. Earthquake safety guidelines and should be made compulsory for all physical structures.

Tsunami:

Tsunami is derived from Japanese words, 'tsu' meaning harbour and 'nami' meaning waves. Tsunami is consists of a series of many consecutive waves which have a long wavelength and period. Therefore, it is not a single large wave, and because it consist many waves it is also called 'tsunami wave train'. The tsunami is incorrectly and popularly called tidal waves, but actually there is no relationship with daily ocean tides. Tsunamis can come anytime in day or night. Tsunami waves are very destructive in nature because they occur due to impulsive or rapid displacement of the sea bed level. These Tsunami waves are mostly generated by seismic activities, volcanic eruptions, landslides or due to impact of large meteoroid. The sea water swells up due to massive displacement and violent motion and eventually surge over the land with extremely destructive power. Tsunami waves are much different from the ordinary oceanic waves. Ordinary waves are the result of blowing wind on the water surface. Tsunami waves are faster than the normal oceanic waves. While ordinary waves mostly travel at a speed of 100kmph while the velocity of tsunami waves is more than 700kmph in deep water. Even on the shores the speed of Tsunami is between 30-40 kmph which is much faster than a person can run. Tsunamis range from few centimeters in height to nearly 30 meters, but most of the Tsunamis are less than 3 meters in height. In deep waters despite of their speed Tsunamis are less than one meter in height which cannot be noticed by the ships because of their long wavelength and period. As the Tsunami moves towards the shallow water, the height of the waves may increase 10 times. These Tsunami waves also get amplified by some certain sea floor features or shoreline. It has been noticed that around 1.5 kms land from the sea coast can be flooded by Tsunamis.

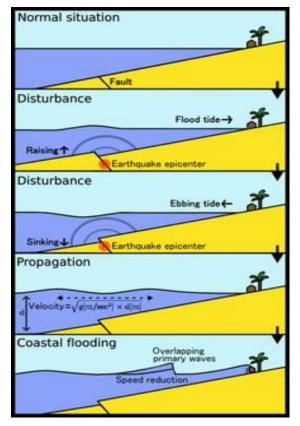


Fig: 4.9 An earthquake causing Tsunami, Source: Prepared by Author

The tsunami waves have enormous force and they are capable enough to destroy and structure in the coastal areas. Large rocks, boats and other debris can even move hundreds of feet inland due to wave activity. Tsunami water can enter into rivers and streams that drain into ocean. Tsunamis can travel through these channels and can cause flooding in the areas far away from the coast. It causes a large scale destruction to the lives and property in the area. Tsunamis have occurred in all the oceans but majority of Tsunami events have occurred in pacific ocean. Predictability of tsunami is very challenging because exact prediction of earthquake is still not possible. However, real time monitoring of seismic data and satellite observations have made it possible to provide some early warnings to general public. Tsunami warning systems can be classified into two categories.

- I) ITWS (International tsunami warning systems)
- II) RWS (Regional warning systems)

Prevention of a tsunami event is not possible but some mitigation measures can be taken to reduce the disaster risk. An extensive programme of building flood gates and tsunami walls has been implemented by Japan in tsunami prone highly populated coastal regions. Further, a comprehensive site planning and land management, zoning and designing of tsunami hazards, elevation of coastal homes, construction of water breaker barriers, flood management and proper timely evacuation plan can reduce the impact of tsunami in any prone area.

Flood and Dam Burst:

Flood is a hazardous event in which there is significant increase in the water level along with a river or any costal region which is not usually submerged. Floods sometimes takes place slowly and takes many hours, while at some instances it takes place suddenly without any warning. These floods are caused due to heavy rain, breach in the embankments, spill over's etc. Floods are of various types like riverine flood, flash flood, coastal flood and urban floods etc. Floods have always caused destruction and miseries to the people especially in rural areas. Sometimes it also causes epidemics like malaria and cholera. Flood event causes large scale destruction of structures, lives and livelihoods of the people. It creates a condition of scarcity for fresh drinking water. Flood has huge impact on agricultural production because it damages the crops because water remains standing for a long time.

Flash floods are the results of cloud burst or excess very heavy and torrential rainfall. In this type of flooding a huge amount of water is rapidly released in less than six hours. This type of flooding is also caused by the failure of dams. Sudden and rapid release of water due to a dam failure cause flooding in low-lying areas. It is most likely to damage huge life and property. It washes away even some big physical structures. Location of dams in high intensity earthquake prone zones, geological instability, and use of substandard construction material, landslides or poor engineering can lead t such hazards. It has similar impacts and consequences on human life and environment like flash flood hazard due to torrential rainfall. The causes for floods are different for both rural and urban areas. The most common causes of floods are given below;

- a) Very heavy and torrential rain
- b) Reduction in water carrying capacity of the rivers due to heavy siltation in the bed.
- c) Blocking in the drains due to landslide in any area.
- d) Construction of Reservoirs and dams.
- e) Storm surges in the cyclone prone areas.

Floods are very devastating and entire system get collapse in the region affected by flood. It becomes very important to have a concrete mitigation and risk reduction plan for flood disaster. Flood prone area mapping and land use control in risk prone zone can be one of the most effective mitigation programme. Flood hazard mapping based on historical records provide a clear-cut indication of inundation areas. Timely evacuation or relocation of people to safer places, vegetation protection, removal of excess silts from the rivers and other sources can help in minimizing risk of flood hazard. Flood proofing and flood diversion provides some other methodologies for flood hazard mitigation and management.

Draught:

Draught is a condition of deficiency in rainfall from its normal pattern or complete absence of rainfall for a long period of time. This condition for long period causes shortage of water both for domestic and agriculture purposes leading to social distress. The condition of imbalance between demand and natural supply of water creates draught like situation. Draught is also defined as a negative balance between amount of rainfall and use of water in a geographical area. Similarly, improper distribution of rainfall in the time and space also causes drought.

Draught is a natural hazard which is very different from other hazards as its onset is very slow. Sometimes it takes months or years for its onset. Demarcation of its onset, severity and end of this hazard is very difficult. Sometimes shortage of natural water supply due to unusual dry period also create situation of water stress. The impact of drought gets intensified due to event of successive draught periods. Draught affects a large geographical extent but causes less structural damage. It can be very devastating because drying of water sources leads to crop failures, death of animals, malnutrition and ill health of people becomes widespread.

Types of Draught: According to National Commission on Agriculture in India, draught can be classified into three categories.

- a) Metrological Draught: It is the condition when there is reduced or absence of rainfall as compared to its normal pattern. This type of draught is considered less severe draught which can be identified in hot weather or in sunny days.
- b) Hydrological Draught: This type of draught condition often leads to reduction in the natural flow of streams or reduction in ground water level and stored water supplies.
- c) Agricultural Draught: This type of draught occurs when there is insufficient soil moisture which leads to redetection in the crop yield. Initially there is reduced sessional yield of crops but later it may result into severe shortage in the food supply leading to a situation of famine, malnutrition and ill health.

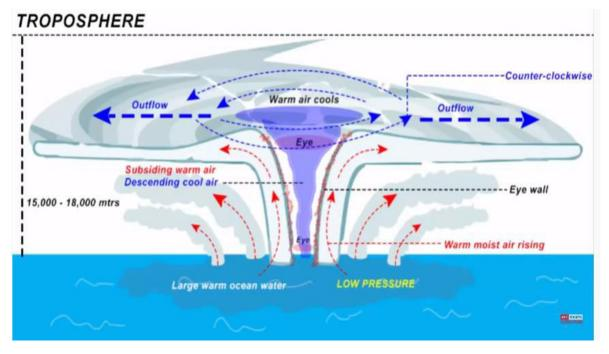
There are some mitigation strategies which can be helpful to manage risk for draught. General awareness campaigns and education about water conservation techniques and water harvesting system through various communication platforms can reduce half of the problems. Draught monitoring, runoff management though water harvesting, contour bunds and contour cultivation can help in increased sustainable agriculture production. Expansion of irrigation facilities, livelihood and draught planning with a better coordination can reduce the vulnerability towards draught.

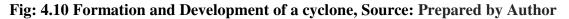
Cyclones, Hurricanes and Tornadoes:

Cyclones mostly occur in tropical region, therefore they are known as tropical cyclones. They travel at a very high wind velocity which can range from 65Kmph to 75 Kmph for a cyclonic storm to 160 to 190 Kmph for a extremely severe cyclone. Cyclone is an intensive low pressure region where very strong swirling wind starts blowing in anticlockwise in northern hemisphere and clockwise direction in southern hemisphere. Cyclones with the strong winds an exceptional rain causes heavy destruction in the nearby coastal areas. It damages the houses and there is complete disruption due to heavy downpour causing rise in the seas and water intrudes hundreds of kilometers in the land. Cyclones causes' huge loss to life, livelihoods and property and economy also get impacted badly. It can devastate lakh of hectares of fertile land and destroys trees, houses and vegetation's. Tropical cyclones are known by different names in different regions of the world. Cyclone can be studied through its different stages of development. Development of a cyclone requires some necessary conditions.

- Formation of cyclones takes place in the region where sea temperature is more than 26 °C because tropical cyclones require abundant amount of water vapour which can be supplied through the process of evaporation.
- It also requires a very high relative humidity in the atmosphere for an altitude of more than 7000 meters so that process of condensation and cloud formation can take place.
- Instability in the atmosphere is required.
- Location should be in tropical region where Coriolis force can affect the direction of the wind circulation.

After satisfying the above mentioned conditions a cyclone starts to develop and reaches to finally mature stage. A strong spiral wind pattern forms and tend to move inwards to a comparatively calm zone. This centrally located calm area is a very low pressure area which is also known as 'eye' of a cyclone. (Fig. 4.10) After reaching to a fully matured stage cyclone begins to weaken in the next stage as it moves towards the land. When the cyclone moves towards the land or hit the land it gets cut off from the source of warm moist air. Cyclones also start to weaken when it reaches to very high altitude where there is less turbulence. Generally, a cyclone may last for less than 24 hrs. to more than 3 weeks. The life cycle of a cyclone on an average takes six days to complete but cyclone can take more time than average.





It becomes very important to implement a detailed risk reduction plan for cyclones which is merciless and destructive in nature. The most possible risk reduction measures for cyclone is coastal belt plantation and hazard mapping through meteorological records. This helps in timely evacuation and relocation of people at safe sites. Further, land use control in the risk prone areas and improved engineering structures through scientific site planning can be of a great importance. Flood managements for torrential rainfall and storm surges can be incorporated in cyclone mitigation measures. Improving vegetation cover and shelterbelt plantation can minimise the devastative and impacts of cyclone hazard.

Hurricanes: Tropical cyclones are named differently in various regions of the world. Cyclones are known by the name of 'Hurricane' in USA and Eastern pacific Ocean. These are also a cyclonic storm which forms on the oceans. A hurricane can travel with the speed more than 74 miles per hours. It seasonally begins in Atlantic ocean in the months between June to November.

Tornados:Tornados are a very violent form of a windstorm which has a very rapidly rotating column of an air with funnel shaped clod. Tornados are deadly and difficult to predict which damages millions of dollars property each year. Eastern part of UAS has more tornados than any other part in the world.

Volcanic eruption and Laher

There are various natural hazards associated with volcanic eruptions. It includes flow of lawa, falling of bombs and blocks, pyroclastic flows, debris avalanche (landslides), lightening, ash falls and lahars. In addition, fumaroles and poisonous gas eruptions can occur, and some large volcanic eruptions can produce tsunamis and climate changeIn a laher huge amount of volcanic materials like rocks, muds, ashes flows downwards from a volcano with a rapid paces which can destroy structures and also can be very devastating. (Fig. 4.11)

Blizzards, Hailstorms and Thunderstorms

Blizzards is a condition of reduced visibility due to a very strong snowstorm in winter seasons. It can cause road accidents, disruption in power and fuel distribution system.

Hailstorms are very hazardous which occurs due to thunderstorms and they damage the areas where the hailstones fall. They are very dangerous to houses, wild animals crops and fields etc.

Thunderstorms are one of the most hazardous atmospheric phenomenon. It cause heavy lightening, reduced visibility, hails, turbulence and even damage to many physical structures. They are formed by the process of convection in the atmosphere when the atmosphere is heated unevenly. Sufficient moisture level, lifting of air and instability are some of conditions for the development of a disastrous thunderstorm.

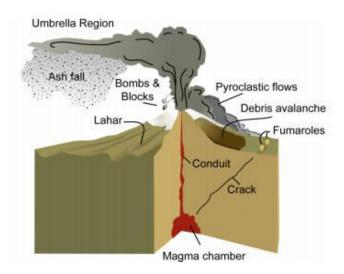


Fig: 4. 11 Hazards associated with volcanic eruption, Source: Prepared by Author

Risk Management and Mitigation Measures

In the above portion of this chapter you have learned about concepts and definition of hazards. At the same time now you are familiar with various types of hazards and causes of those hazardous events. These events cause huge structural and non-structural damage in the society. Therefore this becomes an important aspect how to reduce, manage or minimize impacts of such hazardous events. In this section of the chapter you will learn about risk management and mitigation measure for some natural hazards. Disaster risk management embraces two interrelated ways;

- Preparedness: The measures that can be taken by all the stakeholders to minimize and reduce the damage to life, property and critical services before the occurrence of a hazardous event
- Mitigation: Mitigation involves certain measures to minimize or reduce the impact of a disaster and at the same time it also tries to improve the vulnerable condition of a community from a potential disaster.

Disaster Management Cycle

Disaster management cycle is a holistic term approach which includes planning for a potential disaster before its occurrence, at the time of occurrence as well as post disaster responses. The activities and the measures that are taken before the occurrence of a disaster is known as pre disaster response. The activities such as search, rescue and relief operations, rehabilitation and reconstruction are post disasters responses. Disaster management or disaster risk management activities are carried out in three different stages.

- Pre-disaster stage of disaster management cycle includes the activities to minimise the losses can be caused by a potential disaster. Before the occurrence of a disaster various awareness programmes, preparation of a concreate disaster management programme at community and household level are carried out. In the broader sense these activities are known as preparedness and mitigation activities.
- 2. During disaster stage: This is the second stage in the disaster management cycle the emergency response activities are carried out in order to minimise the sufferings of the disaster victims and to ensure their needs at that time.
- 3. Post-disaster stage: This is the third stage in the disaster management cycle which includes the activities that are carried out after a hazardous event. In this stage activities such as search operations, rescue measures, providing medical aid, safe drinking water and food, rehabilitation of people are carried out. In this stage mainly recovery and response activities are taken into account.

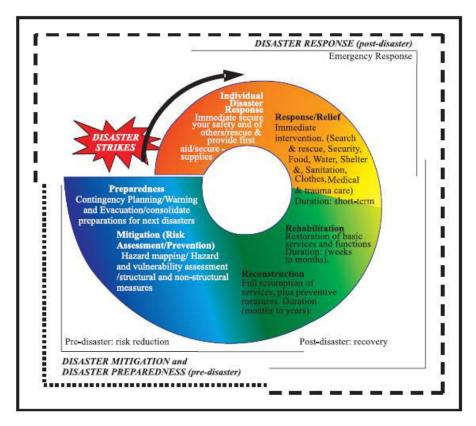


Fig: 4.11: Disaster management cycle, Source: Prepared by Author

4.4 SUMMARY

After reading this chapter about natural hazard now you must have good understanding about the concept of Natural hazards and disaster risk management. You have also learned that hazards are very destructive in nature which affects the normal functioning of our society. Entire system gets affected due to its impact and it also leads to large scale damage to life, property and peoples livelihood. Natural disasters have impacted India since time immemorial. Flood disasters cause damage in thousands of hectares every year. In the sates like Bihar, Uttar Pradesh, West Bengal are most flood prone areas in northern India. Similarly the recants flood events in Chennai, Patna and Mumbai shows another picture of flood disaster. Flash floods due to cloud burst caused huge damage in the mountainous state Uttarakhand. Draught conditions due to monsoon failure and depletion of water level has impacted farmer communities in Bundelkhand and Vidarbha region of India. Earthquake in India has also caused similar kind of damage previously. Super-cyclone in Odisha is considered one of the most destructive disasters that have ever taken palace in India. Therefore, vulnerability and risk management becomes a necessary aspect for reducing impact of hazards on structure and society, peoples life and livelihoods. In order to better preparedness and mitigation coordination among concerned agencies and various stakeholders involved needs to contribute in order to address increasing hazards and risks in a planned and systematic manner. It will further strengthen the communities and by enabling their coping capacities an making them resilient from the impacts of various kind of natural and anthropogenic hazards.

4.5 GLOSSARY

Capacity: It is the overall strength of a community to prevent, cope with or withstand or recover from a hazard.

Hazard: It is dangerous natural or anthropogenic event or phenomenon which has a potential to cause large scale damage to life, property structure or a society.

Mitigation: In simple words it is way to minimize the adverse impact of disaster.

Preparedness: Preparedness includes the planning for the response of a disaster. It includes preparedness plans, warning systems to reduce the destruction and loss of life and property from a potential disaster.

Risk: It is the probability and estimation of a damage which may be caused by any hazards and its negative consequences on a given period of time.

Vulnerability: It is the degree to which any area, services or structures are likely to be affected from a potential hazard.

4.6 ANSWER TO CHECK YOUR PROGRESS

1.	Landslides generally occur in;							
	a) Desert areas	b) Hilly areas	c) Forest areas	d) Tundra areas				
2.	. The word 'Tsunami' has been derived from							
	a) German wordb) Chinese word c) Japanese wordd) Tamil word							
3.	. Tornadoes and Hurricanes generally occur in							
	a) U.S.A	b) China	c) Bangladesh	d) India				
4.	Disaster management includes;							
	a) Mitigation	b) Reconstruction	n c) Rehabilitation d)	All of the above				

5. The instrument which records earthquake waves is called as;

- a) Climograph b) Seismograph c) Hythergraph d) None
- 6. Vulnerability analysis comes in which part of the disaster management cycle?

a)	Mitigation	b)	Preparedno	ess	c) Response	d) Recovery
b)						
Answers:	1 (b)	2 (c)	3 (a)	3 (d)	5 (b)	6 (a)

4.7 REFERENCES

Aroline Brassard, D. W. (2015). *Natural Disaster Management in the Asia-Pacific* (1 ed.). Japan: Springer.

Government of India (2008). *Vulnerability Atlas of India*. New Delhi: Materials & Technology Promotion Council, Ministry of Urban Development.

Parmeshwar Udmale, Y. I. (2014). *Farmers' perception of drought impacts, local adaptation and administrative mitigation measures in Maharashtra State, India* (Vol. 10). International Journal of Disaster Risk Reduction.

Samuel Rufat, E. T. (2015). Social vulnerability to floods: Review of case studies and implications for measurement (Vol. 4). International Journal of Disaster Risk Reduction.

Stoltman, J. (2004). *International Perspectives on Natural Disasters*. Dordrecht: Kluwer Academic Publications.

Surya, P. (2019). *Landslide Preparedness Guidelines for Safety of Buildings on slopes*. New Delhi: National Institute of Disaster Management, Ministry of Home affairs, governmet of india.

4.8 TERMINAL AND MODEL QUESTIONS

- 1. What do you mean by the term hazard?
- 2. Discuss different types of hazard in detail.
- 3. Differentiate between natural and human induced hazards.
- 4. Discus about the concepts of Hazard, Secondary hazard and multiple hazards.
- 5. What you understand by disaster risk management and disaster management cycle?
- 6. Distinguish between preparedness and mitigation.

BLOCK-2 SPATIAL DISTRIBUTION OF RESOURCES

UNIT 5 - GLOBAL AND INDIAN SCENARIO; HISTORICAL BACKGROUND

- 5.1 OBJECTIVES
- 5.2 INTRODUCTION
- 5.3 GLOBAL AND INDIAN SCENARIO; HISTORICAL BACKGROUND
- 5.4 SUMMARY
- 5.5 GLOSSARY
- 5.6 ANSWER TO CHECK YOUR PROGRESS
- 5.7 REFERENCES
- 5.8 TERMINAL QUESTIONS

5.1 OBJECTIVES

After reading this unit the students will able to understand the following:

- 1. Definition of resources.
- 2. Understanding the background of Global and Indian resources.
- 3. Distribution of resources in India.
- 4. Uneven distribution of resources and its consequence.

5.2 INTRODUCTION

Natural resources are the backbone of any nation's development and progress. They provide the necessary raw materials and energy sources that fuel various industries and support the overall well-being of a nation. When it comes to the global scenario, natural resources play a crucial role in shaping the economic, political, and social dynamics among nations. Similarly, in the Indian context, natural resources hold immense importance, contributing to the growth and development of different sectors in the country. In this unit we will be studying about the scenario of resources globally and in India and its historical background. Resources are distributed unevenly all over the world. The variation in distribution of these resources leads to the enhancement of trade among different countries so that they fulfill their demand of the resource that is unavailable to them. Countries like Saudi Arabia, Russia, and the United States are examples of nations heavily dependent on their natural resources, particularly oil. They possess significant oil reserves, which not only contributes to their economic prosperity but also affects global energy security and prices. The control and influence over such resources have even led to geopolitical tensions and conflicts among nations.

In contrast, there are countries that face resource scarcity, struggling to meet their domestic requirements. These nations often become dependent on imports, making them vulnerable to price fluctuations and supply disruptions. Such resource-poor countries may experience economic setbacks, leading to social unrest and instability.

5.3 GLOBAL AND INDIAN SCENARIO; HISTORICAL BACKGROUND

Historical Background

Until the advancement of technology, land was typically more unexplored in terms of resources. Land before the advancement of science and technology produced less and the manual work took the charge. Humans have relied on various natural resources like water, land, minerals, forests, and more for their survival, development, and progress. These resources played crucial roles in shaping civilizations, economies, and societies. From early agricultural practices to the Industrial Revolution, the utilization and exploitation of natural resources have had profound impacts on human history. Over time, societies have learned to manage and sometimes overexploit these resources, leading to environmental challenges and the need for sustainable practices. Throughout history, the distribution of resources has been influenced by a variety of factors, including geography, technology, trade, and political power. Early human societies often settled near water sources and fertile land, enabling agriculture and the growth of civilizations. The development of trade routes, such as the Silk Road, facilitated the exchange of goods and resources between regions.

The historical development of resources is a complex and multifaceted journey that has shaped human societies over millennia. Here's a concise overview:

- 1. Hunter-Gatherer Era: In ancient times, humans relied on hunting, fishing, and gathering for survival. Natural resources like animals, plants, and water were essential for sustenance.
- Agricultural Revolution: The transition to agriculture marked a significant shift. Access to fertile land and water sources became crucial for settled communities. Domestication of plants and animals led to surplus food production and population growth.
- 3. Industrial Revolution: The use of machinery, powered by coal and later oil, revolutionized manufacturing and transportation. Access to these energy resources spurred urbanization and transformed economies.
- 4. Mineral Extraction: The discovery of valuable minerals, such as gold, silver, and coal, led to resource-driven exploration, colonization, and conflicts.

- 5. Technological Advancements: The 20th century saw advancements in technology, leading to increased demand for rare metals and minerals used in electronics and infrastructure.
- 6. Oil and Energy Dependency: The 20th century also marked a heavy reliance on oil for energy, driving geopolitical dynamics and conflicts in oil-rich regions.
- Environmental Concerns: Growing awareness of environmental impact led to shifts in resource development. Renewable resources like solar, wind, and hydroelectric power gained importance.
- Globalization: Modern resource development and distribution are highly globalized, with supply chains spanning the globe. Trade agreements and geopolitical considerations influence resource access and utilization.

Colonialism and imperialism played significant roles in resource distribution as powerful nations exploited colonies for their valuable resources. The Industrial Revolution further altered the distribution landscape, with the rise of manufacturing centers and the need for raw materials. Industrialization has had a profound and complex impact on natural resources:

- 1. Resource Extraction: Industrialization led to increased demand for raw materials like minerals, metals, and fossil fuels, resulting in intensified mining, drilling, and deforestation.
- 2. Environmental Impact: Rampant resource extraction during industrialization often caused environmental degradation, including deforestation, air and water pollution, and habitat destruction.
- 3. Innovation: Industrialization spurred technological advancements that improved resource extraction and processing methods, making it possible to access previously inaccessible resources.
- 4. Urbanization: Industrialization led to rapid urban growth, necessitating resourceintensive infrastructure and construction materials.
- 5. Energy Demand: The industrial revolution drove a surge in energy consumption, primarily from coal and later oil, impacting natural resources and contributing to air pollution and greenhouse gas emissions.
- 6. Transportation: The development of transportation systems like railways and ships increased the movement of resources, both domestically and globally.

- 7. Agriculture: Industrialization introduced mechanized agriculture, relying on synthetic fertilizers and pesticides, impacting soil quality and water resources.
- 8. Waste Generation: Industrialization led to increased waste production, including hazardous materials, further stressing ecosystems.
- 9. Conservation Awareness: The negative impacts of industrialization raised awareness about conservation, leading to the establishment of protected areas and environmental regulations.
- 10. Sustainable Practices: Over time, industrialized societies recognized the need for sustainable resource management, resulting in efforts to reduce pollution, conserve resources, and shift towards renewable energy.

In essence, industrialization has greatly shaped the utilization and management of natural resources, contributing to both human progress and environmental challenges. Balancing economic development with sustainable practices remains a crucial consideration in resource management. Industrialization played a very significant role in the historical structuring of the resource distribution and exploitation. Rightly said it also shaped the management of natural resources not just in the western world but globally.

In the modern era, globalization has transformed the distribution of resources, enabling goods to move across borders more easily. However, this has also led to debates about fairness, equity, and the environmental impact of resource extraction and consumption. As societies have become more interconnected, efforts have been made to address resource disparities and promote sustainable management.

Distribution of Resources

Resource distribution refers to the spatial arrangement of resources. This shows that some region in the world have rich stock of resources and other tend to be poor. The spatial distribution of resource usually decides the country's economic structure. The western countries and the European nations are endowed with rich natural resources and technology that helps them to appraise the elements to turn them into resources. Similarly, the African countries have rich natural resources but lack in knowledge and technology that can allow them to use these natural resources for their development. The uneven distribution of resources globally and nationally creates a lot of disparity in the economic and social status of the nations. Resources are often the result of the past geological and atmospheric activity. It is because of these processes why the resources are located where they are right now. For example; the Gondwana deposit of India was a part of Gondwana land and therefore, is the oldest rock present in the country and is rich in ferrous and non ferrous minerals. These rocks are also a rich source to energy resources. Another good example is the oil reserves of Middle East region.

Distribution of resources is a feature that is dependent on a lot of factors. In the following section we would be learning the factors responsible for the distribution of natural resources on space.

- Geological Processes: Earth's geological history affects the distribution of minerals, metals, and fossil fuels. Plate tectonics, volcanic activity, and sedimentation impact the concentration and location of these resources.
- Climate and Weathering: Climate determines the distribution of vegetation, freshwater sources, and agricultural potential. Weathering processes affect soil fertility and mineral deposits.
- 3. Topography: Landforms such as mountains, valleys, and coastal areas influence the availability of resources like minerals, water, and agricultural land.
- 4. Biological Factors: Biodiversity and ecosystems determine the presence of flora and fauna resources, which can impact agriculture, forestry, and pharmaceutical industries.
- 5. Historical Factors: Colonialism, imperialism, and historical trade routes have shaped the distribution of resources through conquest, exploration, and trade relationships.
- 6. Technological Advancements: Advances in technology have enabled the extraction and utilization of previously inaccessible or uneconomical resources.
- 7. Political and Economic Factors: Government policies, property rights, and market forces impact resource distribution. Political stability can determine investment in resource-rich regions.
- 8. Cultural and Social Factors: Cultural practices and traditions can influence resource use patterns, affecting things like fishing, hunting, and land management.
- 9. Transportation and Infrastructure: Access to resources is influenced by the presence of transportation networks like roads, railways, and ports.
- 10. Globalization and Trade: International trade can redistribute resources globally based on demand and supply dynamics.

- 11. Environmental Concerns: Conservation efforts and environmental regulations can influence the exploitation and distribution of resources.
- 12. Human Migration: Movement of people leads to the diffusion of resource use patterns and knowledge about their extraction and utilization.

Global Distribution of Resources

The global distribution of resources varies widely based on geographic, geological, climatic, and historical factors. Here's an overview of key resources and their distribution:

1. Fossil Fuels/Energy resource distribution

- Oil: Concentrated in the Middle East (Saudi Arabia, Iraq, Iran), Russia, Venezuela, and offshore regions.
- Coal: Abundant in China, the United States, India, Australia, and Russia.
- Natural Gas: Found in Russia, Iran, Qatar, the United States, and Canada.

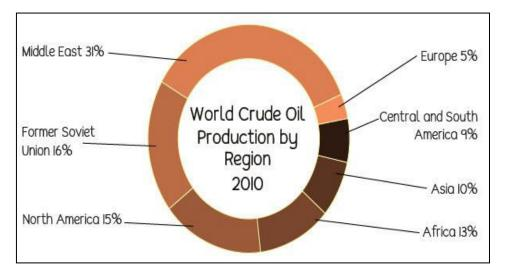


Figure 5.1: share of crude oil over the world by continents.

Source: https://eschooltoday.com/learn/distribution-of-natural-resources/

2. Mineral resources distribution

- Iron Ore: Major deposits in Australia, Brazil, China, India, and Russia.
- Copper: Significant reserves in Chile, Peru, China, the United States, and Australia.
- Gold: Main producers include China, Australia, Russia, the United States, and Canada.
- Aluminum: Bauxite reserves are in Australia, Guinea, Brazil, China, and India.

3. Agricultural Resources

• Wheat: Main producers are China, India, Russia, the United States, and Canada.

- Rice: Grown extensively in China, India, Indonesia, Bangladesh, and Vietnam.
- Corn (Maize): Major producers include the United States, China, Brazil, and Argentina.
- Coffee: Primarily cultivated in Brazil, Vietnam, Colombia, Indonesia, and Ethiopia.

4. Freshwater resource

- Largest renewable freshwater resources are found in Brazil, Russia, Canada, Indonesia, and China.
- Water scarcity is an issue in arid and densely populated regions.

5. Forest resources

- Largest forested areas are in Russia, Brazil, Canada, the United States, and China.
- Deforestation and conservation efforts are significant concerns.

Ranking	Country	Forest area (%)
1.	Russian Federation	20
2.	Brazil	12
3.	Canada	9
4.	United States of America	8
5.	China	5
6.	Australia	3
7.	Democratic Republic of the Congo	3
8.	Indonesia	2
9.	Peru	2
10.	India	2

Table 5.1: World's top ten countries by forest area (In Percentage)¹

6. Renewable Energy resources

- Solar and Wind Energy: Distributed globally, with high potential in sunny and windy regions.
- Hydropower: Utilized in countries with abundant water resources, like China, Brazil, and the United States.

7. Pharmaceutical Resources

• Biodiversity-rich areas like tropical rainforests (Amazon, Congo) have diverse medicinal plant species.

¹ Anonymous. Global forest resource assessment-Key findings, 2020, 1-3.

8. Fisheries

• Major fishing nations include China, Indonesia, India, Vietnam, and the United States.

9. Tourism and Recreation

• Countries with diverse landscapes and ecosystems attract significant tourism, contributing to their economies. In this context France, Mexico, the US, Italy, Spain, Hungary, China, Croatia, Turkey, and Denmark became the most visited countries in the world for the year 2023.

Resource distribution can influence geopolitics, trade relationships, and environmental management. Global cooperation and sustainable practices are essential to ensure equitable access and minimize negative impacts. The way society uses natural resources today will determine the course of environmental impacts, human well-being and the prosperity of national and global economies, as well as our success in achieving international commitments.

Historical Background: India

India's history is deeply intertwined with its rich and varied resources. Like the global domination, resources in India are also unevenly distributed and the pattern of population in the country strongly follows that. Throughout the centuries, these resources have played a pivotal role in shaping the country's economy, culture, and society. Not just this, the resources have greatly shaped one of the most ancient civilization of the world i.e. Indus Valley Civilization.

- Agricultural Resources: India's fertile lands have supported agriculture for millennia. Ancient civilizations like the Indus Valley Civilization (circa 3300–1300 BCE) relied heavily on agriculture, cultivating crops like wheat, barley, and cotton. The Green Revolution in the mid-20th century brought modern agricultural practices like HYV seeds, Chemical fertilizers, high-tech Machines which increased food production.
- 2. Minerals and Metals: India has a long history of mining and metallurgy. The Indus Valley Civilization had a thriving metallurgical industry, producing copper, bronze, and gold artifacts. The country's mineral wealth attracted foreign powers, with various empires exploiting resources for trade and wealth.

- **3. Spices and Trade:** India's spices, such as pepper, cardamom, and cinnamon, were highly sought after by ancient traders. The spice trade was a significant driver of maritime routes and played a pivotal role in shaping global connections.
- 4. Textiles: India has been renowned for its textiles since ancient times. The production of fine textiles, including cotton and silk, contributed to its economic prosperity and cultural influence. The British colonial period witnessed the exploitation of India's textile resources, leading to significant socio-economic changes.
- **5. Timber and Forest Resources:** India's vast forests have provided timber, fuel, and other resources for construction and daily life. Historically, forest management was practiced by various kingdoms to ensure sustainable use.
- 6. Water Resources: The Indus and Ganges river systems have supported agricultural and urban development for centuries. Ancient irrigation systems, such as those of the Mauryan and Mughal empires, enabled efficient water use.
- **7. Biodiversity:** India's diverse flora and fauna have influenced cultural practices, traditional medicine, and ecological balance. Sacred groves and wildlife sanctuaries have preserved biodiversity in various regions.
- 8. Colonial Exploitation: The colonial period saw intense resource extraction by European powers, impacting India's economy and society. The British Raj exploited India's resources, leading to famines, economic disparities, and loss of control over vital industries.
- **9.** Modern Industrialization: Post-independence, India focused on industrialization and resource development. The nationalization of industries and the establishment of public sector enterprises aimed to harness resources for economic growth and self-reliance.

Throughout history, India's resources have played a pivotal role in shaping its trajectory. From ancient civilizations to modern industrialization, these resources have influenced India's culture, economy, and interactions with the global community.

Distribution of resources in India

Resources in India are distributed unevenly across its vast and diverse landscape. We shall now discuss distribution of some key resources.

1. Minerals and Metals

• Iron Ore: Major reserves in states like Odisha, Chhattisgarh, and Jharkhand.

- Coal: Abundant reserves in Jharkhand, Chhattisgarh, Odisha, and West Bengal.
- Bauxite: Found in states like Odisha, Gujarat, and Maharashtra.
- Copper: Concentrated in states like Rajasthan, Jharkhand, and Madhya Pradesh.

2. Agricultural Resources

- Grains: Wheat-producing states include Punjab, Haryana, and Uttar Pradesh; riceproducing states include West Bengal, Uttar Pradesh, and Punjab.
- Sugarcane: Mainly cultivated in states like Uttar Pradesh, Maharashtra, and Karnataka.
- Cotton: Grown in Maharashtra, Gujarat, and Telangana.

3. Energy Resources

- Renewable Energy: States like Rajasthan, Gujarat, and Tamil Nadu are leaders in solar and wind energy production.
- Hydroelectric Power: Himachal Pradesh, Uttarakhand, and Arunachal Pradesh have significant hydroelectric potential.

4. Biodiversity and Forest Resources

- Western Ghats and Eastern Himalayas are biodiversity hotspots.
- Forest cover varies across states, with Madhya Pradesh, Arunachal Pradesh, and Chhattisgarh having substantial forested areas.

5. Water Resources

• Major rivers like the Ganges, Yamuna, Brahmaputra, and Godavari flow through multiple states, providing water resources for irrigation and drinking. India has a network of more than 200 rivers in the country besides these major rivers.

6. Industrialization and Urbanization

- Industrialized states include Maharashtra, Gujarat, Tamil Nadu, and Karnataka.
- Urbanization is concentrated in states with major cities like Maharashtra (Mumbai), Delhi, and West Bengal (Kolkata).

7. Cultural and Historical Resources

• Historical sites and cultural heritage are spread across the country, with notable examples in states like Rajasthan, Uttar Pradesh, and Tamil Nadu. Besides that the spiritual base of our country attracts a lot of tourists from abroad.

Consequences of Uneven Resource Distribution

Having a resource base is an advantage for any nation but the uneven distribution of resources can lead to socio-economic and political imbalances. For example: social inequality, economic disparities and even conflicts. It often results in limited access to education, healthcare and opportunities, widening the gap between the privileged and marginalized. This often leads to political unrest as well. Let us discuss some significant consequences of uneven distribution of resources.

1. Human Settlement and population: Human settlement patterns are greatly influenced by the availability of resources such as water, fertile land, minerals, and energy sources. Historically, civilizations have developed near water bodies for drinking, irrigation, and transportation. Rich agricultural land has attracted settlements, while access to minerals and energy has driven industrialization and urbanization. Resource availability also impacts trade routes and cultural interactions, shaping the growth and distribution of settlements over time.

2. Economic Activities: Resources significantly impact economic activities. Natural resources like oil, minerals, and agricultural land can drive industries such as energy, mining, and agriculture. Access to waterways and ports facilitates trade and transportation. Human resources, including skilled labor and a well-educated workforce, influence sectors like technology and services. Additionally, scarcity of certain resources can lead to innovation and the development of alternative solutions, driving economic shifts and new industries.

3. Trade: Resources play a crucial role in shaping international trade. Countries with abundant natural resources often export them to earn revenue, while those with specialized skills might focus on services or high-tech goods. Comparative advantage, where countries specialize in producing what they're most efficient at, guides trade patterns. Resource-rich nations can exchange their surplus for goods they lack. Trade agreements, tariffs, and transportation infrastructure also impact how resources flow between countries, influencing global trade dynamics and economic relationships.

4. Conquest, Conflict and wars: Many historical conquests and conflicts have originated from the desire to control valuable resources. The quest for land, minerals, agricultural land, and strategic locations has driven nations to engage in wars and conquests throughout history. For example, the colonization of the Americas was driven by the desire for gold, silver, and

other resources. Modern conflicts in regions with oil reserves highlight how control over valuable resources can lead to geopolitical tensions and power struggles.

5.4 SUMMARY

In the paragraphs earlier we studied about the distribution of resources, its historical development and background throughout the globe and India. Our society has progressed from hunter gatherer to a modernized and mechanized society and has seen various developments. Simultaneously we are also facing the ill effects of reckless development and over exploitation of resources. Some countries in this platform has overshadowed the poor and under developing countries with their resource base and advanced technologies. There are instances of powerful and developed countries using and misusing the resources of these poor economies by purchasing them in worthless prices which creates the situation of political unrest. Uneven distribution of resources has multiple good and bad consequences like human migration, unemployment in some region and employment in others, trade and commerce, climate change and environmental degradation.

5.5 GLOSSARY

Environmental Degradation: The deterioration of the environment through depletion of resources such as air, water and soil; the destruction of ecosystems and the extinction of wildlife.

Globalisation: Globalization is a term used to describe how trade and technology have made the world into a more connected and interdependent place (National Geographic Society).

Political Unrest: A political situation in which people protest through demonstrating violent behavior.

Regional Disparity: Unequal distribution of economic opportunities and resources across different regions within a country.

5.6 ANSWERS TO CHECK YOUR PROGRESS

1. What are the causes of regional disparity in the world?

2. Name few oil producing regions and countries in the world.

5.7 REFERENCES

Daniel Hausmann, Nicolas Perreaux. *Resources. A Historical and Conceptual History*. Schwächediskurse und Ressourcenregime, 2018. ffhalshs-02467752f

Hussain, Majid. 2018. Geography of India. Rawat Publication. New Delhi

Oberle, Bruno and Clement, Jessica .2019. Global Resource Outlook. United Nations

Rekha, W. G. (2021). *Rural Management Natural Resource Management*. Hyderabad: MGNCRE.

Resource Distribution and its Consequences. (2019). Retrieved 07 31, 2023, from Thought Co.: https://www.thoughtco.com/resource-distribution-and-its-consequences-1435758#:~:text=Resource%20distribution%20refers%20to%20the,desire%20and%20p oor%20in%20others

Zobler, L. (1962). Economic Geography. Taylor and Francis.

https://education.nationalgeographic.org/resource/distribution-resources/

5.8 TERMINAL QUESTIONS

- 1. What are the factors that influence the distribution of resources?
- 2. Critically analyze the historical development of resources across the world.
- 3. Explain the distribution of resources in India.
- 4. Briefly explain the consequences of uneven distribution of resources.

UNIT-6 RESOURCES EXPLOITATION, UTILIZATION VS EXPLOITATION

- 6.1 OBJECTIVES
- 6.2 INTRODUCTION
- 6.3 RESOURCES EXPLOITATION, UTILIZATION VS EXPLOITATION
- 6.4 SUMMARY
- 6.5 GLOSSARY
- 6.6 ANSWER TO CHECK YOUR PROGRESS
- 6.7 REFERENCES
- 6.8 TERMINAL QUESTIONS

6.1 OBJECTIVES

After reading this unit you will be able to understand the following:

- 1. Definition of Resources.
- 2. Exploitation of resources.
- 3. Concept of resource utilization; and
- 4. Gaining knowledge on Resource status and utilization.

6.2 INTRODUCTION

All of us are well aware of the fact that the diversity of Indian terrain has endowed our country with various natural resources. These resources have great economic value for the country and its development. The distribution of resources is greatly uneven like the world resource base; some regions are relatively blessed in context of resources. For a country like India, with a huge population, the utilization or resources, exploitation and over exploitation is a matter of concern. Currently at the global level, utilization of resources and its exploitation is a prime concern. In order to understand and overcome this situation, the concept of sustainable development is adopted where the development is forwarded keeping in mind the use by future generation and to keep a balance between the development and resource utilization. Therefore in this unit we shall be discussing the resource distribution, its utilization and exploitation through times.

6.3 RESOURCES EXPLOITATION, UTILIZATION VS EXPLOITATION

According to the Oxford dictionary of Geography, Resources can be defined as "An available supply of something that is valued because it can be used for a particular purpose, usually to satisfy particular human wants or desires." Resources are available to humans in abundance in the nature and our surroundings for example air, soil, water, sunlight, plants, animals and fossil fuels. These elements originate in nature and are transformed into resources by the appraisal using knowledge and technological interventions of human beings. Therefore it is said "Resources are not, they become".

Therefore, any element can be declared a resource if it fulfills the following three conditions:

- a) knowledge
- b) technical skills, and
- c) demand for the material and services produced.

This can be easily explained with an example here. The availability of wind is natural and is abundantly present in our atmosphere, but without the ability and knowledge of human being the wind could not have been used as a power resource. That being the case, any element needs to attain these conditions to be designated as a resource.

Classification of Resources

Resources can be classified based on different factors. Some of the important factors are distribution, origin, actual, potential and stock resources and exhaustibility.

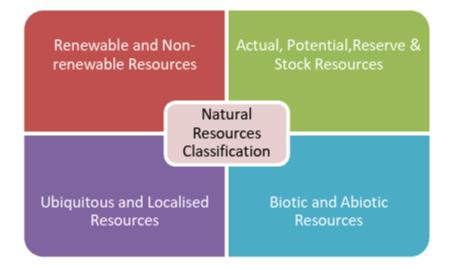


Figure 6.1: Classification of resources

1. Classification based on distribution: Based on the distribution of resources the resources can be classified in Ubiquitous and localized resources. Ubiquitous are the resources which are natural and are distributed all over the world for example land, water and air whereas on the other hand localized are the natural resources which are found only in specific places and are localized in nature, the best example of localized resource are petroleum, iron, gold etc.

2. **Classification based on origin:** On the basis or origin resources can be broadly classified into Biotic and abiotic. Biotic resource includes all the living beings in the ecosystem like flora and

fauna and human beings. Abiotic resources include all the non-living/physical resource elements like air, water, rock etc.

3. Classification based on exhaustibility: Here the resources are divided in two categories i.e., Renewable and non-renewable resources. Renewable resources are those resources which can be renewed or inexhaustible. Non-renewable resources are the ones that cannot be renewed or once they exhaust it takes million years for them to reproduce. Some of the examples of renewable and non renewable resources are sunlight, wind etc and minerals and fossil fuels respectively.

4. Classification based on Actual, Potential, Reserve & Stock Resources: Another way of classifying resources is based on their current status i.e. actual, potential, reserve and stock resources. Resources that are known to us, are being used, their quality and quantity is known are called Actual resources. Potential resources are also known to us and the regions that have the potential of those resources but these resources are not in use as of now but could be brought under use in the future. Reserve resources are kept intact to be used by the future generation with more advanced technology and knowledge. Stock resources can be well defined as resources which exist but we lack sufficient technology to utilize or extract them.

Resources Exploitation

With the advancement of human civilization, exploitation of resources has been a global concern. As a matter of fact the declining health of the earth's surrounding is inversely proportional to the ever increasing population. The increase in population leads to increased demand of resources and therefore, resulting in exploitation and over exploitation of resources. Resources are important for human survival and also to run the economy but if these resources are used faster than their regeneration, which is exactly the case currently, soon these important assets will be exhausted. In the following section we would be discussing different natural resources and their pattern of exploitation.

1. Land as a resource: Land is an important resource as it supports different life forms on earth and also helps in the development of natural vegetation and agriculture. The distribution of landmass over the globe is magnificent but highly uneven terrain. Therefore the available landmass ought to be used carefully, keeping in mind the increasing population and its demands from the land. Land has been under human use ever since their evolution without any

management planning. Agricultural activities, construction/developmental activities and ill land use planning have also added to the sharp incline in land degradation. The ill land use planning has gained ground in the past few decades in our country. With the rising population the fertile agricultural land has been transformed into urban settlement and industrialized areas. Land use changes in India have undergone massive transformation over the years and it can be broadly categorized in the following three categories:

- a) With increasing population and economy the demand for land increases and the marginal land available is used as per the growing needs.
- b) For a developing economy like India the land use undergoes a change from primary to secondary and tertiary sector. Usually the urban agricultural fringe is used for settlement and industrial purposes. Hence, the concrete forests results in more runoff and urban flooding.
- c) The third and the final category is the pressure on land. Though the agricultural area reduces but the demand for agricultural produce does not reduces.

All these changes bring a lot of disturbance to the existing ecosystem and its functioning.

2. Soil as a resource: Soil provides important ecosystem service as it forms the basis of growth of plans, vegetation, and agriculture and also supports many life forms on it. It does not only produce food but also absorbs water for evapotranspiration that helps in plant and fibre growth. Soil also supports the percolation of water through it which replenishes the ground water.

There are many factors that lead to the development of soil like parent rock, relief, vegetation, climate and time. But with the changing times, changing landuse pattern and agricultural techniques, soil has also seen degradation in terms of soil erosion, infertility and productivity. However, soil erosion is a natural process but it is accelerated by human actions as well. Deforestation, over grazing, mining and road cutting has added to the factor of soil creeping, erosion and landslides respectively. Soil erosion removes the top layer of the soil which helps in agricultural growth and productivity and this also results in economic loss. The advanced agricultural technique not only uses the modern mechanized tools but also chemical fertilizers and manures. The splash of water which causes top soil removal takes this soluble chemical fertilizers and nutrients to the sea and end water bodies leading to the deaths of aquatic animals and aquatic ecosystem. Soil erosion not only disturbs the ecosystem of water bodies but

also cuts through the clayey soil and develops deep gullies. These landmasses become unfit for cultivation and are termed as badlands and ravines. A very good example of bad land is Chambal basin of Madhya Pradesh.

The health of the soil is a global concern for the farmer's community and economies that has agriculture as their mainstay. Soil has its own ecosystem and provides multiple services for the smooth functioning of our surrounding.

3. Forest and wildlife resources: Forest is a major natural resource that not only provides us the fresh air but also helps to regulate the ecosystem with its production. Forests are home to many wild flora and fauna and most definitely some massive carbon sinks. The living parts of a forest include trees, shrubs, vines, grasses and other herbaceous (non-woody) plants, mosses, algae, fungi, insects, mammals, birds, reptiles, amphibians, and microorganisms living on the plants and animals and in the soil (Rafique et.al. 2022).

Ranking	Country	Forest area (%)
1.	Russian Federation	20
2.	Brazil	12
3.	Canada	9
4.	United States of America	8
5.	China	5
6.	Australia	3
7.	Democratic Republic of the Congo	3
8.	Indonesia	2
9.	Peru	2
10.	India	2

Table 6.1: World's top ten countries by forest area (In Percentage)¹

Forests in India are kept in Union list and therefore any policy and regulation made related to forests are to be passed by the central government. Therefore, any change or projected transformation on forest area has to be prior approved by the central government. India is one amongst 12 biodiversity nations in the world recognized by United Nations because of its rich

¹ Anonymous. Global forest resource assessment-Key findings, 2020, 1-3.

biodiversity. The diversity is largely because of the multiplicity in the physical setup of the country. Keeping in view the aspect of diversity, the forest and wildlife resources has seen a sharp decline in its coverage and health. The constant incidents of forest fires have resulted in the extinction of many flora and fauna. According to the Forest Survey of India, about 50% of the forest area in the country is fire prone and about 6% is prone to severe fire annually.

4. Forest fire Uttarakhand 2016: Forest fire is considered a major source of forest degradation in India. According to the forest survey of India, about 50% forest area is prone to fire and out of which 6% is sensitive to very severe wild fires annually. Uttarakhand in particular has faced wild fires. Forest fires here commonly occur in pre monsoon and late winters as a result of lack in moisture and humidity. In Uttarakhand State approx. 16.36% of forest area (between 1000 and 1800 m asl) is occupied by Chir Pine forests. This altitudinal zone is considered as the fire prone zone as well as its adjoining zone with Sal (Shorea robusta) forests towards lower altitudes (Singh et al. 2016). In Uttarakhand during summer 2016 (till 5 June 2016) a total of 1327 Forest fire incidents took place with total area affected was 4423 ha (Negi, 2019).

Together these incidents have greatly degraded the forest resource and its ecosystem services have also reduced over the years which can also be seen in the discharge of springs lately.




Figure 6.2: Resource Degradation

5. Water as a resource: Water is an important resource for all life forms on earth. Although the earth is covered with 70 percent water still there are places which suffer from acute water shortage. Only 2.5 percent water is fit for drinking or is fresh water. The availability of fresh water is from rivers, groundwater and glaciers. All these sources are renewed through hydrological cycle. Of late there have been many places in the world that are facing acute water shortage because of over exploitation of their groundwater sources. You all must have come across the news of Several African countries facing water crisis. Water has not only been a matter of concern but also a very main issue of dispute in geopolitics.

India is an agrarian country and is highly dependent on rainfall for water and irrigation. There are states which have well developed irrigation system like Punjab, Haryana and western Uttar Pradesh simultaneously there are also states that entirely wait for the timely arrival of monsoon to fetch their fields. The availability of water is highly variable. The presence of Himalayas on the north also feeds our rivers but Himalayas being the third pole of the world helps more than 3 billion population of south Asia to satisfy its fresh water needs. Over the years the mountainous urban centers have faced acute water crisis in pre monsoon season.

6. Mineral and Energy Resources: Mineral and energy makes up the backbone of any economy. As is mentioned in the beginning there are localized resources which exists in local and regional scale and are unevenly distributed.

Minerals and energy in India have been accumulated in the peninsular region. The Gondwana deposit of this landmass makes it a hub of minerals and energy resources. This piece of land is oldest rock found in India. States like Bihar, Chhattisgarh, Jharkhand, West Bengal, Orissa, Andhra Pradesh, Telangana, Karnataka, and Tamilnadu excels in some this resource deposits. This region also forms the root of India's economic development. Peninsular region consists of both metallic and non metallic minerals, ferrous and non ferrous and Energy resources. These resources are non renewable and their potential has been estimated. Their exploitation and continuous extraction is a matter of great concern for the country because if they exhaust it will take million year to renew them. The pace of industrial growth in India took off post Independence and as a matter of fact the then conditions did not allow us to cater such a huge population. Agriculture could not have been possibly the only way to cater such a huge population and hence the exploitation of our mineral and energy resources started. Over the years

the extraction of minerals and mining for energy resources has gained pace. If we continue to extract in the same pace we would leave no trace of such resources for the future generation.

Especially talking about the energy resources, the energy requirement of India is still fulfilled by thermal energy using coal. The growing consumption of petroleum, LPG and its rising prices forces us to import more as we lack in the crude oil reserve. If the demand of such resources tends to hike the same way we surely need to start using the renewable sources of energy for our day to day needs. Exploitation of energy resources also causes serious environmental problems, for example mine fires, burning of coal, oil spilling over the water bodies. They posses great threat to the environment. Therefore, there is an urgent need to use renewable energy sources like solar, wind, tide, biomass, etc. India is fortunate to have an abundance of sunlight, water, wind and biomass.

Resource Utilization

So far we have learned that the natural resources are very important for our economic growth and developmental structure. As a developing country India gained its pace of industrial growth post independence and especially after 1970s. Late advancement to Industrial activities was followed by quicker pace of resource extraction and exploitation to meet the demand of world's second largest population. The exploitation of resources brings decline in the stock of natural resources which directly affects the poor as they directly depend upon natural resources for their livelihood.

Resource utilization is an important part in terms of understanding resource management. In the earlier section we studied about the type of natural resources where non renewable resources explain type of exhaustible resources. In order to save these resources from getting exhausted their judicious utilisation is clearly very important but the question arises as to how maintain balance between resource base and its utilisation so that it remains for the generations to come. The answer to that question is **Sustainable development**. Sustainable Development *'meets the needs of the present without compromising the ability of future generations to meet their own needs'*. Article 9 of the UN declaration of Human Rights (1948-66) states that all individual should promote sustainable development and sustainable way of life to assure dignity, freedom, security and justice for all the people. The need for sustainable development is evident from the following global statistics:

- 1. There will be 2 billion more people on the planet over the next quarter of a century, nearly two-thirds of the world's population living in water-scarce or water-stressed areas by 2025.
- 2. Food production needs to double over the next 40 years at a time when almost 23 percent of the world's agricultural land has been degraded.
- 3. Almost 12 million hectares of forest are lost each year; there has been overexploitation and decline of more than 60 percent of the world's marine fisheries.
- 4. Small island nations are threatened with annihilation from rising sea levels due to climate change.

On the 1st of August, the world hit Earth Overshoot Day; this was the moment where we utilized more resources than what we can recover in one year. According to Global Footprint Network, a not-for-profit organization, that calculates how the world's natural resources are managed, "In the first seven months of the year 2018 we devoured a whole year's worth of resources, such as consumption of water for producing food to clothes". The way we are utilizing the global resources, the day is not far where we will have to starve for life. The advancement of technology and exploitation process of resources also puts a great harm to the environment which is now seen prominently in and around us and our surroundings. Whether it's Glaciers, rivers, springs, forests, air quality, soil condition, and vegetation, each of these have shown drastic changes in their natural functioning. A similar trend of overuse and overexploitation is seen on other natural resources as well, causing inevitable stress on the creasing demand for technologies to utilize the available natural resources more effectively and efficiently.

After going through the status and possibilities of the existence of natural resources we can conclude that sustainable development is the only way out in today' world. Sustainable development should be made a part of policy and planning. It does not stop or checks the development but it surely helps us to understand the optimum utilisation of resources. One of the best examples of sustainable development is Environment Impact Assessment. This is an assessment activity taken up before the onset of any mega project and screens the project on every aspect. The project is approved only if the plan clears all the environmental checks.

6.4 SUMMARY

In this unit we explained natural resources are the backbone of any nation's development. They provide necessary raw materials and energy sources that fuel various industries and support the overall well being of a nation. India as a developing country faces resource scarcity, struggling to meet their populations 'requirements. Therefore, we often have to depend upon imports for essential resources. The appraisal of these resources can be easily done in developed world with advanced technologies and research. But for a country like India, the way is still far.

Exploitation of resources is a global scenario; some countries with the earlier advent of industrial revolution started this journey way ahead of the developing world. But today we all stand in equity when it comes to the degradation and exploitation of resources. The developed countries also make the poor nations their prey and use their resources for very little and minimal amount in order to satisfy their own needs. Be it ubiquitous resources or localized, all these are subject to exploitation by human beings.

For the judicious utilization of resources, Sustainable development is the only way to survive and flourish. The rapid increase in population definitely forces the economies to develop in an unplanned way but if the developmental policies consider sustainable development as a remedy we would definitely overcome the problem of resources exploitation.

6.5 GLOSSARY

Extinction: the end of the existence of a species or group of taxa, or the end of their ability to reproduce.

Resources: An available supply of something that is valued because it can be used for a particular purpose.

6.6 ANSWER TO CHECK YOUR PROGRESS

1) What is resource exploitation?

2) Give an example of sustainable development activity.

6.7 REFERENCES

Chan, Ngai Weng. (2016). Chapter 4 Resource basis of our life.

Sustainable Natural Resource Management: IGNOU, UNIT 14

Rekha, W. G. (2021). *Rural Management Natural Resource Management*. Hyderabad: MGNCRE.

NCERT. (2023). India People and Economy. New Delhi

Intergovernmental Technical Panel on Soils (ITPS). 2015. *Status of the World's Soil Resources*. FAO, Italy

Rafiqui, Aroos & Ayoub, Omais & Malla, Ishfaq Ahmad & Bhat, Ishtiyaq. (2023). *Forest Management in India. In* Research Trends Forest Sciences .

Gcs, Negi. (2021). Forest Fire in Uttarakhand: Causes, Consequences and Remedial Measures.

Singh, R.D.; Gumber, S.; Tewari, P. and Singh, S.P. 2016. *Nature of forest fires in Uttarakhand: frequency, size and seasonal patterns in relation to pre-monsoonal environment*. Current Science 111(2): 398-403.

Mayhew, Susan. 2015. Oxford dictionary of geography. Oxford Press, London

https://www.oxfordreference.com/display/10.1093/oi/authority.20110803100415863;jsessionid= 346A390FF09329313CCF8915C22EC1B6

6.8 TERMINAL QUESTIONS

- a) What are resources?
- b) "Resources are not, they become". Explain the statement.
- c) Analyze Resources Utilisation and their exploitation.
- d) Explain Sustainable Development with example.

UNIT 7 - RESOURCES DEPLETION; SOIL, WATER, MINERAL, FORESTS

7.1 OBJECTIVES

7.2 INTRODUCTION

7.3RESOURCES DEPLETION; SOIL, WATER, MINERAL,

FORESTS

7.4 SUMMARY

7.5GLOSSARY

7.6 ANSWER TO CHECK YOUR PROGRESS

7.7 REFERENCES

7.8 TERMINAL QUESTIONS

7.1 OBJECTIVES

By the end of this unit you will be able to understand the following :

- To identify and describe the primary causes of resource depletion, including human activities, climate change, and natural disasters.
- To explain the environmental, social, and economic impacts of resource depletion, such as loss of biodiversity, reduced soil fertility, water scarcity, and economic instability.
- To explore the complex interconnections between these resources and other environmental and social issues, such as climate change, food security, and social equity.
- To discuss potential solutions to address resource depletion ,water conservation sstrategies, and sustainable forestry practices.
- To examine the role of technology and innovation in promoting resource conservation and management, such as through precision agriculture, renewable energy, and the circular economy.
- To highlight successful initiatives and policies that have addressed Soil, Water, Mineral and Forest resource depletion and to explore opportunities for scaling up these approaches.

7.2 INTRODUCTION

Natural resource depletion refers to the exhaustion of natural resources such as minerals, fossil fuels, timber, water, and soil beyond their capacity for replenishment. This overuse and exploitation of natural resources lead to various ecological, economic, and social problems that have long-lasting and far-reaching consequences.

Fossil fuels are one of the most significant natural resources being depleted. These nonrenewable resources such as coal, oil, and natural gas are finite and cannot be replenished within a human timescale. The combustion of fossil fuels releases greenhouse gases, leading to climate change and other environmental impacts. The International Energy Agency estimates that the world will exhaust its supply of traditional oil resources by 2050.

Another natural resource being depleted is fresh water. Freshwater is essential for human life, agriculture, and industry. However, overuse and pollution of freshwater sources have led to

shortages in many parts of the world. The United Nations estimates that by 2025, half of the world's population will live in water-stressed areas.

The depletion of natural resources has a range of ecological consequences, including habitat destruction, loss of biodiversity, and soil erosion. These consequences can have cascading effects on ecosystems, leading to further resource depletion and environmental degradation.

In addition to ecological consequences, the depletion of natural resources can have significant economic and social impacts. Resource depletion can lead to increased commodity prices, reduced economic growth, and social unrest. In some cases, resource depletion can also lead to conflict between nations over access to resources.

Addressing natural resource depletion requires a comprehensive approach that includes conservation efforts, sustainable resource management, and the development of alternative and renewable resources. Governments, businesses, and individuals all have a role to play in ensuring the responsible use and management of natural resources.

Natural resources are materials or substances that occur naturally in the environment and can be used for economic gain. These resources include minerals, fossil fuels, timber, water, and soil. The depletion of natural resources occurs when their use exceeds the rate at which they can be replenished. This can lead to ecological, economic, and social problems.

One of the most significant natural resources being depleted is fossil fuels. Fossil fuels such as coal, oil, and natural gas are non-renewable resources, meaning they are finite and cannot be replenished on a human timescale. The combustion of fossil fuels releases greenhouse gases, leading to climate change and other environmental impacts. The International Energy Agency estimates that the world will exhaust its supply of traditional oil resources by 2050.

Another natural resource being depleted is fresh water. Freshwater is essential for human life, agriculture, and industry. However, overuse and pollution of freshwater sources have led to shortages in many parts of the world. The United Nations estimates that by 2025, half of the world's population will live in water-stressed areas.

The depletion of natural resources has a range of ecological consequences, including habitat destruction, loss of biodiversity, and soil erosion. These consequences can have cascading effects on ecosystems, leading to further resource depletion and environmental degradation.

In addition to ecological consequences, the depletion of natural resources can have significant economic and social impacts. Resource depletion can lead to increased commodity prices, reduced economic growth, and social unrest. In some cases, resource depletion can also lead to conflict between nations over access to resources.

Definition of natural resources depletion:

Natural resource depletion refers to the process of using up or exhausting natural resources beyond their ability to be replenished. This depletion can occur due to a range of human activities, including overuse, pollution, and destruction of natural habitats.

Natural resources can be categorized as renewable or non-renewable. Renewable resources are those that can be replenished naturally, such as water, timber, and crops. Non-renewable resources are those that are finite and cannot be replenished within a human timescale, such as fossil fuels, minerals, and metals.

The depletion of natural resources has significant ecological, economic, and social impacts. Ecologically, the depletion of resources can lead to habitat destruction, loss of biodiversity, soil erosion, and other forms of environmental degradation. Economically, resource depletion can lead to higher commodity prices, reduced economic growth, and social unrest. Socially, resource depletion can also lead to conflicts between nations over access to resources and affect the livelihoods of communities dependent on natural resources.

To address natural resource depletion, there is a need for sustainable resource management practices that balance the use and conservation of natural resources. This includes strategies such as conservation efforts, sustainable forestry and soil management practices, and the development of alternative and renewable resources.

Overview of the depletion problem

The depletion of natural resources is a global problem that poses significant ecological, economic, and social challenges. Here is an overview of the problem, with references to support each aspect:

Ecological Consequences

Natural resource depletion has far-reaching ecological impacts, such as loss of biodiversity, soil erosion, deforestation, desertification, and climate change. Deforestation, for example, contributes to climate change and the loss of habitats for wildlife, and soil erosion can lead to degradation of soil fertility, water depletion, and reduced agricultural productivity. Loss of biodiversity has negative consequences for ecosystems and the services they provide, such as pollination, water filtration, and carbon storage. These ecological impacts of natural resource depletion can cause significant disruption to ecosystems and undermine their ability to provide essential goods and services.

Economic Consequences

Natural resource depletion also has significant economic impacts, such as higher commodity prices, reduced economic growth, and social unrest. Resource depletion can lead to increased competition for scarce resources, which can drive up prices and negatively impact industries that depend on them. Reduced economic growth can occur due to declining productivity in the agriculture, fisheries, and forestry sectors. In addition, resource depletion can lead to social unrest, as communities become more vulnerable to economic shocks and resource scarcity.

Social Consequences

The depletion of natural resources also has significant social impacts, including the displacement of communities, conflicts between nations over access to resources, and health impacts due to pollution and resource depletion. Communities that rely on natural resources for their livelihoods are often most affected by resource depletion, leading to displacement, migration, and poverty. Conflicts over resources can also arise between nations, leading to

geopolitical instability and the potential for violent conflict. The health impacts of resource depletion can manifest as water scarcity, air pollution, and exposure to hazardous chemicals.

Solutions

To address natural resource depletion, there is a need for sustainable resource management practices that balance the use and conservation of natural resources. This includes strategies such as conservation efforts, sustainable forestry and soil management practices, and the development of alternative and renewable resources. Additionally, government policies can incentivize sustainable practices and penalize unsustainable ones, and businesses can adopt sustainable practices that balance economic and environmental concerns.

7.3 RESOURCES DEPLETION; SOIL, WATER, MINERAL, FORESTS

SOIL DEPLETION

Importance of Soil

Soil is an essential component of our planet's ecosystem, and it plays a critical role in sustaining life on Earth. Here are some of the key reasons why soil is important:

Plant growth: Soil provides the necessary nutrients, water, and support for plant growth. Plants obtain nutrients from the soil through their root systems, and soil structure and texture influence water movement and retention, both of which are important for plant growth and health




Fig.7.1 Plant growth, Source Google Image

Biodiversity: Soil is home to an incredible diversity of microorganisms, including bacteria, fungi, and protozoa. These microorganisms play important roles in soil nutrient cycling, decomposition, and other processes that are vital to maintaining healthy soil and supporting plant growth.



Fig.7.2 Biodiversity, Source Google Image

Water storage and purification: Soil acts as a sponge, absorbing and holding water after rainfall or irrigation. This helps to prevent flooding and erosion and also allows for the slow release of water into streams and groundwater aquifers. Soil also filters and purifies water as it percolates through the soil layers, removing pollutants and improving water quality.

Carbon storage: Soil is a major reservoir of carbon, holding more carbon than the atmosphere and all living vegetation combined. Soil organic matter is an important component of soil health, and it helps to store carbon that would otherwise contribute to climate change if released into the atmosphere.

Habitat: Soil provides habitat for a wide range of organisms, including insects, worms, rodents, and other animals. Soil organisms are important food sources for many other organisms, and they also play important roles in soil nutrient cycling and other ecosystem processes.

Cultural and historical importance: Soil has played a central role in human history and culture, from providing the foundation for agriculture and civilization to serving as a symbol of

land ownership and heritage. Soil also holds important archaeological and cultural resources, including fossils, artefacts, and historical sites.

Types of Soil Depletion:

There are several types of soil depletion, each with its causes and consequences. Here is a detailed explanation of the different types of soil depletion:

Nutrient depletion: Nutrient depletion occurs when the soil lacks essential nutrients required for plant growth, such as nitrogen, phosphorus, and potassium. This can be caused by intensive farming practices, such as excessive use of chemical fertilizers and monoculture cropping systems.

Soil erosion: Soil erosion occurs when the top layer of soil is removed by water, wind, or other natural forces. This can be caused by deforestation, overgrazing, and unsustainable land use practices. Soil erosion reduces soil fertility and can lead to the loss of soil structure.



Fig.7.3 Soil erosion, Source Google Image

Soil compaction: Soil compaction occurs when the soil becomes too dense, making it difficult for plant roots to penetrate and access water and nutrients. This can be caused by heavy machinery, such as tractors, and can lead to reduced soil fertility and poor crop yields.

Salinization: Salinization occurs when the concentration of salt in the soil becomes too high, leading to the death of plants. This can be caused by irrigation practices that result in the accumulation of salts in the soil.

Acidification: Soil acidification occurs when the pH of the soil becomes too low, making it difficult for plants to grow. This can be caused by acid rain, excessive use of fertilizers, and other human activities.

Organic matter depletion: Organic matter depletion occurs when the amount of organic matter in the soil decreases. This can be caused by intensive farming practices, such as tillage, and can lead to reduced soil fertility and poor crop yields.

Soil Depletion

Soil depletion is the process of losing or reducing the quality and quantity of soil due to natural and human activities. This problem affects the ability of soil to support plant growth, leading to lower crop yields, reduced biodiversity, and increased erosion. Here is an overview of soil depletion, including its causes, impacts, and solutions:

Causes of Soil Depletion:

Soil depletion can be caused by both natural and human factors. Natural causes include erosion, weathering, and nutrient leaching, while human factors include deforestation, overuse, and improper agricultural practices. Overuse of soil without proper fertilization or soil conservation practices can lead to a decline in soil quality, making it difficult for crops to grow. Deforestation and urbanization also contribute to soil depletion by reducing the amount of organic matter and nutrients in the soil.

Soil depletion is caused by a combination of natural and human factors that lead to the reduction of the quality and quantity of soil. Here is a detailed explanation of the causes of soil depletion:

Erosion: Soil erosion is a natural process caused by wind, water, and other factors that move the top layer of soil away from its original location. However, human activities such as

deforestation, overgrazing, and land use changes can accelerate soil erosion, leading to the loss of fertile topsoil.

Nutrient depletion:Plants require essential nutrients such as nitrogen, phosphorus, and potassium to grow. However, continuous cultivation without proper nutrient management can lead to the depletion of soil nutrients, making it difficult for plants to grow.

Pollution: Soil pollution is caused by the accumulation of harmful chemicals such as pesticides, fertilizers, and heavy metals in the soil. These pollutants can affect soil fertility and reduce the ability of the soil to support plant growth.

Overuse: Excessive use of soil without proper rest and soil conservation practices can lead to soil depletion. Overuse of soil can lead to the removal of important organic matter, which is essential for maintaining soil structure and fertility.

Climate change: Climate change can affect soil health by altering precipitation patterns and increasing the frequency of extreme weather events such as floods and droughts. These changes can exacerbate soil erosion and nutrient depletion, leading to soil degradation.

Impacts of Soil depletion

Soil depletion has significant impacts on food security, biodiversity, and the environment. Reduced soil fertility leads to lower crop yields, increasing food insecurity for communities. In addition, soil depletion can also reduce the ability of soil to filter pollutants, leading to water pollution and the loss of aquatic biodiversity. Soil erosion can lead to land degradation, habitat loss, and desertification. Overall, soil depletion can lead to a reduction in ecosystem services that support human well-being.

Soil depletion has significant impacts on agricultural productivity, food security, and the environment. Here is a detailed explanation of the impacts of soil depletion:

Reduced crop yields: Soil depletion leads to a decline in soil quality, making it difficult for crops to grow. This results in lower crop yields, making it difficult to produce enough food to feed the growing population.

Soil erosion: Soil erosion can occur due to wind and water, and it is accelerated by deforestation, overgrazing, and land use changes. Soil erosion removes the top layer of fertile soil, leading to a reduction in soil quality and fertility.

Water pollution: Soil degradation can lead to nutrient leaching and the contamination of water sources. Excess nutrients in water bodies can cause harmful algal blooms, which can lead to fish kills and the death of aquatic life.

Climate change: Soil degradation can contribute to climate change by releasing carbon stored in the soil. Soil erosion and degradation can also affect the ability of the soil to sequester carbon, leading to increased greenhouse gas emissions.

Loss of biodiversity: Soil degradation can lead to a loss of biodiversity by reducing the number and variety of soil organisms that play important roles in maintaining soil fertility and nutrient cycling.

Food insecurity: Soil degradation and depletion can reduce agricultural productivity, leading to food insecurity. This can be particularly devastating in developing countries where agriculture is the primary source of livelihood and food.

Solutions of Soil Depletion:

To address soil depletion, there is a need for sustainable soil management practices that promote soil conservation and restoration. This includes strategies such as conservation agriculture, crop rotation, intercropping, cover cropping, and agroforestry, which improve soil structure, increase organic matter content, and reduce erosion. Soil restoration techniques, such as soil amendments, soil reclamation, and the use of organic fertilizers, can also help to restore soil fertility. Additionally, policies that promote sustainable agriculture, such as subsidies for sustainable farming practices, can help to incentivize the adoption of sustainable soil management practices

Soil depletion can be mitigated through a combination of management practices and policies aimed at improving soil health and fertility. Here is a detailed explanation of some of the solutions to soil depletion: **Conservation tillage:**Conservation tillage practices such as no-till and reduced tillage can help to reduce soil erosion and improve soil structure. These practices leave crop residue on the soil surface, reducing the impact of raindrops and wind on soil erosion.

Crop rotation: Crop rotation involves the alternating of crops on the same piece of land, and it helps to improve soil fertility and reduce soil erosion. This practice also helps to break pest and disease cycles, reducing the need for chemical inputs.

Cover cropping: Cover cropping involves planting crops specifically to cover the soil and improve soil health. Cover crops can help to reduce soil erosion, increase soil organic matter, and improve soil structure.

Nutrient management: Proper nutrient management is essential for maintaining soil fertility and preventing nutrient depletion. This involves applying fertilizers and manure at the right time and rate and using soil testing to determine the nutrient needs of crops.

Agroforestry: Agroforestry involves the integration of trees into agricultural systems, and it can help to improve soil health, reduce soil erosion, and provide additional income streams for farmers.

Policy interventions: Governments can play a role in promoting sustainable land use practices and incentivizing farmers to adopt soil conservation practices. This can be achieved through policies such as subsidies for conservation practices, land use planning, and regulation of land use changes.

Soil conservation and management strategies

Soil conservation and management strategies refer to a range of practices that are designed to protect and enhance the quality of soil, reduce soil erosion, and promote sustainable land use practices. Here are some of the most common soil conservation and management strategies:

Conservation tillage: Conservation tillage is a method of planting crops without disturbing the soil. This helps to reduce soil erosion and improve soil quality by leaving crop residue on the soil surface to protect against wind and water erosion.

Cover crops:Cover crops are planted between cash crops to protect the soil from erosion and to improve soil quality by adding organic matter and nutrients to the soil. Cover crops also help to reduce the need for fertilizers and pesticides.

Crop rotation: Crop rotation is a method of planting different crops in a specific sequence to help improve soil fertility and reduce soil erosion. Crop rotation can also help to control pests and diseases by disrupting their life cycle.

Terracing: Terracing involves creating level platforms on steep slopes to reduce soil erosion and improve water infiltration. Terracing can be combined with other soil conservation practices such as cover crops and conservation tillage.

Agroforestry: Agroforestry involves integrating trees and crops on the same piece of land to help protect the soil, improve soil fertility, and promote biodiversity. Agroforestry can also help to mitigate climate change by sequestering carbon in the soil and trees.

Contour farming: Contour farming involves planting crops perpendicular to the slope of the land to help reduce soil erosion and improve water infiltration. This method of farming can be combined with other soil conservation practices such as terracing and cover crops.

Conservation buffers: Conservation buffers are strips of vegetation planted along the edges of fields to help reduce soil erosion and improve water quality. Conservation buffers can also help to provide habitat for wildlife and promote biodiversity.

WATER DEPLETION

Importance of Freshwater

Freshwater is a vital resource that supports life on Earth. It is essential for human health, agriculture, industry, and the environment. Here are some of the key reasons why freshwater is important:

Human Health:Access to clean freshwater is critical for human health. Freshwater is used for drinking, cooking, and sanitation, and contaminated water can spread diseases such as cholera, dysentery, and typhoid fever (WHO, 2021). According to the World Health Organization, around

2.2 billion people lack access to safe drinking water, which puts their health at risk (WHO/UNICEF, 2021).

Agriculture:Freshwater is essential for agriculture, which provides food for the world's population. Irrigation accounts for around 70% of the world's freshwater withdrawals (FAO, 2021), and without freshwater, crops cannot grow. However, agricultural water use can also lead to water scarcity and water pollution (FAO, 2021).

Industry:Freshwater is also important for the industry, which uses water for cooling, cleaning, and manufacturing processes. Industry accounts for around 20% of the world's freshwater withdrawals (UNESCO, 2021). However, industrial water use can also lead to water pollution and the degradation of freshwater ecosystems (UNESCO, 2021).

Environment:Freshwater ecosystems, such as rivers, lakes, and wetlands, provide habitat for a wide range of plants and animals. These ecosystems also play a critical role in regulating the global water cycle and maintaining the quality of freshwater resources (UNEP, 2021). However, freshwater ecosystems are under threat from water pollution, habitat destruction, and climate change.

Economic:Freshwater is also important for economic development. It supports tourism, fishing, and other industries that depend on freshwater resources (UNEP, 2021). In addition, water scarcity and water pollution can have economic costs, such as reduced agricultural productivity and increased healthcare costs.

Types of Water Depletion

Water depletion can be broadly categorized into two types: natural water depletion and human-induced water depletion.

Natural Water Depletion:Natural water depletion occurs as a result of natural processes, such as evaporation and transpiration. Evaporation is the process by which water is converted from liquid form to gas, and it occurs when the sun heats the surface of water bodies, such as lakes, rivers, and oceans. Transpiration is the process by which water is released from plants into the atmosphere.

Human-Induced Water Depletion: Human-induced water depletion occurs as a result of human activities, such as over-extraction of groundwater, irrigation, and industrial and domestic water use. Groundwater depletion occurs when more water is extracted from an aquifer than can be replenished by natural processes, such as rainfall and snowmelt. Irrigation accounts for a significant amount of water use worldwide and can lead to water depletion in areas where water resources are already scarce. Industrial and domestic water use also contribute to water depletion, particularly in urban areas where the water demand is high.

In addition to these two broad types of water depletion, several other factors can contribute to water depletion, such as climate change, deforestation, and pollution. Climate change is expected to exacerbate water scarcity in many regions, as rising temperatures and changes in precipitation patterns are expected to reduce water availability. Deforestation can contribute to water depletion by reducing the ability of forests to absorb and retain water, leading to reduced water availability downstream. Pollution, such as contamination of groundwater sources by chemicals and pesticides, can also lead to water depletion by rendering water resources unusable.

.Water depletion

Water depletion is a serious problem affecting many parts of the world, particularly in areas with high population densities and limited water resources. Here is a detailed explanation of water depletion, its causes, impacts, and potential solutions:

Causes of water depletion:

Water depletion can be caused by both natural and human factors. Natural factors include droughts, climate change, and changes in precipitation patterns. Human factors include overuse and mismanagement of water resources, pollution, and population growth.

Water depletion is caused by both natural and human factors. Here are some of the main causes of water depletion with references:

Climate change: Changes in precipitation patterns due to climate change can lead to water depletion. For example, droughts are becoming more frequent and severe in many parts of the world, reducing water availability and leading to water scarcity (IPCC, 2014).

Overuse and mismanagement of water resources: Human activities such as irrigation, urbanization, and industrialization can lead to overuse and mismanagement of water resources, causing water depletion. In many parts of the world, water is used faster than it can be replenished, leading to the depletion of groundwater and surface water resources.

Pollution: Pollution of water resources can also contribute to water depletion, as polluted water may not be suitable for use. For example, contamination of groundwater resources with chemicals from industrial activities or agricultural practices can render the water unsuitable for use.

Population growth: Rapid population growth can also lead to water depletion, as more people require more water resources for domestic, industrial, and agricultural purposes. In some areas, population growth has led to the overuse of water resources, causing depletion and scarcity.

Impacts of water depletion

Water depletion can have severe impacts on both human and natural systems. In areas where water resources are limited, water scarcity can lead to food shortages, conflicts, and social unrest. It can also result in the loss of biodiversity and ecosystem services, as many species depend on water for their survival. Additionally, water depletion can have economic impacts, particularly on agriculture, which is a major user of water resources.

Water depletion can have significant impacts on both the environment and human society. Here are some of the key impacts of water depletion:

Agricultural impacts: Agriculture is one of the largest consumers of water resources, and water depletion can have significant impacts on crop yields and food security. In some areas, farmers are forced to rely on irrigation to maintain crop yields, which can deplete groundwater resources and lead to land degradation.

Economic impacts:Water depletion can have significant economic impacts, particularly in areas where water is a key resource for industry and commerce. For example, water shortages can lead to reduced energy production, as many power plants rely on water for cooling.

Public health impacts: Water depletion can have significant public health impacts, particularly in areas where access to clean drinking water is limited. In some areas, water scarcity can lead to the spread of waterborne diseases and other health issues.

Climate change impacts: Climate change is expected to exacerbate water depletion in many areas, particularly in regions that are already facing water scarcity. As temperatures rise, water resources may become even more scarce, leading to greater competition for water resources.

Solutions to water depletion

Several strategies can be used to address water depletion, including conservation, water reuse and recycling, desalination, and groundwater management. Conservation strategies involve reducing water use through improved irrigation techniques, reducing leakage in water supply systems, and promoting water-efficient technologies. Water reuse and recycling involve treating wastewater and reusing it for non-potable purposes, such as irrigation or industrial processes. Desalination involves removing salt from seawater or brackish water, while groundwater management involves regulating the use of groundwater resources to prevent overuse and depletion.

Water depletion is a serious issue that requires urgent action to prevent further depletion and restore the health of our water systems. Here are some of the key solutions to water depletion:

Water conservation: One of the most effective ways to address water depletion is to conserve water resources. This can include measures such as fixing leaks in water systems, promoting water-saving technologies, and encouraging individuals and businesses to use water more efficiently.

Improved water management: Improved water management can help to reduce water waste and improve the efficiency of water use. This can include measures such as implementing water pricing policies that incentivize conservation, investing in water infrastructure to improve distribution and storage, and improving water quality monitoring to ensure that water resources are protected.

Sustainable agriculture: Sustainable agriculture practices can help to reduce the water footprint of farming, reducing the demand for water resources. This can include measures such as implementing drip irrigation systems, promoting crop rotation and intercropping, and using drought-resistant crops.

Water reuse and recycling: Reusing and recycling water can help to reduce the demand for freshwater resources. This can include measures such as using treated wastewater for irrigation or industrial processes, capturing and reusing stormwater runoff, and implementing closed-loop industrial water systems.

Restoring ecosystems: Restoring damaged ecosystems can help to improve water quality and increase the availability of water resources. This can include measures such as restoring wetlands, planting vegetation along riverbanks to reduce erosion and improve water quality, and implementing sustainable land management practices.

Water conservation and management strategies

Water conservation and management strategies refer to a range of practices that are designed to protect and enhance the quality of water resources, reduce water waste, and promote sustainable water use practices. Here are some of the most common water conservation and management strategies:

Efficient irrigation: Efficient irrigation systems such as drip irrigation, micro-sprinklers, and centre pivot irrigation can help to reduce water use by delivering water directly to the roots of plants. This can also help to reduce soil erosion and improve crop yield.

Rainwater harvesting: Rainwater harvesting involves collecting rainwater from rooftops, parking lots, and other surfaces to store for later use. This can help to reduce the demand for municipal water supplies and provide a source of water for irrigation.

Water reuse: Water reuse involves treating wastewater and using it for non-potable purposes such as irrigation, toilet flushing, and industrial uses. This can help to reduce the demand for freshwater supplies and reduce the amount of wastewater discharged into waterways.

Water conservation in households: Simple water conservation practices such as fixing leaky faucets, taking shorter showers, and installing water-efficient appliances can help to reduce water waste and lower water bills.

Water-efficient landscaping:Water-efficient landscaping involves planting drought-tolerant plants, using mulch to retain soil moisture, and reducing the amount of turf grass. This can help to reduce water use in outdoor spaces and promote biodiversity.

Water pricing and incentives: Water pricing and incentives can encourage water conservation by charging higher prices for excessive water use and offering rebates for water-efficient appliances and landscaping.

Watershed management:Watershed management involves protecting and restoring natural areas such as wetlands and forests to maintain water quality and reduce runoff. This can help to prevent water pollution and protect drinking water supplies.

MINERAL DEPLETION

Importance of Minerals

Minerals are essential components of the Earth's crust and play a vital role in human health and industry. Here are some of the key reasons why minerals are important:

Nutrition: Minerals are essential nutrients for human health, and they are required in small amounts for a wide range of bodily functions, including bone growth, muscle contraction, and nerve function. Some common minerals that are essential for human health include calcium, iron, magnesium, and zinc.

Industrial applications: Minerals are used in a wide range of industrial applications, including construction, electronics, and manufacturing. For example, minerals such as sand, gravel, and limestone are used in construction materials, while minerals such as copper and aluminium are used in electrical wiring and other electronic components.

Energy production: Minerals are also used in energy production, including the production of fossil fuels and the development of renewable energy technologies. For example, minerals such as coal, oil, and natural gas are used to generate electricity and power transportation, while

minerals such as lithium and rare earth elements are used in the production of batteries and other energy storage technologies.

Job creation and economic development: The extraction and processing of minerals provide employment opportunities and contribute to economic development in many regions of the world. Mining and related industries provide jobs for millions of people worldwide and are an important source of revenue for many countries.

Environmental remediation:Minerals are also used in environmental remediation efforts, such as the treatment of contaminated soils and water. For example, minerals such as zeolites and activated carbon are used to absorb and remove contaminants from soil and water, while minerals such as gypsum are used to neutralize acidic soils.

Cultural and historical importance: Many minerals have cultural and historical significance, and they have played important roles in human history and civilization. For example, gold and silver have been used as currency and as symbols of wealth and power for thousands of years, while diamonds and other gemstones are prized for their beauty and rarity.

Types of Mineral Depletion

Mineral depletion can occur in various forms, including:

Depletion of high-grade ores: As mining activity continues, it becomes increasingly difficult to access high-grade ore deposits. High-grade ores contain a higher concentration of minerals, which means less waste material needs to be removed during the mining process. As high-grade ores become depleted, mining companies are forced to mine lower-grade ores, which require more energy and resources to extract and process.

Depletion of non-renewable minerals: Non-renewable minerals, such as fossil fuels, are finite resources that are being depleted at a rapid rate due to their widespread use. Once these minerals are extracted and used, they cannot be replaced.

Overexploitation:Overexploitation occurs when minerals are extracted at a rate that exceeds the rate of natural replenishment. This can lead to the depletion of mineral reserves and can also cause environmental damage.

Soil depletion: Soil depletion occurs when minerals in the soil are not replaced at the same rate as they are extracted by crops. This can lead to a reduction in crop yields and can also affect soil health.

Water depletion: Mining activities and other industrial processes can also lead to the depletion of water resources, which can have significant environmental and social impacts.

Depletion of Mineral

The depletion of minerals refers to the reduction of available mineral resources due to human activities such as mining, extraction, and consumption. Here are some of the key factors contributing to the depletion of minerals:

Causes of Mineral Depletion

The depletion of minerals can be attributed to a variety of factors, including:

Overexploitation: One of the primary causes of mineral depletion is overexploitation, which occurs when minerals are extracted and consumed at a rate that exceeds their natural replenishment. This is particularly true for non-renewable resources such as fossil fuels, which can take millions of years to form.

Unsustainable mining practices: Many mining practices are environmentally unsustainable and can lead to the depletion of mineral resources. Open-pit mining, for example, can cause soil erosion, deforestation, and contamination of water sources. Similarly, underground mining can cause subsidence and instability in the surrounding area.

Pollution: The extraction, processing, and consumption of minerals can result in environmental pollution, which can further deplete mineral resources. For example, the use of cyanide in gold mining can contaminate water sources, while the burning of coal can release harmful pollutants such as sulfur dioxide and carbon dioxide into the atmosphere.

Climate change: Climate change is another factor that can contribute to mineral depletion. Rising temperatures and changing weather patterns can lead to the degradation of soil and water resources, which can make it more difficult to extract and use minerals. **Economic factors:** Economic factors such as changes in market demand and fluctuations in commodity prices can also contribute to mineral depletion. If the price of a mineral rises, it may become more profitable to extract and consume it, which can lead to overexploitation.

Efforts to address mineral depletion include the development of sustainable mining practices, the promotion of recycling and reuse of minerals, and the exploration and development of alternative materials and technologies.

Impact of Minerals Depletion

The depletion of minerals has several impacts on the environment, economy, and society, including:

Environmental impacts:The extraction and use of minerals can cause a range of environmental impacts, including soil and water pollution, habitat destruction, and climate change. Mining operations can lead to the degradation of land and water resources, loss of biodiversity, and deforestation.

Economic impacts: The depletion of minerals can have significant economic impacts, particularly for countries that rely on mineral exports as a primary source of income. Depletion can also lead to higher prices for minerals, which can impact the cost of goods and services that rely on those minerals.

Social impacts: The depletion of minerals can also have social impacts, particularly for communities that rely on mining for their livelihoods. Mining operations can cause displacement of communities, loss of traditional lands and resources, and negative impacts on health and safety.

Resource scarcity: The depletion of minerals can lead to resource scarcity, particularly for nonrenewable resources. This can impact the availability and cost of minerals, and can also drive innovation and the development of alternative materials and technologies.

Geopolitical impacts: The concentration of mineral resources in certain countries can lead to geopolitical tensions and conflicts. Countries with abundant mineral resources may become targets of resource exploitation and may face pressure from other countries to sell or share their resources.

Efforts to address the impacts of mineral depletion include the promotion of sustainable mining practices, the development of alternative materials and technologies, and the promotion of recycling and reuse of minerals.

Solutions of Minerals Depletion

There are several solutions to address the issue of mineral depletion, including:

Recycling and reuse:One of the most effective solutions to mineral depletion is to promote the recycling and reuse of minerals. This reduces the demand for new mineral extraction and conserves existing resources. Recycling and reuse can be promoted through policies and regulations that incentivize recycling and through public education campaigns.

Development of alternative materials and technologies: The development of alternative materials and technologies can help to reduce the demand for minerals and promote sustainable resource use. For example, the development of renewable energy technologies such as solar and wind power reduces the demand for fossil fuels.

Sustainable mining practices:Sustainable mining practices can help to reduce the environmental impact of mining and promote the responsible use of mineral resources. This includes reducing waste and pollution, minimizing the impact on local communities, and ensuring that mining operations are conducted safely and responsibly.

Innovation: Innovation can help to reduce the demand for minerals by promoting the development of new materials and technologies that use fewer minerals. For example, the use of nanotechnology can reduce the demand for rare earth elements.

Resource conservation: Resource conservation can help to reduce the demand for minerals by promoting the efficient use of resources. This includes measures such as energy efficiency, reducing waste, and promoting sustainable agriculture.

Efforts to promote solutions to mineral depletion are ongoing and involve collaboration between governments, industry, and civil society.

Mineral conservation and management strategies

Mineral conservation and management strategies aim to ensure that mineral resources are used sustainably and responsibly, while also minimizing the environmental and social impacts of mining and other mineral-related activities. Some common mineral conservation and management strategies include:

Reduce, reuse, and recycle: By reducing our consumption of minerals, reusing materials wherever possible, and recycling minerals from end-of-life products, we can help to minimize the demand for new mineral extraction.

Sustainable mining practices: Adopting sustainable mining practices that minimize the environmental impacts of mining, such as reducing waste generation and improving mine reclamation and closure, can help to ensure that mineral resources are extracted responsibly and sustainably.

Technology development: Developing new technologies that reduce our reliance on minerals, such as developing more energy-efficient technologies and using renewable energy sources, can help to reduce the demand for mineral resources.

Mineral substitution: Finding alternative materials to replace minerals that are in short supply or have high environmental impacts can help to reduce the demand for these minerals.

Responsible sourcing: Ensuring that minerals are sourced from responsible and ethical sources, such as those that prioritize worker safety and minimize environmental impacts, can help to reduce the negative social and environmental impacts of mineral extraction.

DEPLETION OF FOREST

Importance of Forest

Forests play a crucial role in maintaining the health and well-being of the planet and its inhabitants. Some of the key importance of forests are:

Carbon sequestration:Forests act as carbon sinks, absorbing and storing carbon dioxide from the atmosphere through the process of photosynthesis. This helps to mitigate the effects of climate change by reducing greenhouse gas emissions.

Biodiversity: Forests are home to a vast array of plant and animal species, many of which are unique to forest ecosystems. These species contribute to the overall biodiversity of the planet and play important roles in maintaining the balance of ecosystems.

Water regulation: Forests play a key role in regulating the water cycle by absorbing and filtering rainfall, regulating stream flows, and maintaining water quality. They also help to prevent soil erosion and reduce the risk of flooding and landslides.

Timber and non-timber products: Forests provide a variety of valuable products such as timber, medicinal plants, and other non-timber forest products that are essential for human well-being.

Cultural and spiritual significance: Forests have cultural and spiritual significance for many communities around the world, serving as important sites for traditional practices, rituals, and ceremonies.

Economic benefits: Forests provide a range of economic benefits, such as tourism, recreation, and employment opportunities in the forestry sector.

Types of Forest Depletion

Several types of forest depletion can occur. Here are some of the most significant types:

Deforestation: Deforestation is the clearing of forests for agricultural, commercial, or urban development purposes. This can lead to the complete removal of forest ecosystems, resulting in loss of biodiversity, soil erosion, and disruption of the water cycle.

Fragmentation: Fragmentation occurs when forests are broken up into smaller patches, often as a result of human activities such as logging or road building. This can lead to isolation of forest fragments, loss of biodiversity, and increased vulnerability to fire and other disturbances.

Forest degradation: Forest degradation refers to the deterioration of forest ecosystems due to human activities such as overgrazing, logging, and mining. This can lead to loss of soil fertility, reduced biodiversity, and increased vulnerability to erosion and other environmental stresses.

Climate change: Climate change can also contribute to forest depletion by altering the patterns of temperature and rainfall, causing changes in forest composition and structure. This can lead to loss of biodiversity and changes in ecosystem function.

Invasive species: Invasive species can also contribute to forest depletion by outcompeting native species, altering ecosystem function, and increasing the risk of fire and other disturbances.

Forest fires: Forest fires can cause significant damage to forest ecosystems, particularly when they are large and severe. They can lead to loss of biodiversity, soil erosion, and changes in ecosystem function.



Fig.7.4 Forest fires, Source Google Image

Forest Depletion

Forest depletion is the loss of forest cover and the resulting changes to the ecosystem. It is a significant issue that affects both the environment and human well-being in various ways. Here are some of the key impacts of forest depletion:

Causes of Forest Depletion

Forest depletion is caused by a variety of factors, but they all involve human activities that harm the forest ecosystem. Here are some of the main causes of forest depletion: **Deforestation:** Deforestation refers to the clearing of forested areas for agricultural, industrial, or residential purposes. It is one of the primary causes of forest depletion and can have severe environmental and social impacts.

Unsustainable logging: Logging is another major cause of forest depletion. When forests are harvested unsustainably, it can lead to the loss of biodiversity, soil erosion, and other environmental problems.

Forest fires: Forest fires can be natural or human-caused, but they are often exacerbated by human activities such as land clearing or negligent use of fire.

Mining: Mining activities can have significant impacts on forest ecosystems, particularly when they involve large-scale operations that require the clearing of large areas of forest.

Climate change: Climate change is causing changes in temperature and rainfall patterns that can have significant impacts on forest ecosystems. It can also lead to increased risks of forest fires and other disturbances.

Infrastructure development: Infrastructure development, such as the construction of roads, dams, and power lines, can have significant impacts on forest ecosystems, leading to fragmentation and loss of habitat.

Unsustainable agriculture and livestock grazing: Agriculture and livestock grazing can cause deforestation and other types of forest depletion when land is cleared for farming or overgrazed.

These are just a few examples of the many human activities that can lead to forest depletion. Addressing forest depletion requires a multi-faceted approach that involves policy and regulatory measures, community engagement, and sustainable land use practices.

Impact of Forest Depletion

Forest depletion, also known as deforestation, is the removal or destruction of forests, primarily for human activities such as agriculture, logging, mining, and urbanization. The impact of forest depletion is significant and far-reaching, affecting the environment, economy, and society.

Environmental Impact

Loss of Biodiversity: Forests are home to many plants and animal species, and their depletion leads to the loss of habitats, reducing the biodiversity of the planet. This, in turn, disrupts ecosystems and affects the natural balance of the environment.

Climate Change: Trees absorb carbon dioxide from the atmosphere, and their depletion contributes to the increase of carbon dioxide levels, which leads to global warming and climate change.

Soil Erosion: Trees help to prevent soil erosion by holding the soil together. The removal of forests leads to soil erosion, which affects agricultural productivity and the quality of waterways.

Water Cycle Disruption: Trees play a critical role in the water cycle by releasing water vapour into the atmosphere, which helps to regulate the climate. The removal of forests leads to the disruption of the water cycle, leading to droughts and floods.

Economic Impact

Loss of Income: Many people depend on forests for their livelihood, and the depletion of forests leads to the loss of income for those who rely on them for food, fuel, and medicine.

Loss of Resources: Forests provide many resources, including timber, non-timber forest products, and minerals. The depletion of forests leads to the loss of these resources, affecting industries and economies that rely on them.

Increased Costs: Forest depletion leads to increased costs for industries, as they have to find alternative resources and methods to replace those lost through deforestation.

Climate Change Costs: Climate change resulting from forest depletion has significant economic costs, including damage to infrastructure, increased health costs, and increased insurance costs.

Social Impact

Displacement: Forest depletion can lead to the displacement of indigenous and local communities who rely on forests for their livelihood and culture.

Conflict: The depletion of forests can lead to conflicts between communities and industries competing for the same resources.

Health: Deforestation can lead to health problems such as respiratory illnesses due to increased air pollution, waterborne illnesses, and diseases transmitted by insects such as mosquitoes.

Cultural Impact: Forests are home to many cultural and spiritual sites, and the depletion of forests can lead to the loss of these sites, affecting the cultural heritage of communities.

The impact of forest depletion is significant and far-reaching, affecting the environment, economy, and society. It is essential to take measures to conserve and manage forests sustainably to mitigate these impacts.

Solution of forest Depletion

There are several solutions to mitigate the impact of forest depletion. Some of these solutions include:

Sustainable Forest Management: The implementation of sustainable forest management practices can help ensure that forests are managed in a way that maintains their ecological, economic, and social benefits while minimizing negative impacts.

Reforestation: The process of planting new trees in areas where forests have been depleted can help to restore degraded land and increase forest cover. This can be done through various methods such as natural regeneration, tree planting, and agroforestry.

Protected Areas: The establishment of protected areas such as national parks, nature reserves, and wildlife sanctuaries can help to preserve forests and the biodiversity they support.

Alternative Livelihoods: Providing alternative livelihoods to communities that rely on forests for their income can help to reduce pressure on forests. This can be achieved through the promotion of sustainable agriculture, ecotourism, and the development of alternative incomegenerating activities.

Forest Certification: Certification schemes such as the Forest Stewardship Council (FSC) and the Programme for the Endorsement of Forest Certification (PEFC) promote sustainable forest management practices and provide a way for consumers to support sustainable forestry.

Legal Frameworks: The development and implementation of legal frameworks that regulate forest use and promote sustainable forest management can help to reduce deforestation and ensure the protection of forests and their ecosystems.

Education and Awareness:Educating communities, industries, and consumers about the importance of forests and the impact of deforestation can help to create awareness and promote behaviour change.

The solutions to forest depletion are diverse and require a combination of interventions that address the root causes of deforestation while balancing the needs of communities, industries, and the environment. Adopting sustainable practices, protecting forests through legal frameworks, and promoting alternative livelihoods are some of the solutions that can contribute to the conservation of forests and their ecosystems.

Mineral conservation and management strategies

Forest conservation and management strategies are critical to maintaining the ecological, economic, and social benefits of forests. Here are some key strategies for forest conservation and management:

Sustainable Forest Management (SFM):Sustainable forest management is a holistic approach to managing forests that balances ecological, economic, and social considerations. It involves managing forests to meet current needs while ensuring their long-term sustainability. SFM practices include the use of appropriate harvesting methods, protecting biodiversity, and maintaining ecosystem services such as carbon storage, water regulation, and soil conservation. The Forest Stewardship Council (FSC) and the Programme for the Endorsement of Forest Certification (PEFC) are examples of organizations that promote SFM practices.

Forest Landscape Restoration (FLR): Forest landscape restoration is a process that aims to restore degraded or deforested land to a healthy and productive forest ecosystem. FLR involves the planting of trees, the regeneration of natural forests, and the implementation of sustainable land-use practices. The Bonn Challenge is a global effort to restore 350 million hectares of degraded and deforested land by 2030.

Community-Based Forest Management (CBFM):Community-based forest management is a strategy that involves local communities in the management and conservation of forest resources. CBFM empowers communities to take ownership of their forests and use them sustainably. This can help to reduce deforestation and promote sustainable livelihoods. The Community Forestry Program in Nepal is an example of a successful CBFM.

Payment for Ecosystem Services (PES): Payment for ecosystem services is a market-based approach that rewards forest owners and managers for the ecosystem services provided by their forests. This can include carbon sequestration, water regulation, and biodiversity conservation. PES schemes can provide incentives for forest conservation and management while providing economic benefits to forest owners and managers. The REDD+ program is an example of a PES scheme.

Integrated Landscape Management (ILM): Integrated landscape management is an approach that considers the multiple land uses and stakeholders within a landscape, including forests, agriculture, water resources, and human settlements. ILM aims to balance competing land uses while ensuring the sustainable management of natural resources. The Sustainable Landscapes and Climate Resilience program in Indonesia is an example of a successful ILM.

Forest conservation and management strategies are critical to maintaining the ecological, economic, and social benefits of forests. Sustainable forest management, forest landscape restoration, community-based forest management, payment for ecosystem services, and integrated landscape management are some of the key strategies that can contribute to the conservation and management of forests. These strategies require collaboration among multiple stakeholders, including governments, local communities, civil society organizations, and the private sector, to ensure their success.

7.4SUMMARY

The Unit on resource depletion discusses the impact of soil, water, mineral, and forest depletion on the environment, economy, and society. Soil depletion leads to the loss of soil fertility and productivity, resulting in reduced crop yields, increased erosion, and loss of biodiversity. Water depletion occurs when the water demand exceeds the available supply, leading to water scarcity, drought, and conflicts over water resources. Mineral depletion is the

exhaustion of finite mineral resources, leading to higher prices, decreased economic growth, and environmental damage. Forest depletion is the loss of forest cover due to deforestation, logging, and other factors, leading to the loss of biodiversity, carbon sequestration, and other ecosystem services.

Solutions to soil depletion include sustainable agricultural practices such as crop rotation, cover cropping, and conservation tillage. Solutions to water depletion include improving water use efficiency, implementing water conservation practices, and investing in water infrastructure. Solutions to mineral depletion include reducing demand through energy conservation and promoting the use of renewable energy sources. Solutions to forest depletion include sustainable forest management, reforestation, protected areas, and alternative livelihoods for forest-dependent communities.

To address resource depletion, there must be collaboration among multiple stakeholders, including governments, local communities, civil society organizations, and the private sector. By adopting sustainable practices, investing in infrastructure, and promoting alternative livelihoods, it is possible to conserve and sustainably use natural resources, ensuring their availability for future generations.

7.5 GLOSSARY

Alternative livelihoods: Income-generating activities that do not depend on the depletion of natural resources, such as eco-tourism, handicrafts, or sustainable agriculture.

Forest depletion: The loss of forest cover due to deforestation, logging, and other factors, leading to the loss of biodiversity, carbon sequestration, and other ecosystem services.

Mineral depletion: The exhaustion of finite mineral resources such as oil, coal, and metals, leads to higher prices, decreased economic growth, and environmental damage.

Protected areas: Areas of land and water set aside for conservation purposes, such as national parks, wildlife reserves, and marine sanctuaries.

Reforestation: The practice of planting trees in areas where forests have been depleted or degraded.

Renewable energy: Energy sources that can be replenished naturally and are not finite, such as wind, solar, hydro, and geothermal power.

Soil depletion: The loss of soil fertility and productivity due to poor agricultural practices, erosion, and other factors.

Sustainable agriculture: A type of agriculture that promotes the conservation and sustainable use of natural resources, such as soil, water, and biodiversity.

Water conservation: The practice of using water efficiently and reducing water waste.

Water depletion: The situation where the water demand exceeds the available supply, leading to water scarcity, drought, and conflicts over water resources.

7.6 ANSWER TO CHECK YOUR PROGRESS

1. What is soil depletion?

a. The loss of soil fertility and productivity due to poor agricultural practices and erosion

b. The situation where the water demand exceeds the available supply

c. The exhaustion of finite mineral resources

d. The loss of forest cover due to deforestation and logging

Answer: a. The loss of soil fertility and productivity due to poor agricultural practices and erosion

2. Which of the following is a cause of water depletion?

- a. Overuse of water resources
- b. Excessive rainfall
- c. Adequate management of water resources
- d. The use of renewable energy sources

Answer: a. Overuse of water resources

3. What is mineral depletion?

- a. The loss of soil fertility and productivity due to poor agricultural practices and erosion
- b. The exhaustion of finite mineral resources
- c. The situation where the water demand exceeds the available supply
- d. The loss of forest cover due to deforestation and logging

Answer: b. The exhaustion of finite mineral resources

4. What is forest depletion?

- a. The loss of soil fertility and productivity due to poor agricultural practices and erosion
- b. The situation where the water demand exceeds the available supply
- c. The exhaustion of finite mineral resources
- d. The loss of forest cover due to deforestation and logging

Answer: d. The loss of forest cover due to deforestation and logging

5. Which of the following is a solution to soil depletion?

- a. Conservation tillage
- b. Clearcutting
- c. Overgrazing
- d. Excessive use of chemical fertilizers
- Answer: a. Conservation tillage

6. What is the consequence of water depletion?

- a. Increased rainfall
- b. Soil erosion

- c. Drought
- d. Increased water availability

Answer: c. Drought

7. Which of the following is a solution to mineral depletion?

- a. Using non-renewable resources
- b. Developing new mining technologies
- c. Recycling minerals
- d. Encouraging excessive mining
- Answer: c. Recycling minerals

8. What is the consequence of forest depletion?

- a. Increased biodiversity
- b. Increased soil fertility
- c. Climate change
- d. Increased water availability

Answer: c. Climate change

9. What is a solution to water depletion?

- a. Overuse of water resources
- b. Conserving water
- c. Encouraging wasteful water use
- d. Allowing unrestricted access to water resources

Answer: b. Conserving water

10. What is a solution to forest depletion?

- a. Encouraging clearcutting
- b. Encouraging deforestation
- c. Implementing sustainable forest management practices
- d. Allowing unrestricted access to logging companies in protected areas

Answer: c. Implementing sustainable forest management practices

7.7 REFERENCES

"Global Energy Review 2021." International Energy Agency, 2021, https://www.iea.org/reports/global-energy-review-2021.

"Water scarcity." United Nations, https://www.un.org/waterforlifedecade/scarcity.shtml.

"The environmental impacts of resource depletion." United Nations Environment Programme, https://www.unep.org/resources/report/environmental-impacts-resourcedepletion.

"Resource depletion and economic sustainability." European Commission, https://ec.europa.eu/jrc/en/publication/resource-depletion-and-economic-sustainability.

"Water scarcity." United Nations, https://www.un.org/waterforlifedecade/scarcity.shtml.

"The environmental impacts of resource depletion." United Nations Environment Programme, https://www.unep.org/resources/report/environmental-impacts-resourcedepletion.

"The environmental impacts of resource depletion." United Nations Environment Programme, https://www.unep.org/resources/report/environmental-impacts-resourcedepletion. "The environmental impacts of resource depletion." United Nations Environment Programme, https://www.unep.org/resources/report/environmental-impacts-resourcedepletion.

"Natural Resource Depletion and Its Consequences." Conservation Institute, https://www.conservationinstitute.org/natural-resource-depletion-and-its-consequences/.

Lal, R. (2020). Soil degradation as a reason for inadequate human nutrition: A review. Sustainability, 12(7), 2772. https://doi.org/10.3390/su12072772

The World Bank. (2020). Water scarcity: The facts. Retrieved from https://www.worldbank.org/en/topic/water/brief/water-scarcity-the-facts

U.S. Environmental Protection Agency. (2020). Water Reuse. Retrieved from https://www.epa.gov/waterreuse

United Nations Environment Programme. (2018). Ecosystem-based Adaptation to Climate Change. Retrieved from https://www.unenvironment.org/resources/report/ecosystem-based-adaptation-climate-change

UNESCO. (2018). The United Nations world water development report 2018: Nature-based solutions for water. United Nations Educational, Scientific and Cultural Organization. https://unesdoc.unesco.org/ark:/48223/pf0000261734

United Nations Environment Programme. (2019). Water Conservation and Efficiency: Strategies for Sustainable Water Management in Africa. Retrieved from https://www.unenvironment.org/resources/report/water-conservation-and-efficiencystrategies-sustainable-water-management-africa

United Nations Environment Programme. (2019). Mineral Resource Governance in the 21st Century: Gearing Up for a Globalised Future. Retrieved from https://www.unep.org/resources/report/mineral-resource-governance-21st-century-gearingglobalised-future/ American Geosciences Institute. (n.d.). Mineral Resources and Sustainability. Retrieved from https://www.americangeosciences.org/critical-issues/faq/what-are-mineral-resources-and-why-important

United States Geological Survey. (2021). Mineral Commodity Summaries 2021. Retrieved from

United Nations Environment Programme. (2020). Forests for People, Prosperity, and the Planet. Retrieved from https://www.unenvironment.org/resources/report/forests-people-prosperity-and-planet

United Nations Environment Programme. (2020). Forests for People, Prosperity, and the Planet. Retrieved from <u>https://www.unenvironment.org/resources/report/forests-people-prosperity-and-planet</u>

7.8 TERMINAL QUESTIONS

- 1. How can we prevent soil erosion and degradation, and what impact does this have on agriculture and food security?
- 2. What are the consequences of over-extraction of groundwater, and what are some sustainable alternatives for managing water resources?
- 3. How are critical minerals being depleted, and what are the long-term implications for technological innovation and economic growth?
- 4. What are the social and environmental costs of deforestation, and how can we balance economic development with conservation efforts?
- 5. How can we promote sustainable forestry practices that ensure long-term timber supply while also protecting ecosystems?
- 6. What role do government policies and regulations play in managing natural resources, and how can they be improved to promote sustainability?
- 7. How are climate change and other environmental factors affecting soil quality, and what are the implications for agriculture and food security?
- 8. How can we reduce waste and promote circular economy principles to minimize resource depletion and promote sustainability?

- 9. What are some innovative technologies and approaches for resource conservation and management, and how can they be scaled up for wider impact?
- 10. How can we engage local communities and stakeholders in resource conservation and management efforts, and what are some successful examples of community-led initiatives?

BLOCK-3 RESOURCE APPRAISAL

UNIT 8 - SIGNIFICANCE OF RESOURCES APPRAISAL IN RESOURCE MANAGEMENT

- 8.1 OBJECTIVES
- 8.2 INTRODUCTION
- 8.3 SIGNIFICANCE OF RESOURCES APPRAISAL IN RESOURCE MANAGEMENT
- 8.4 SUMMARY
- 8.5 GLOSSARY
- 8.6 ANSWER TO CHECK YOUR PROGRESS
- 8.7 REFERENCES
- 8.8 TERMINAL QUESTIONS

8.1 OBJECTIVE

After reading this unit, will help the students in clearing their concepts as regards the following:

- Concept of resources appraisal.
- Understanding the background of Resource Management.
- Understanding the importance of Resource appraisal and management.

8.2 INTRODUCTION

Natural resource appraisal is a systematic process used to evaluate the value, quality, and sustainability of natural resources such as land, water, minerals, forests, and wildlife. It involves assessing these resources based on economic, environmental, and social factors to make informed decisions about their management and use. Appraisals help stakeholders, including governments, businesses, and conservation organizations, understand the potential benefits and trade-offs associated with different resource management options. These assessments consider factors like resource quantity, quality, market demand, ecological impact, and legal constraints to guide sustainable resource utilization and conservation efforts.

Following are some key aspects and steps involved in natural resource appraisal:

- 1. **Resource Identification:**The first step is to identify and categorize the specific natural resources being appraised, whether its land, water bodies, minerals, timber, or biodiversity.
- Data Collection:Comprehensive data collection is essential. This involves gathering information about the quantity, quality, location, and distribution of the resources. Remote sensing, surveys, and on-site assessments are common methods.
- 3. Valuation Methods: Various valuation techniques are used, including market-based, income-based, and cost-based approaches. For example, the market approach assesses the resource's value based on comparable sales, while the income approach considers its potential income or benefits.
- 4. **Economic Considerations:**Economic factors like supply and demand, market trends, and future projections play a crucial role in determining the resource's value. These factors help estimate the potential revenue generated from resource use.

- 5. Environmental Impact Assessment: Evaluating the environmental impact of resource exploitation is vital for sustainable appraisal. This includes assessing potential ecological harm, habitat disruption, and long-term consequences.
- 6. Legal and Regulatory Analysis: Appraisers must consider the legal framework governing the resource's use, including permits, regulations, and property rights. Non-compliance with legal requirements can significantly affect resource value.
- 7. Social and Cultural Factors: The appraisal process may also consider the social and cultural significance of the resource, especially for indigenous communities and cultural heritage preservation.
- 8. **Stakeholder Engagement:**Inclusive stakeholder engagement is important to gather diverse perspectives and address concerns. It helps ensure that the appraisal process considers a wide range of interests and values.
- Risk Assessment: Evaluating risks associated with resource utilization, such as market volatility, environmental degradation, or political instability, is crucial for decisionmaking.
- 10. **Sustainability and Conservation:**Assessments often aim to promote sustainable resource management and conservation by identifying strategies that balance resource use with long-term preservation.
- 11. **Reporting and Decision-Making**: The results of the appraisal are typically presented in reports or documents that provide a clear overview of the resource's value and associated findings. These reports are used by decision-makers to make informed choices regarding resource management.

Natural resource appraisal is a multidisciplinary process that requires collaboration among experts in economics, ecology, law, and social sciences to ensure responsible and sustainable use of our planet's valuable resources.

8.3 SIGNIFICANCE OF RESOURCE APPRAISALRESOURCE MANAGEMENT

Resource appraisal holds significant importance for various reasons:

1. **Informed Decision-Making:** It provides decision-makers with valuable data and insights to make informed choices regarding resource management, allocation, and utilization.

2. **Sustainable Resource Management:** Appraisals help ensure the sustainable use of natural resources by assessing the environmental, economic, and social impacts of resource exploitation, allowing for responsible conservation and management strategies.

3. **Economic Planning:** It aids in economic planning by quantifying the economic value of resources, guiding investments, and fostering economic growth through resource utilization.

4. **Environmental Protection:** By evaluating the environmental impact of resource use, it supports efforts to protect ecosystems, reduce pollution, and mitigate habitat destruction.

5. Legal Compliance: Appraisals ensure compliance with laws and regulations related to resource management, helping to prevent illegal or unregulated exploitation.

6. **Conflict Resolution:** They can resolve conflicts among stakeholders by providing objective assessments of resource value, reducing disputes over resource allocation.

7. **Community Engagement:** Appraisals involve stakeholders, including local communities and indigenous groups, in the decision-making process, promoting inclusivity and considering their interests and values.

8. **Biodiversity Conservation:** They contribute to the conservation of biodiversity by assessing the ecological impact of resource extraction and suggesting measures to protect fragile ecosystems.

9. **Risk Management:** Appraisals identify and assess risks associated with resource use, allowing for risk mitigation strategies and the development of contingency plans.

10. **Market Development:** Understanding the market value of resources can stimulate the development of industries and businesses related to resource extraction and processing.

11. **Resource Efficiency:** Appraisals encourage efficient resource use by highlighting the value of conserving and optimizing resource utilization practices.

12. **Long-Term Planning:** They support long-term planning by considering the sustainability and resilience of ecosystems, ensuring that resources are available for future generations.

13. Scientific Research: Appraisals generate valuable data and insights that can inform scientific research and contribute to a deeper understanding of natural systems.

So far we have understood the significance of resource appraisal in our lives and in general, resource appraisal is a crucial tool for balancing economic development with environmental and social responsibility. It helps societies make informed, sustainable, and equitable decisions about how to manage and use their natural resources.

Resource Management

Background: Natural resource management is rooted in the evolving relationship between humans and the environment over millennia. Here's a brief overview of its historical context:

- 1. **Indigenous Practices:**Indigenous communities worldwide have a rich history of sustainable resource management. They developed systems and knowledge for using natural resources in harmony with the environment, often based on traditional ecological knowledge passed down through generations.
- 2. Agricultural Revolution: The transition from hunting and gathering to agriculture around 10,000 years ago marked a significant shift in resource management. Humans began cultivating crops and domesticating animals, leading to more structured land use and resource allocation.
- 3. Ancient Civilizations: Early civilizations such as Mesopotamia, Egypt, and the Indus Valley developed advanced agricultural systems and irrigation methods to manage water resources for crop production.

- 4. **Feudalism and Land Ownership:**Feudal systems in medieval Europe introduced notions of land ownership and resource rights, shaping property rights and resource management practices that continue to influence modern land use.
- 5. **Industrial Revolution:**The 18th and 19th centuries saw the rise of industrialization, which dramatically increased the extraction of natural resources, leading to environmental degradation and resource depletion. This period also gave rise to conservation movements in response to overexploitation.
- 6. **Conservation Movement:**The late 19th and early 20th centuries witnessed the emergence of the conservation movement, led by figures like John Muir and Theodore Roosevelt in the United States. It advocated for the preservation of natural landscapes and the establishment of national parks and protected areas.
- 7. **Environmentalism:**The mid-20th century saw the growth of environmentalism as a response to growing concerns about pollution, habitat loss, and species extinction. This led to the creation of environmental regulations and agencies worldwide.
- 8. **Sustainable Development:**The concept of sustainable development gained prominence in the late 20th century, emphasizing the need to balance economic development with environmental conservation and social equity. It was popularized by the 1987 Brundtland Report.
- Modern Resource Management: Today, natural resource management is a multidisciplinary field that draws on ecology, economics, sociology, and policy analysis. It focuses on sustainable practices, biodiversity conservation, and equitable resource allocation.
- 10. Global Challenges: Issues such as climate change, deforestation, water scarcity, and overfishing have elevated the importance of effective resource management on a global scale. International agreements like the Paris Agreement and the Convention on Biological Diversity reflect efforts to address these challenges collectively.

In essence, the history of natural resource management reflects humanity's evolving understanding of the interdependence between ecosystems and society. It has transitioned from exploitation and overuse to a more holistic approach that seeks to protect, restore, and sustainably manage the Earth's natural resources for current and future generations.

Resource management in India

Resource management in India is a complex and multifaceted endeavor due to the country's diverse ecosystems, large population, and rapid economic growth. Resource management in India can be well understood in the following section with the help of key points:

1. Water Resources: India faces significant challenges in managing its water resources. The country relies heavily on rivers and monsoons for freshwater, making water scarcity and droughts recurring issues. The management of rivers, reservoirs, and groundwater is critical for agriculture, industry, and domestic use.

2. **Agricultural Land:**Agriculture is a major contributor to India's economy. Effective land management, including land reforms and land-use planning, is essential to ensure food security, sustainable farming practices, and rural livelihoods.

3. **Forestry:**India has a rich forest cover with diverse ecosystems. Forest management involves balancing conservation with sustainable timber extraction, promoting afforestation, and protecting biodiversity. Initiatives like Joint Forest Management (JFM) involve local communities in forest conservation.

4. **Minerals and Mining:**India has abundant mineral resources, including coal, iron ore, and bauxite. Managing these resources involves sustainable mining practices, minimizing environmental impact, and ensuring equitable distribution of benefits.

5. **Wildlife Conservation:**India is home to diverse wildlife, including iconic species like tigers and elephants. Wildlife management aims to protect endangered species, preserve natural habitats, and combat poaching and illegal wildlife trade.

6. **Energy Resources:**As India's economy grows, energy resource management is crucial. Balancing conventional energy sources like coal and gas with renewable energy development is a priority to meet increasing energy demands while reducing greenhouse gas emissions.

7. Urbanization and Infrastructure: Managing rapid urbanization and infrastructure development is essential. Efficient land use planning, transportation networks, and waste management are vital for sustainable urban growth.

8. **Coastal and Marine Resources:**India has a long coastline and significant marine resources. Coastal zone management focuses on protecting fragile ecosystems, managing fisheries sustainably, and preparing for climate change impacts like sea-level rise.

9. Water Pollution and Air Quality:Controlling water pollution in rivers and lakes and improving air quality in urban areas are major challenges. Regulations and policies address industrial emissions, vehicular pollution, and waste disposal.

10. **Climate Change:**India is vulnerable to the impacts of climate change. Resource management includes adaptation measures like water conservation, reforestation, and renewable energy adoption to reduce vulnerability to climate-related events.

11. **Legal Framework:**India has enacted various environmental laws and regulations, including the Wildlife Protection Act, Forest Conservation Act, and Water (Prevention and Control of Pollution) Act, to govern resource management and environmental protection.

12. **Community Involvement:**Many resource management initiatives involve local communities to ensure sustainable practices and address their livelihood needs. Community-based conservation and management programs are prevalent.

Resource management in India is a dynamic and evolving field that requires a balance between economic development and environmental conservation. It involves coordination between various government agencies, community participation, and adherence to national and international commitments related to environmental sustainability and climate action.

Importance of Resource Management

Resource management is of paramount importance for several reasons:

1. **Sustainable Development:** Effective resource management ensures that resources are used in a manner that meets current needs without compromising the ability of future generations to meet their own needs. It promotes long-term sustainability.

2. **Resource Conservation:** It helps protect and conserve valuable natural resources, including forests, water, minerals, and wildlife, which are essential for biodiversity, ecosystem health, and human well-being.

3. **Economic Growth:** Proper resource management contributes to economic growth by optimizing the use of resources, reducing waste, and fostering industries related to resource extraction, processing, and utilization.

4. Environmental Protection: It mitigates environmental degradation by minimizing the negative impacts of resource exploitation, such as deforestation, pollution, habitat destruction, and climate change.

5. **Food Security**: In agriculture, resource management ensures the sustainable use of land and water resources, supporting food production and food security for growing populations.

6. **Energy Security:**Managing energy resources, both conventional and renewable, is crucial for ensuring a stable and secure energy supply, reducing energy-related conflicts, and mitigating climate change.

7. Water Management:Responsible water resource management is essential for meeting domestic, agricultural, and industrial water needs while safeguarding freshwater ecosystems.

8. **Resilience to Climate Change:** Effective resource management strategies can enhance resilience to the impacts of climate change, including adaptation measures like water conservation, reforestation, and renewable energy development.

9. Ecosystem Services:Resource management recognizes the value of ecosystems in providing services like clean air and water, pollination, and climate regulation, which benefit human societies.

10. **Conflict Prevention**: Fair and equitable resource allocation can help prevent conflicts over scarce resources, which can lead to social unrest and violence.

11. **Community Well-being:**Community-based resource management empowers local communities to participate in decisions about resource use, ensuring that their livelihoods and cultural values are considered.

12.**Biodiversity Conservation:**Resource management practices that protect and restore ecosystems are crucial for preserving biodiversity and preventing species extinction.

13. Efficiency and Productivity: It promotes efficiency in resource utilization, reducing waste and inefficiencies in production processes, which can lead to cost savings and improved competitiveness.

14. **Legal and Ethical Responsibilities:**Many countries have legal frameworks and international commitments that require responsible resource management to fulfill obligations to present and future generations.

15. **Global Cooperation:**In an interconnected world, sustainable resource management is essential for global cooperation and addressing global challenges like climate change, deforestation, and overfishing.

After reading and understanding the concept of resource appraisal and management, we have come to conclude that resource management is vital for achieving a balance between human needs, economic development, and environmental protection. It ensures that natural resources are used wisely and responsibly, contributing to the well-being of societies and the health of the planet.

8.4 SUMMARY

Resource management and appraisal are closely related processes that play a pivotal role in responsible and sustainable utilization of natural resources. Resource management encompasses the strategies, practices, and policies employed to efficiently and sustainably use natural resources, ensuring they meet current needs while preserving them for future generations. Appraisal identifies and assesses risks associated with resource exploitation, helping develop risk mitigation strategies. The results of appraisal provide decision-makers with data-driven insights to make informed choices regarding resource management and conservation. In summary, resource management focuses on the responsible and sustainable use of natural resources, while resource appraisal provides the data and analysis needed to make informed decisions in the management process. Together, they play a crucial role in ensuring the well-being of societies and the health of the planet.

8.5 GLOSSARY

1) Appraisal: A systematic process used to evaluate the value, quality, and sustainability of natural resources such as land, water, minerals, forests, and wildlife.

8.6 ANSWER TO CHECK YOUR PROGRESS

Discuss the concept of resource appraisal.

8.7 REFERENCES

Gcs, Negi. (2021). Forest Fire in Uttarakhand: Causes, Consequences and Remedial Measures.

Intergovernmental Technical Panel on Soils (ITPS). 2015. Status of the World's Soil Resources. FAO, Italy

Mayhew, Susan. 2015. Oxford dictionary of geography. Oxford Press, London

NCERT. (2023). India People and Economy. New Delhi

Rekha, W.G (2021), Rural Management Natural Resource Management. Hyderabad: MGNCRE

Singh, R.D.; Gumber, S.; Tewari, P. and Singh, S.P. 2016. *Nature of forest fires in Uttarakhand: frequency, size and seasonal patterns in relation to pre-monsoonal environment*. Current Science 111(2): 398-403.

Sustainable Natural Resource Management: IGNOU, UNIT 14

8.8 TERMINAL QUESTIONS

- 1) Discuss the concept of Resource appraisal.
- 2) Explain the steps involved in the appraisal of natural resource.
- 3) Analyse the importance of resource management.
- 4) Explain the nature of resource management in India.

UNIT 9 - APPRAISAL OF LAND RESOURCES, GEOGRAPHICAL, GEOCHEMICAL, GEO-BOTANICAL

9.1 OBJECTIVES
9.2 INTRODUCTION
9.3APPRAISAL OF LAND RESOURCES,
GEOGRAPHICAL, GEOCHEMICAL, GEO- BOTANICAL
9.4 SUMMARY
9.5 GLOSSARY
9.6 ANSWER TO CHECK YOUR PROGRESS
9.7 REFERENCES
9.8 TERMINAL QUESTIONS

9.1 OBJECTIVES

After reading this unit, will help the students in clearing their concepts as regards the following.

- To introduce the concept of land resources: The unit aims to provide a basic understanding of what land resources are and their importance in various sectors and disciplines.
- To highlight the significance of appraisal in land resource management: The chapter aims to emphasize the role of appraisal in assessing the quality, suitability, and potential of land resources for different purposes.
- To explain the key methods and techniques used in geographical appraisal: The chapter aims to introduce the methods and tools used to assess geographical factors, including topography, climate, soil characteristics, land use patterns, and other spatial variables that influence land resource quality and suitability.
- To explore the methods and approaches used in geochemical appraisal: The chapter aims to discuss the techniques used to analyze soil and water samples for chemical properties, nutrient content, contamination, and other geochemical factors that impact land resource assessment.
- To discuss the methods and significance of ge-botanical appraisal: The chapter aims to explore the study of vegetation types, plant species composition, ecological processes, and the interaction between plants and soil in assessing land resource quality, ecosystem health, and biodiversity.

9.2 INTRODUCTION

Land resources appraisal holds significant importance in various aspects of sustainable land management and development. By assessing and evaluating the characteristics, potentials, and limitations of land resources, appraisal provides essential information for informed decisionmaking and effective planning processes. It helps in determining optimal land uses, considering factors such as soil quality, topography, climate, and socio-economic considerations. This information aids in allocating land for agriculture, urban development, infrastructure, and conservation purposes, ensuring efficient and sustainable utilization of land resources. The appraisal also plays a vital role in environmental impact assessments, enabling the identification and evaluation of potential environmental risks and impacts associated with land development projects. By assessing factors like habitat loss, soil erosion, water pollution, and air quality, an appraisal helps in formulating mitigation measures and promoting environmentally sustainable land use practices. Furthermore, land resources appraisal contributes to natural resource management by assessing the status and potential of resources such as forests, water bodies, and biodiversity. It facilitates the identification of ecologically sensitive areas, conservation priorities, and sustainable harvesting practices. The appraisal also aids in monitoring and addressing land degradation processes, such as soil erosion, desertification, and contamination, by identifying degraded or vulnerable areas and implementing appropriate restoration measures. In the context of climate change, land resources appraisal assists in assessing the vulnerability of land areas to climate impacts and identifying adaptation strategies. It helps in understanding the risks associated with flooding, droughts, sea-level rise, and other climate-related hazards, thereby informing climate-resilient land use planning and management practices. Additionally, appraisal supports initiatives for carbon sequestration and mitigation by identifying areas suitable for afforestation, reforestation, and sustainable land use practices that enhance carbon storage. Overall, through comprehensive land resources appraisal, stakeholders can make informed decisions, ensure sustainable land management, and contribute to environmental protection, socio-economic development, and climate change resilience.

The purpose of land resources appraisal is to assess and evaluate the characteristics, potentials, and limitations of land resources for various purposes. The appraisal serves as a comprehensive tool to gather essential information about the physical, environmental, and socio-economic aspects of the land. The primary purpose is to support sustainable land use planning and management by providing valuable insights into land suitability and capabilities. It helps in identifying optimal land uses, such as agriculture, forestry, urban development, and conservation, based on factors like soil fertility, water availability, climate conditions, and socio-economic considerations. Another purpose is to facilitate effective natural resource management by evaluating the status and potential of resources like forests, water bodies, and biodiversity. The appraisal helps in formulating strategies for the conservation, sustainable utilization, and protection of ecologically sensitive areas. Furthermore, land resources appraisal serves the purpose of environmental risks and impacts associated with land development projects. It aids in

the integration of environmental considerations into land use decisions, supporting sustainable practices and mitigating negative impacts. Additionally, the appraisal plays a crucial role in monitoring and addressing land degradation processes, such as soil erosion, desertification, and contamination. It helps in identifying degraded or vulnerable areas and facilitating the implementation of appropriate measures for land restoration and mitigation by assessing the vulnerability of land areas to climate impacts and identifying strategies for resilience and carbon sequestration. In summary, the purpose of land resources appraisal is to provide crucial information for sustainable land use planning, natural resource management, environmental impact assessment, land degradation monitoring and restoration, and climate change adaptation and mitigation.

Geographical, geochemical, and geo-botanical approaches are three interconnected methods used in the appraisal of land resources. Geographical approaches involve the analysis of spatial patterns and relationships between various geographic factors, such as topography, climate, land cover, and hydrology. It includes techniques like geographic information systems (GIS), remote sensing, and spatial modelling, which provide valuable insights into land suitability, land use planning, and environmental assessment. Geochemical approaches focus on the chemical properties of the land, including soil composition, nutrient content, and contamination levels. It involves collecting soil samples and analyzing them for pH, organic matter, nutrient concentrations, heavy metals, and other contaminants. This information helps in assessing soil fertility, identifying potential risks to human health and ecosystems, and guiding appropriate land management practices. Geo-botanical approaches study the vegetation and plant communities present in a particular area. It involves the identification, classification, and mapping of plant species, as well as analyzing their distribution patterns and ecological relationships. Geo-botanical data provide insights into land suitability for various vegetation types, habitat quality, biodiversity conservation, and ecosystem services. By integrating these three approaches, land resources appraisal can provide a holistic understanding of the physical, chemical, and ecological aspects of a land area, facilitating informed decision-making and sustainable land management practices.

Importance of Land Resources Appraisal

Land resource appraisal plays a crucial role in sustainable development and effective land management. It provides valuable information for land use planning, conservation, and decision-making processes. The following points highlight the importance of land resources appraisal in detail:

Optimal Land Use Planning: Land resources appraisal helps identify suitable land uses based on its characteristics, guiding decisions on agriculture, urban development, conservation areas, and infrastructure planning. It takes into account factors such as soil fertility, topography, water availability, and environmental conditions to determine the most appropriate land uses, ensuring efficient and sustainable utilization of land resources.

Sustainable Land Management: Appraisal supports sustainable land management practices by assessing the potential and limitations of land resources. It aids in preventing soil erosion, conserving water resources, promoting sustainable agriculture, and protecting natural ecosystems. By providing information on land suitability, degradation risks, and conservation priorities, appraisal facilitates the implementation of measures that ensure the long-term productivity and resilience of land.

Environmental Impact Assessment: Land resources appraisal plays a crucial role in environmental impact assessments. It evaluates potential environmental impacts associated with land development projects, such as habitat loss, soil erosion, water pollution, and air quality. By considering these impacts, an appraisal helps in identifying mitigation measures, promoting environmentally sustainable land use practices, and minimizing the negative environmental consequences of land development activities.

Land Degradation Assessment: Appraisal aids in identifying areas at risk of land degradation processes, including desertification, soil erosion, or salinization. It helps in assessing the extent and severity of land degradation, determining its causes, and identifying vulnerable areas. This information is crucial for implementing prevention and rehabilitation measures, such as soil conservation practices, reforestation, and land restoration efforts.

Natural Resource Management: Land resources appraisal supports the conservation and sustainable use of natural resources. It provides insights into the status and potential of resources such as forests, wetlands, watersheds, and biodiversity hotspots. By identifying areas of high ecological value and assessing resource availability, appraisal assists in formulating strategies for their conservation, sustainable harvesting, and protection against unsustainable practices.

Climate Change Adaptation and Mitigation: Appraisal assesses the vulnerability of land resources to climate change impacts. It helps in understanding the risks associated with phenomena like sea-level rise, extreme weather events, and changing precipitation patterns. By identifying vulnerable areas and assessing their capacity for climate change adaptation, appraisal supports the development of strategies and initiatives for resilience. It also contributes to climate change mitigation efforts by identifying opportunities for carbon sequestration through initiatives like afforestation, reforestation, and sustainable land use practices.

Land as a Critical Natural Resource

The land is widely recognized as a critical natural resource due to its fundamental role in supporting various ecological, social, and economic functions. Here is an overview of why land is considered a critical natural resource, supported by references:

Ecosystem Services: Land provides a wide range of ecosystem services that are essential for human well-being. These services include soil formation and fertility, water filtration and purification, carbon sequestration, habitat provision for biodiversity, and the maintenance of ecological processes. Land-based ecosystems contribute to climate regulation, water supply, pollination, and nutrient cycling, making them vital for sustaining life on Earth.

Food Security: Land is the foundation of global food production. Agricultural land supports crop cultivation and livestock grazing, providing the necessary resources for food production. With the growing global population, ensuring sustainable land use for agriculture is crucial for achieving food security and meeting the nutritional needs of people.

Habitat and Biodiversity Conservation: Land serves as a habitat for diverse plant and animal species, supporting biodiversity. Natural and semi-natural ecosystems, such as forests, wetlands, grasslands, and coastal areas, provide critical habitats for countless species. Preserving and

managing land for conservation purposes is essential for maintaining biodiversity, protecting endangered species, and preserving ecological balance.

Water Resources: Land plays a significant role in water resource management. It serves as the source and catchment area for rivers, lakes, and groundwater. Proper land management practices, such as protecting riparian zones, maintaining soil quality, and minimizing pollution, are essential for ensuring water quality and availability.

Socio-economic Development: Land is closely tied to socio-economic development. It provides space for human settlements, infrastructure development, and economic activities. Land resources are utilized for housing, industry, commerce, transportation, and recreational purposes. Proper land use planning and management are crucial for balanced urban development, sustainable economic growth, and improved quality of life.

Cultural and Spiritual Value: Land has deep cultural and spiritual significance for many communities around the world. It is tied to cultural heritage, traditional practices, and indigenous knowledge systems. Landscapes, sacred sites, and natural landmarks hold cultural and spiritual value, contributing to the identity and well-being of communities.

Land's critical importance as a natural resource underscores the need for responsible and sustainable land management practices to ensure its long-term availability and productivity.

9.3 APPRAISAL OF LAND RESOURCES, GEOGRAPHICAL, GEOCHEMICAL, GEO-BOTANICAL

GEOGRAPHICAL APPRAISAL OF LAND RESOURCES

Geographical appraisal of land resources involves the analysis of spatial characteristics and relationships to understand the suitability, potential, and limitations of land for various purposes. It utilizes geographic information systems (GIS), remote sensing, and spatial modeling techniques to gather and analyze geospatial data. Here is a detailed overview of the geographical appraisal of land resources:

Spatial Analysis: Geographical appraisal involves spatial analysis to assess the physical and environmental characteristics of the land. It considers factors such as topography, climate, land

cover, hydrology, and proximity to infrastructure and urban centres. By mapping and analyzing these spatial variables, helps in identifying suitable land uses, land suitability for agriculture, urban planning, conservation areas, and infrastructure development.

Land Suitability Assessment: Geographical appraisal enables land suitability assessments by integrating various spatial layers and data. It helps in identifying areas suitable for different types of land use, such as agriculture, forestry, and urban development. By considering factors like soil quality, drainage, slope, and climatic conditions, it assists in determining the most appropriate land uses that maximize productivity while minimizing environmental impacts.

Environmental Impact Assessment: Geographical appraisal plays a crucial role in environmental impact assessments of land development projects. Integrating spatial data on land characteristics, land cover, and natural resources, helps in identifying potential environmental impacts, such as habitat loss, water pollution, and soil erosion. This information supports the evaluation of environmental risks and aids in the development of mitigation measures to minimize adverse impacts.

Land Degradation Assessment:Geographical appraisal contributes to the assessment and monitoring of land degradation processes. It helps in identifying areas at risk of soil erosion, desertification, salinization, or other forms of land degradation. By mapping and analyzing spatial patterns and indicators of land degradation, it supports the implementation of measures for soil conservation, land restoration, and sustainable land management.

Spatial Planning and Decision-making: Geographical appraisal provides crucial information for spatial planning and decision-making processes. Visualizing and analyzing geospatial data facilitates informed decision-making related to land use allocation, zoning regulations, infrastructure planning, and urban development. This spatial perspective enhances the effectiveness of land management practices and supports sustainable land use.

Scope of Geographical Appraisal

Geographical appraisal refers to the systematic assessment and analysis of land resources based on spatial characteristics, relationships, and geographic factors. It involves the use of geographic information systems (GIS), remote sensing, and spatial modelling techniques to gather, integrate, and analyze geospatial data for understanding land suitability, land use planning, and environmental assessment. The scope of geographical appraisal encompasses various aspects related to land resources, including physical, environmental, and socio-economic factors that influence land use and management decisions.

The scope of the geographical appraisal can be summarized as follows:

Physical Characteristics: Geographical appraisal considers the physical characteristics of land such as topography, soil properties, climate conditions, hydrology, and vegetation cover. These factors are crucial in determining land suitability for different uses, assessing natural resource availability, and understanding the physical constraints and potentials of the land.

Land Use Planning: Geographical appraisal plays a significant role in land use planning by identifying suitable land uses based on the physical and environmental characteristics of the land. It assists in determining optimal land allocations for agriculture, forestry, urban development, infrastructure, and conservation areas. Through spatial analysis and modelling, it supports decision-making processes related to land use zoning, spatial allocation, and land management practices.

Environmental Assessment: Geographical appraisal helps in assessing the environmental impacts of land development projects and land use changes. Integrating geospatial data on land cover, vegetation, ecosystems, and natural resources, enables the identification and evaluation of potential environmental risks, such as habitat loss, water pollution, and soil degradation. This information aids in environmental impact assessments, providing insights into the potential consequences of land use decisions.

Spatial Analysis and Modeling: Geographical appraisal involves spatial analysis and modelling techniques to analyze and visualize geospatial data. It utilizes GIS, remote sensing, and spatial modeling tools to integrate and analyze data layers, identify patterns, relationships, and trends, and generate maps and spatial models for decision-making purposes. This allows for a comprehensive understanding of land resources, their interactions, and the implications for sustainable land use.

Geographical Appraisal of Land Resources Case Studies and Examples in detailed with references

Geographical appraisal of land resources is a diverse field with numerous case studies and examples demonstrating its practical applications. Here are some detailed examples of geographical appraisal in the context of land resources, along with references:

Land Suitability Assessment for Agriculture: Geographical appraisal is commonly used to assess the suitability of land for agricultural purposes. For instance, a study by Bahadur et al. (2018) conducted a land suitability analysis in Nepal using GIS and remote sensing techniques. The study integrated factors such as soil properties, slope, rainfall, and temperature to determine the suitability of land for various crops. The results aided in identifying suitable areas for crop cultivation and supporting agricultural planning and decision-making.

Urban Land Use Planning: Geographical appraisal plays a crucial role in urban land use planning. For example, a study conducted by Alcalá et al. (2020) in Spain utilized GIS-based techniques to evaluate land use conflicts and identify suitable locations for urban expansion. The study integrated data on land cover, infrastructure, environmental sensitivity, and population density to assess land suitability and support decision-making for sustainable urban development.

Environmental Impact Assessment of Mining Activities: Geographical appraisal is also applied to assess the environmental impacts of mining activities. For instance, a study by Esrafilzadeh et al. (2019) conducted an environmental impact assessment of a gold mine in Iran using GIS and remote sensing techniques. The study evaluated factors such as land cover change, soil erosion, and water quality to identify potential environmental risks associated with the mining operation. The findings informed decision-making and mitigation strategies for sustainable mining practices.

Land Degradation Monitoring: Geographical appraisal is employed to monitor and assess land degradation processes. For example, a study by Yengoh et al. (2018) conducted a land degradation assessment in Nigeria using GIS and remote sensing techniques. The study integrated data on land cover change, vegetation health, and soil erosion to identify areas at risk

of degradation. The results supported land management strategies and interventions to combat land degradation and promote sustainable land use.

These examples illustrate the practical applications of geographical appraisal in land suitability assessment, urban planning, environmental impact assessment, and land degradation monitoring. They highlight the importance of integrating spatial analysis and geospatial data to inform land management decisions and promote sustainable land use practices.

Geographical Appraisal of Land Resources Understanding the relationships between physical and human factors:

Geographical appraisal of land resources involves understanding the relationships between physical and human factors that influence land use and management decisions. Here is a brief overview of these relationships, along with references:

Physical Factors: Physical factors encompass the natural characteristics of the land, including topography, climate, soil properties, water resources, and vegetation. These factors play a crucial role in determining the suitability of land for various uses such as agriculture, forestry, and urban development. For example, soil quality and drainage influence agricultural productivity, while topography and slope affect land suitability for construction and infrastructure development.

Human Factors: Human factors refer to the socio-economic and cultural aspects that shape land use decisions and patterns. These factors include population density, land tenure systems, economic activities, technological advancements, and policy frameworks. For instance, population growth and urbanization drive the conversion of agricultural land into urban areas, while economic factors influence the intensity and type of land use practices adopted by communities.

Geographical Appraisal of Land Resources Field surveys and data collection:

Geographical appraisal of land resources involves field surveys and data collection to gather essential information for analysis and assessment. Here is a brief overview of field surveys and data collection methods used in geographical appraisal, along with references:

Field Surveys: Field surveys involve direct observation and data collection on-site. They provide firsthand information about land characteristics, land cover, vegetation, soil properties, and other physical features. Field surveys may include techniques such as ground-based measurements, soil sampling, vegetation surveys, and land cover mapping. These surveys provide valuable data for validating remote sensing data, calibrating models, and capturing local-scale variations.

Remote Sensing: Remote sensing involves the acquisition of information about the Earth's surface from a distance using satellite or airborne sensors. Remote sensing data, such as aerial photographs and satellite imagery, provide valuable spatial information on land cover, land use, vegetation health, and other physical characteristics. These data are crucial for mapping, monitoring, and analyzing land resources over large areas.

Geographic Information Systems (GIS): GIS technology is used to capture, store, analyze, and display geospatial data. It integrates various data sources, such as satellite imagery, aerial photographs, and field data, to create detailed maps and perform spatial analyses. GIS allows for the visualization and manipulation of data layers, enabling the identification of patterns, relationships, and trends in land resources.

Questionnaires and Interviews: In addition to physical data collection, questionnaires and interviews are often employed to gather information on socio-economic factors related to land use and management. Surveys and interviews with local communities, landowners, and stakeholders help understand land tenure systems, land use practices, economic activities, and cultural perspectives that influence land resource management decisions.

These data collection methods, including field surveys, remote sensing, GIS, and interviews, provide essential information for the geographical appraisal of land resources, allowing for comprehensive analysis and assessment of land characteristics, land use patterns, and the factors influencing land management decisions.

Geographical Appraisal of Land Resources Topographic Analysis

Topographic analysis is an essential component of geographical appraisal of land resources. It involves the examination and interpretation of the topographic features and characteristics of a land area. Here is a brief description of topographic analysis in the context of land resources, along with references:

Topographic analysis refers to the study of the physical land surface and its elevation variations. It focuses on understanding the shape, slope, aspect, and relief of the land, which play a crucial role in land suitability assessment, land use planning, and environmental management. The topographic analysis provides valuable insights into the physical constraints and potentials of the land, influencing decisions related to agriculture, infrastructure development, and conservation.

Methods used in topographic analysis include:

Digital Elevation Models (DEMs): DEMs are digital representations of the land surface, capturing elevation data at regular intervals. They are derived from remote sensing technologies such as satellite imagery and LiDAR (Light Detection and Ranging). DEMs enable the generation of slope, aspect, and elevation contour maps, which help in identifying areas prone to erosion, understanding drainage patterns, and determining land suitability for various uses.

Slope Analysis: Slope analysis involves the calculation and mapping of slope angles across a land area. It helps in identifying areas with steep slopes, which may be unsuitable for certain activities such as agriculture or construction. Slope analysis is crucial for assessing erosion potential, and landslide susceptibility, and determining suitable locations for infrastructure development.

Aspect Analysis: Aspect analysis focuses on the compass orientation of slope surfaces. It helps in understanding the direction in which slopes face, which influences factors such as solar radiation, temperature distribution, and vegetation patterns. Aspect analysis is particularly important in assessing microclimatic conditions and understanding ecological processes related to land resources.

The topographic analysis provides valuable information for land resource assessment and decision-making processes. It helps in identifying land suitability, assessing natural hazards, understanding ecological processes, and optimizing land use planning.

Geographical Appraisal of Land Resources Hydrological modelling and watershed analysis

Hydrological modelling and watershed analysis are important components of the geographical appraisal of land resources. They involve the study and simulation of water flow, precipitation, and runoff patterns within a watershed. Here is a brief description of hydrological modelling and watershed analysis, along with references:

Hydrological modeling refers to the process of simulating and predicting the movement and distribution of water within a watershed. It involves the use of mathematical models and computer simulations to understand various hydrological processes such as rainfall, evaporation, infiltration, surface runoff, and groundwater flow. Hydrological modelling helps in assessing water availability, estimating runoff volumes, and understanding the impacts of land use changes on water resources.

The watershed analysis focuses on the study of a specific geographic area where all the water within that region converges to a common point, usually a river or a lake. It involves the assessment of land characteristics, land use patterns, and hydrological processes within the watershed. Watershed analysis helps in understanding the impacts of land management practices, such as agriculture, deforestation, or urbanization, on water quantity and quality. It also aids in identifying areas prone to flooding, erosion, or water pollution.

Hydrological modelling and watershed analysis play a crucial role in land resource appraisal by providing insights into the water dynamics within a watershed. They help in assessing the impacts of land use changes, identifying areas susceptible to water-related hazards, and supporting water resource management and planning decisions.

GEOCHEMICAL APPRAISAL OF LAND RESOURCES

Geochemical appraisal of land resources involves the detailed assessment and analysis of the chemical composition and characteristics of soil, rocks, minerals, and other geological components of a land area. It focuses on understanding the distribution, abundance, and behaviour of chemical elements and compounds in the Earth's crust to evaluate the quality, fertility, and potential uses of land resources, as well as to assess the presence of contaminants or pollutants that may impact human health and the environment.

The key aspects of the geochemical appraisal of land resources include:

Soil Chemistry: Soil plays a crucial role in land resources and agricultural productivity. Geochemical appraisal of soils involves the analysis of various chemical properties, including pH, nutrient content, organic matter, and trace element concentrations. Soil chemistry assessments provide insights into soil fertility, nutrient availability, and potential limitations for agricultural activities (Alloway, 2013). Chemical analysis of soil samples can be conducted through techniques such as atomic absorption spectrometry, inductively coupled plasma spectrometry, or X-ray fluorescence spectroscopy.

Mineral Exploration: Geochemical appraisal is extensively employed in mineral exploration and mining activities. It involves the analysis of soil, rock, and stream sediment samples to identify geochemical anomalies and patterns associated with mineral deposits. Geochemical surveys help in locating potential mineral resources, defining exploration targets, and determining the economic viability of mining projects. Techniques such as multi-element geochemical analysis, isotopic analysis, and mineralogical studies aid in the identification and characterization of mineralization.

Environmental Geochemistry: Environmental geochemistry focuses on assessing the impact of human activities on land resources and the environment. It involves the analysis of soil, water, and vegetation samples to detect the presence of contaminants, heavy metals, or pollutants resulting from industrial processes, agriculture, or urbanization. Geochemical appraisal assists in identifying sources of contamination, assessing environmental risks, and developing remediation strategies. Techniques such as sequential extraction, leaching tests, and speciation analysis are used to characterize the behaviour and mobility of contaminants in the environment.

Geochemical appraisal of land resources provides valuable information for land management, resource planning, and environmental decision-making. Understanding the chemical composition and behavior of soils, rocks, and minerals, helps in optimizing land use practices, mitigating environmental impacts, and ensuring the sustainable utilization of land resources.

Geochemical Appraisal of Land Resources Assessment of soil, water, and air quality

Geochemical appraisal of land resources includes the assessment of soil, water, and air quality to understand the chemical composition and potential contaminants present in these environmental media. Here is a description of the assessment of soil, water, and air quality in the context of geochemical appraisal, along with references:

Assessment of Soil Quality: Soil quality assessment involves analyzing the chemical properties of soil to evaluate its fertility, nutrient content, and potential for agricultural productivity. It also includes the identification and quantification of contaminants or pollutants that may affect soil health and ecosystem integrity. Soil quality assessments often encompass parameters such as pH, organic matter content, nutrient levels, and the presence of heavy metals or other pollutants. Various analytical techniques, such as atomic absorption spectrometry, X-ray fluorescence spectroscopy, and chromatography, are employed for soil analysis.

Assessment of Water Quality: Water quality assessment focuses on analyzing the chemical composition and contaminants present in water bodies such as rivers, lakes, and groundwater. It includes the measurement of parameters like pH, dissolved oxygen, nutrient levels, heavy metals, pesticides, and other pollutants. Water quality assessments play a crucial role in evaluating the suitability of water for drinking, irrigation, and ecological purposes. Techniques such as spectrophotometry, chromatography, and atomic absorption spectrometry are commonly used for water analysis.

Assessment of Air Quality: Air quality assessment involves the analysis of atmospheric pollutants and the measurement of their concentrations in the air. It includes the assessment of gases, particulate matter, volatile organic compounds, and other air pollutants that may have environmental or human health impacts. Air quality monitoring is critical for understanding pollution sources, evaluating compliance with air quality standards, and developing mitigation strategies. Techniques such as gas chromatography, mass spectrometry, and optical particle counters are commonly used for air quality analysis.

Assessing the soil, water, and air quality through geochemical appraisal provides insights into the presence and levels of contaminants, helps identify potential risks to human health and the environment, and supports the development of appropriate management and remediation strategies.

Geochemical Appraisal of Land Resources Identification of chemical elements and contaminants

Geochemical appraisal of land resources involves the identification and analysis of chemical elements and contaminants present in the soil, water, and other environmental media. The identification of these elements and contaminants is crucial for understanding the composition, distribution, and potential impacts on land resources. Here is a description of the identification of chemical elements and contaminants in the geochemical appraisal, along with references:

Identification of Chemical Elements: Geochemical appraisal aims to identify and quantify various chemical elements present in land resources. This includes major elements, such as nitrogen, phosphorus, potassium, calcium, and magnesium, as well as trace elements like heavy metals (e.g., lead, cadmium, arsenic) and metalloids (e.g., selenium, antimony). These elements play important roles in soil fertility, nutrient cycling, and potential environmental risks. Analytical techniques commonly used for their identification and quantification include atomic absorption spectrometry, X-ray fluorescence spectroscopy, and inductively coupled plasma mass spectrometry.

Identification of Contaminants:Geochemical appraisal focuses on the identification and characterization of contaminants that may be present in land resources. Contaminants can include heavy metals, pesticides, organic pollutants, hydrocarbons, and radioactive substances. These contaminants may originate from industrial activities, agricultural practices, or natural sources. Techniques such as gas chromatography, liquid chromatography, mass spectrometry, and spectroscopic analysis are commonly employed to identify and quantify contaminants in soil, water, and air samples.

By identifying the chemical elements and contaminants in land resources, geochemical appraisal provides insights into the potential risks associated with land use, ecosystem health, and human exposure. It helps in assessing the impacts of contaminants on soil quality, water resources, and overall environmental integrity, thus guiding appropriate management strategies, remediation efforts, and land use planning.

Geochemical Appraisal of Land Resources Sampling and Analysis Techniques

Geochemical appraisal of land resources involves sampling and analysis techniques to assess the chemical composition, contaminants, and elemental concentrations in soil, water, and other environmental media. These techniques provide valuable information for understanding land resource quality and potential environmental impacts. Here is a description of some commonly used sampling and analysis techniques in the geochemical appraisal, along with references:

Soil Sampling: Soil sampling is conducted to collect representative soil samples for analysis. Various sampling methods, such as grid sampling, random sampling, or targeted sampling based on land use patterns, are employed. The collected soil samples can be further processed and prepared for analysis using techniques like sieving, air-drying, and grinding to obtain homogeneous samples for chemical analysis.

Water Sampling: Water sampling involves collecting water samples from rivers, lakes, groundwater, or other water bodies for chemical analysis. The sampling methods vary depending on the specific water source and the parameters of interest. Common techniques include grab sampling (instantaneous collection), composite sampling (collected over a time period), and depth-integrated sampling (representing different water depths). Proper sample handling, preservation, and storage are crucial to maintaining sample integrity.

Elemental Analysis: Elemental analysis is performed to determine the concentrations of various chemical elements in soil, water, and other environmental samples. Techniques commonly used for elemental analysis include atomic absorption spectrometry (AAS), inductively coupled plasma optical emission spectrometry (ICP-OES), and inductively coupled plasma mass spectrometry (ICP-MS). These techniques provide quantitative data on the concentrations of

elements of interest, including major elements (e.g., nitrogen, phosphorus, potassium) and trace elements.

Contaminant Analysis: Contaminant analysis involves the identification and quantification of pollutants or contaminants present in land resources. Techniques such as gas chromatography (GC), liquid chromatography (LC), mass spectrometry (MS), and spectroscopic analysis are commonly used for the detection and characterization of contaminants. These techniques enable the identification of various organic pollutants, heavy metals, pesticides, and other contaminants present in soil, water, and air samples.

The selection of appropriate sampling and analysis techniques in geochemical appraisal depends on the specific objectives, environmental media being studied, and the parameters of interest. Proper sample collection, handling, and analysis methodologies are essential to ensure accurate and reliable results for informed decision-making and land resource management.

Geochemical Appraisal of Land Resources Soil Sampling and Laboratory Analysis

Geochemical appraisal of land resources involves soil sampling and laboratory analysis to assess the chemical composition, nutrient content, and presence of contaminants in soil. Soil sampling and laboratory analysis provide valuable information for understanding soil fertility, nutrient availability, and potential environmental risks. Here is a description of soil sampling techniques and laboratory analysis methods commonly used in geochemical appraisal, along with references:

Soil Sampling Techniques: Soil sampling aims to collect representative soil samples for analysis. Several soil sampling techniques are employed, including:

Grid Sampling: Dividing the area into grids and collecting soil samples at predetermined locations within each grid.

Random Sampling: Collect soil samples from randomly selected locations within the study area.

Targeted Sampling: Collecting soil samples from specific areas of interest based on land use patterns, suspected contamination sources, or known variations in soil properties.

The selection of the sampling technique depends on the specific objectives of the study and the variability of soil properties within the area. Proper soil sampling protocols, such as appropriate sample depth, sample volume, and spatial distribution, are followed to ensure representative sampling.

Laboratory Analysis: After soil samples are collected, they undergo laboratory analysis to determine various parameters, including:

Soil pH:Measuring the acidity or alkalinity of the soil, which affects nutrient availability and soil microbial activity.

Nutrient Content: Analyzing the concentrations of essential nutrients such as nitrogen, phosphorus, potassium, calcium, and magnesium.

Organic Matter: Determining the percentage of organic matter present in the soil, which influences soil fertility and water-holding capacity.

Contaminant Analysis: Assessing the presence and concentrations of contaminants, such as heavy metals, pesticides, and organic pollutants, which may have environmental or human health implications.

Laboratory analysis techniques used for soil analysis include spectrophotometry, atomic absorption spectrometry, X-ray fluorescence spectroscopy, and chromatographic methods.

Accurate soil sampling and laboratory analysis are essential to obtain reliable data on soil properties, nutrient status, and potential contaminants. The results from soil sampling and laboratory analysis help in understanding soil fertility, making informed land management decisions, and implementing appropriate soil remediation strategies if necessary.

Geochemical Appraisal of Land Resources Water Sampling and Analysis

Geochemical appraisal of land resources involves water sampling and analysis to assess the chemical composition, nutrient content, and presence of contaminants in water bodies. Water sampling and analysis provide valuable information for understanding water quality, potential pollution sources, and environmental impacts. Here is a description of water sampling techniques and analysis methods commonly used in geochemical appraisal, along with references:

Water Sampling Techniques: Water sampling aims to collect representative water samples for analysis. Several water sampling techniques are employed, including:

Grab Sampling: Collecting water samples at a specific point in time, providing a snapshot of water quality. This technique is commonly used for routine monitoring and quick assessments.

Composite Sampling: Collecting water samples over a period of time, integrating variations in water quality. Composite sampling is useful for understanding temporal trends and average water quality over a specific duration.

Depth-Integrated Sampling: Collecting water samples at different depths to capture vertical variations in water quality. This technique is employed when studying stratification and potential contaminant profiles in water bodies.

Proper sampling protocols, including the use of clean sampling equipment, appropriate bottle types, and correct sample preservation techniques, are followed to ensure representative and uncontaminated water samples.

Laboratory Analysis: After water samples are collected, they undergo laboratory analysis to determine various parameters, including:

pH: Measuring the acidity or alkalinity of the water, which can influence the solubility and mobility of chemical elements.

Nutrient Content: Analyzing the concentrations of nutrients, such as nitrogen and phosphorus, which play a critical role in aquatic ecosystems and can contribute to water pollution.

Contaminant Analysis:Assessing the presence and concentrations of contaminants, including heavy metals, pesticides, organic pollutants, and microbial indicators, which may pose risks to water quality and human health.

Laboratory analysis techniques used for water analysis include spectrophotometry, atomic absorption spectrometry, gas chromatography, liquid chromatography, and microbiological.

Accurate water sampling and laboratory analysis are essential to obtain reliable data on water quality, nutrient concentrations, and potential contaminants. The results from water sampling and analysis help in understanding water resource health, identifying pollution sources, and implementing appropriate water management and remediation strategies.

Geochemical Appraisal of Land Resources Air Quality Monitoring

Geochemical appraisal of land resources also involves the monitoring of air quality to assess the presence of pollutants and their potential impacts on the environment and human health. Air quality monitoring provides valuable information on atmospheric concentrations of various gases, particulate matter, and volatile organic compounds. Here is a description of air quality monitoring in the geochemical appraisal, along with references:

Monitoring Stations: Air quality monitoring is conducted through the establishment of monitoring stations strategically located in different areas within the study region. The selection of monitoring stations takes into account factors such as population density, industrial activities, traffic patterns, and geographical characteristics. These stations are equipped with instruments to measure air pollutants in real-time or through periodic sampling.

Monitoring Parameters: Various parameters are measured to assess air quality, including:

Particulate Matter (PM): Measurement of particulate matter in different size fractions, such as PM10 (particulate matter with a diameter of 10 micrometres or less) and PM2.5 (particulate matter with a diameter of 2.5 micrometres or less). PM is classified based on its size and can originate from combustion processes, industrial emissions, and natural sources.

Gaseous Pollutants: Measurement of gases such as nitrogen dioxide (NO2), sulfur dioxide (SO2), ozone (O3), carbon monoxide (CO), and volatile organic compounds (VOCs). These gases are emitted from various sources, including vehicle emissions, industrial processes, and natural activities.

Air Toxics: Monitoring of specific air toxics or hazardous air pollutants, such as heavy metals, polycyclic aromatic hydrocarbons (PAHs), and dioxins, which have significant health and environmental implications.

Continuous monitoring and periodic sampling of these parameters help assess air quality and identify potential sources of pollution.

Sampling and Analysis Techniques: Air samples are collected using various sampling techniques, such as high-volume air samplers or passive samplers, depending on the specific pollutants being measured. The collected samples are then analyzed in laboratories using techniques such as gas chromatography, mass spectrometry, or spectroscopic methods to quantify the concentrations of pollutants.

Air quality monitoring helps in identifying areas with poor air quality, understanding pollutant sources, assessing compliance with air quality standards and guidelines, and guiding air pollution control measures. The data obtained from air quality monitoring is essential for evaluating the potential impacts of air pollution on ecosystems, human health, and the overall environment.

GEO-BOTANICAL APPRAISAL OF LAND RESOURCES

A geo-botanical appraisal is the assessment and analysis of plant communities and their interactions with the physical environment to understand land resources and ecosystem dynamics. It combines botanical knowledge, ecological principles, and geographical techniques to study vegetation patterns, composition, dynamics, and ecological processes. The scope of geobotanical appraisal encompasses vegetation mapping, vegetation analysis, identification of indicator species, assessment of land use and land cover changes, and evaluation of ecosystem functioning and services provided by plants. This approach provides valuable insights into land quality, vegetation dynamics, and the impacts of land use practices on ecosystems.

Geo-botanical appraisal of land resources involves the study of plant communities and their interactions with the physical environment, providing valuable insights into land quality, vegetation dynamics, and ecological processes. This approach combines botanical knowledge with geographical and ecological principles to assess and monitor land resources. Here is a detailed description of the Geo-botanical appraisal of land resources, along with references:

Vegetation Mapping: Geo-botanical appraisal begins with vegetation mapping, which involves the identification, classification, and mapping of plant communities within a given area. This mapping provides spatial information on vegetation types, distribution patterns, and abundance. Various techniques are used, including field surveys, remote sensing, and Geographic Information Systems (GIS), to generate accurate and detailed vegetation maps.

Vegetation Analysis: Geo-botanical appraisal involves analyzing vegetation characteristics, including species composition, diversity, density, biomass, and structure. This analysis provides insights into the health, productivity, and ecological functions of plant communities. Various methods, such as plot-based sampling, transect surveys, and aerial photography interpretation, are employed to collect data on vegetation attributes.

Ecological Indicator Species: Geo-botanical appraisal utilizes ecological indicator species to assess land resources. Indicator species are plant species that are particularly sensitive to specific environmental conditions or disturbances. By identifying and monitoring these species, it is possible to infer the quality and health of the land, detect ecological changes, and assess the impacts of land use practices.

Assessment of Land Use and Land Cover Changes: Geo-botanical appraisal examines changes in land use and land cover to understand their impacts on vegetation dynamics. By comparing historical and current vegetation data, it is possible to assess the effects of land use practices, urbanization, deforestation, and other factors on plant communities and ecosystem processes.

Ecosystem Functioning and Services: Geo-botanical appraisal contributes to the assessment of ecosystem functioning and services provided by vegetation. It helps identify the roles of plant communities in nutrient cycling, soil stabilization, carbon sequestration, water regulation, and habitat provision. Understanding these functions and services is essential for sustainable land management and conservation planning.

By integrating botanical knowledge, ecological principles, and spatial analysis techniques, a geo-botanical appraisal provides a comprehensive understanding of land resources, vegetation dynamics, and ecosystem processes. It aids in land management, conservation planning, and decision-making processes related to sustainable land use.

Vegetation Sampling and Analysis Techniques in Appraisal of Land Resources

Vegetation sampling and analysis techniques play a crucial role in the appraisal of land resources, particularly in assessing ecological conditions, biodiversity, and vegetation patterns. These techniques help researchers, ecologists, and land managers understand the composition, structure, and function of plant communities, providing valuable insights into the overall health and quality of land resources. Here, I will describe some commonly used vegetation sampling and analysis techniques, along with references for further exploration.

Point Intercept Method: This technique involves systematically placing a sampling point or line transect across a study area and recording the plant species encountered at predefined intervals. The frequency of species occurrence is then calculated to assess species composition and abundance. This method is widely used for estimating plant diversity and vegetation cover.

Quadrat Sampling: Quadrats are fixed or randomly placed frames of specific dimensions used to sample vegetation in a defined area. By identifying and quantifying plant species within these plots, researchers can estimate species richness, density, and cover. Statistical analyses such as species-area curves can be applied to assess diversity patterns.

Transect Sampling: Transects are linear paths established across a landscape, and vegetation characteristics are sampled at regular intervals along these lines. This method helps in studying vegetation gradients and assessing changes in plant community composition across different environmental conditions or disturbance gradients.

Canopy Analysis: Canopy analysis involves quantifying the vertical structure of vegetation, including height, canopy cover, and layering. Techniques such as hemispherical photography, LiDAR (Light Detection and Ranging), or drone-based remote sensing can be used to assess canopy architecture and derive various vegetation metrics.

Biomass and Productivity Assessment: Biomass and productivity measurements provide information on the quantity of plant material produced by a given area over a specific time period. Techniques include destructive sampling (harvesting and weighing plants) or non-destructive methods such as allometric equations, remote sensing, or point-intercept-based estimations.

These are just a few examples of vegetation sampling and analysis techniques used in the appraisal of land resources. The referenced books provide more comprehensive information on these methods and their applications. Additionally, there are numerous scientific publications available that delve deeper into specific aspects of vegetation analysis and sampling techniques in various ecosystems.

Vegetation Surveys and Quadrat Sampling in Geo-Botanical Appraisal of Land Resources

Vegetation surveys and quadrat sampling are essential techniques in the geo-botanical appraisal of land resources. They allow for a systematic assessment of plant species composition, diversity, and abundance within a specific area. These methods provide valuable information about the ecological condition, land potential, and plant community dynamics, aiding in land management and conservation efforts. Here, I will describe vegetation surveys and quadrat sampling in the context of geo-botanical appraisal, along with references for further exploration.

Vegetation Surveys: Vegetation surveys involve the comprehensive documentation and mapping of plant species within a particular area. These surveys typically include the identification and recording of plant species, their distribution, abundance, and ecological attributes. They can be conducted using various methods such as point intercept, line transects, or aerial surveys, depending on the scale and objectives of the appraisal.

Quadrat Sampling: Quadrat sampling is a widely used technique in vegetation studies for assessing plant species composition, density, and cover within defined sampling plots. Quadrats are typically square or rectangular frames of known dimensions randomly or systematically placed across the study area. Plant species within each quadrat are identified, and various

parameters such as frequency, density, and cover are measured to analyze the vegetation community.

Geo-botanical Appraisal: Geo-botanical appraisal combines vegetation surveys and quadrat sampling with the assessment of soil and other geo-environmental factors. It aims to evaluate the relationships between vegetation patterns and the physical and chemical properties of the land. This integrated approach provides insights into the land's capability, potential for agriculture or forestry, ecological stability, and conservation needs.

These references provide comprehensive information on vegetation surveys, quadrat sampling, and their applications in the geo-botanical appraisal of land resources. They cover various techniques, data analysis methods, and case studies to help researchers and land managers better understand and assess vegetation patterns and their relationship with the broader land environment.

Species Identification and Mapping in Geo-Botanical Appraisal of Land Resources

Species identification and mapping are integral components of the geo-botanical appraisal of land resources. They involve the identification, documentation, and spatial representation of plant species within a given area. Species identification provides crucial information about the biodiversity, ecological condition, and habitat suitability of a land resource, while mapping helps visualize and analyze the distribution patterns of plant species. Here, I will describe species identification and mapping techniques in the context of geobotanical appraisal, along with references for further exploration.

Field Identification: Field identification involves direct observation and recognition of plant species in their natural habitat. It requires knowledge of botanical characteristics such as leaf shape, flower structure, and growth habits. Field guides and botanical keys specific to the region can be helpful resources for accurate species identification.

Herbarium Specimen Examination: Herbarium specimens are preserved plant samples that serve as a reference for species identification. These specimens are collected in the field, pressed, dried, and stored in a herbarium for long-term use. By examining herbarium specimens,

researchers can compare collected plant samples with authenticated specimens, aiding in accurate species identification.

DNA Barcoding: DNA barcoding is a molecular technique used for species identification. It involves analyzing a short DNA sequence from a standardized region of the genome that is unique to each species. DNA barcoding provides rapid and accurate identification of plant species, especially in cases where morphological characteristics are difficult to distinguish.

Remote Sensing and GIS: Remote sensing and Geographic Information Systems (GIS) technologies play a crucial role in mapping the distribution patterns of plant species. Remote sensing data, such as satellite imagery and aerial photographs, can be used to detect vegetation signatures and classify different land cover types. GIS tools facilitate the integration, analysis, and visualization of spatial data related to plant species distribution.

These references provide valuable information on species identification and mapping techniques in the geo-botanical appraisal of land resources. They cover a wide range of approaches, from field identification to molecular methods and remote sensing applications, helping researchers and land managers effectively assess and monitor plant species composition and distribution in diverse ecosystems.

Biomass and Productivity Assessment in Geo-Botanical Appraisal of Land Resources

Biomass and productivity assessment is an important component of geo-botanical appraisal as it provides valuable information about the quantity of plant biomass produced and the productivity of land resources. It helps in understanding the ecological functioning, carbon storage potential, and overall health of ecosystems. Here, I will describe biomass and productivity assessment techniques commonly used in geo-botanical appraisal, along with references for further exploration.

Destructive Sampling: Destructive sampling involves harvesting plant material from sample plots and measuring their biomass. Plant components, such as above-ground biomass (leaves, stems) and below-ground biomass (roots), can be collected separately. The harvested material is then dried and weighed to estimate the biomass production. Allometric equations, which relate

easily measurable plant attributes (e.g., diameter, height) to biomass, are often used to scale up the measurements from the sampled plots to the entire study area.

Non-destructive Methods: Non-destructive methods provide indirect estimates of biomass and productivity without requiring the complete removal of plant material. These methods include:

a. Allometric Equations: Allometric equations relate easily measurable plant attributes (e.g., diameter, height) to biomass and are developed based on destructive sampling data. These equations are then applied to estimate biomass and productivity without harvesting the entire plant.

b. Remote Sensing: Remote sensing techniques, such as satellite imagery and aerial photographs, can be used to estimate vegetation biomass and productivity. Vegetation indices, such as the Normalized Difference Vegetation Index (NDVI) or Enhanced Vegetation Index (EVI), are derived from remote sensing data and are correlated with biomass and productivity. These indices provide information on the vigor and health of vegetation across large areas.

Productivity Measurement: Productivity measurement focuses on estimating the rate at which plants convert solar energy into biomass or the amount of carbon fixed through photosynthesis. Techniques such as gas exchange measurements (e.g., through leaf-level measurements of carbon dioxide assimilation) and eddy covariance methods (measuring the exchange of carbon dioxide between the vegetation and the atmosphere at the ecosystem scale) are used to estimate primary productivity.

These references provide further information on biomass and productivity assessment techniques in the geo-botanical appraisal of land resources. They cover a range of methods, from destructive sampling

Interpretation and Analysis of Geo-Botanical Data in Geo-Botanical Appraisal of Land Resources

Interpretation and analysis of geo-botanical data are crucial steps in the appraisal of land resources. These processes involve analyzing collected data, identifying patterns and trends, and drawing meaningful conclusions about the ecological condition, vegetation dynamics, and land potential. Here, I will describe the interpretation and analysis of geo-botanical data in the context of geo-botanical appraisal, along with references for further exploration.

Data Compilation and Organization: The first step in data analysis is to compile and organize the collected geo-botanical data systematically. This includes organizing species lists, biomass measurements, productivity estimates, and other relevant data into a structured format for further analysis.

Descriptive Statistics: Descriptive statistics provide a summary of the collected data, allowing for a better understanding of the central tendencies, variability, and distribution of the variables. Common descriptive statistics include mean, median, standard deviation, and percentiles. These statistics help in characterizing the vegetation composition, biomass distribution, and productivity patterns within the study area.

Species Diversity Analysis: Species diversity analysis aims to quantify and understand the ecological diversity and richness of plant species within the study area. Measures such as species richness, evenness, and diversity indices (e.g., Shannon index, Simpson index) are commonly used to assess diversity patterns and compare different sampling units or land resources.

Multivariate Analysis: Multivariate analysis techniques allow for the exploration of relationships among multiple variables simultaneously. Methods such as Principal Component Analysis (PCA), Cluster Analysis, and Canonical Correspondence Analysis (CCA) can be applied to identify patterns, associations, and gradients among vegetation attributes, environmental factors, and land resource characteristics.

Spatial Analysis: Spatial analysis involves examining the spatial patterns and relationships of geo-botanical data across the study area. Techniques such as Geographical Information Systems (GIS), spatial interpolation, and geostatistics help in visualizing and analyzing spatial patterns, identifying hotspots or coldspots of biodiversity, and investigating spatial relationships between vegetation attributes and environmental variables.

9.4 SUMMARY

The chapter on the appraisal of land resources through geographical, geochemical, and geo-botanical approaches provides a comprehensive overview of the methodologies, techniques, and significance of each discipline in assessing land potential and quality. Geographical appraisal focuses on understanding the physical characteristics, topography, and land cover types within a given area. By utilizing maps, remote sensing data, and Geographic Information Systems (GIS), spatial patterns and relationships can be analyzed to inform land management decisions, identify land-use conflicts, and develop sustainable land-use plans.

Geochemical appraisal involves analyzing the chemical composition and properties of soils, rocks, water, and other natural resources. Through laboratory analysis and interpretation of geochemical data, soil fertility, nutrient availability, contamination levels, and potential risks can be evaluated. This appraisal approach supports land resource evaluation, agricultural planning, pollution assessment, and the development of effective remediation strategies, thus contributing to sustainable land use and environmental protection.

Geo-botanical appraisal focuses on studying vegetation, plant communities, and ecological processes within a specific land area. Techniques such as vegetation surveys, species identification, biomass estimation, and productivity assessment are employed to understand ecosystem health, biodiversity, carbon sequestration potential, and the impacts of land management practices. By analyzing geo-botanical data, researchers can evaluate the ecological condition of land resources, inform conservation efforts, and guide the sustainable utilization of vegetation resources.

The integration of geographical, geochemical, and geo-botanical appraisal approaches offers a holistic and multidimensional perspective on land resources. By combining information from these disciplines, land managers, policymakers, and researchers can develop comprehensive land use plans, make informed decisions regarding land resource allocation, and implement sustainable practices that balance environmental conservation, social needs, and economic development. However, challenges such as data availability, technological limitations, and the complexity of land systems should be acknowledged and addressed in the appraisal

process. Continued research, technological advancements, and interdisciplinary collaborations are essential for improving the accuracy, efficiency, and effectiveness of land resource appraisal.

9.5 GLOSSARY

Appraisal: The process of evaluating the value, quality, and potential of land resources based on various criteria and methodologies.

Biomass Assessment: The estimation of the total amount of living organic matter, such as plants or plant materials, in a given area, often used to assess carbon storage, productivity, or fuel potential.

Ecological Restoration: The process of assisting the recovery and rehabilitation of degraded or disturbed ecosystems through actions such as reforestation, habitat reconstruction, or wetland restoration.

Ecological Services: The benefits and functions provided by ecosystems, including vegetation, such as carbon sequestration, soil erosion control, water filtration, and habitat provision.

Ecological Succession: The process of gradual and sequential changes in plant communities and their associated environmental conditions over time, often following disturbances or changes in land use.

Ecotone: The transitional zone between two distinct ecosystems or vegetation types, characterized by a blend of plant species and ecological processes from both habitats.

Floristic Composition: The species composition and diversity of plants within a specific region or ecosystem, including the identification and inventory of plant species present.

Ge-Botanical Appraisal: The assessment and evaluation of land resources based on their botanical characteristics, including vegetation types, species composition, and ecological processes.

Geochemical Anomaly: An area with significantly higher or lower concentrations of certain elements or minerals compared to the surrounding areas, indicating potential mineral deposits or geological processes of interest.

Geochemical Appraisal: The assessment and evaluation of land resources based on their chemical composition and characteristics, including the presence of elements, minerals, and contaminants.

Geochemical Mapping: The creation of maps that depict the distribution and spatial variations of chemical elements, minerals, or contaminants in a particular area, providing valuable information for land resource management and decision-making.

Geochemistry: The study of the distribution, abundance, and behaviour of chemical elements in the Earth's crust, rocks, minerals, soils, water bodies, and living organisms.

Heavy Metal Contamination: The presence of toxic heavy metals, such as lead, mercury, cadmium, or arsenic, in soil or water above permissible limits, usually resulting from industrial activities, mining, or improper waste disposal.

Indicator Species: Plant species that are sensitive to specific environmental conditions or serve as indicators of the health or quality of an ecosystem, such as lichens in air pollution monitoring.

Invasive Species: Non-native plant species that have established and spread rapidly in an ecosystem, often outcompeting native plants and causing ecological imbalances or economic damage.

Land capability: The inherent capacity of the land to support different land uses based on its soil properties, topography, drainage, and other factors.

Land classification: The categorization of land based on its characteristics, capabilities, and potential uses to facilitate land management and planning.

Land degradation assessment: The evaluation of the extent and severity of land degradation processes and their impacts on land resources and ecosystems.

Land degradation: The deterioration of land resources, usually resulting from human activities such as deforestation, soil erosion, pollution, and improper land management practices.

Land resource assessment: The comprehensive evaluation of land resources, considering various factors such as soil fertility, water availability, biodiversity, and socio-economic considerations.

Land resources: The natural and physical attributes of the land, including soil, water, vegetation, minerals, and other features that contribute to its potential uses and value.

Land suitability: The assessment of whether the land is suitable for a particular use or activity based on its physical, environmental, and socioeconomic characteristics.

Land tenure: The legal or customary rights and responsibilities associated with land ownership, possession, and use.

Land use: How land is utilized or developed for specific purposes such as agriculture, forestry, urbanization, conservation, or recreational activities.

Land-use change: The alteration of land use patterns over time, often resulting from socioeconomic factors, technological advancements, and policy decisions.

Land-use conflict: A situation where different land uses or activities compete for the same land resources, often leading to disputes and challenges in land management and planning.

Land-use planning: The systematic process of determining the most appropriate and sustainable allocation of land for different uses, considering environmental, social, and economic factors.

Leaching: The process by which water-soluble substances, such as nutrients or contaminants, are washed out of the soil profile and transported downward through the soil layers.

Organic Matter Content: The amount of decomposed plant and animal materials in the soil, which affects soil fertility, moisture retention, and nutrient cycling.

Plant Diversity: The variety and richness of plant species within a particular ecosystem, often measured through indices such as species richness, evenness, and diversity.

Plant Indicator Methods: Techniques or methodologies that use specific plant species or groups of plants as indicators of particular soil properties, nutrient levels, or land conditions, aiding in land resource assessment.

Plant-Soil Interactions: The reciprocal relationships and interactions between plants and soil, including nutrient uptake, root-soil interactions, and the influence of vegetation on soil properties and processes.

Pollution Assessment: The evaluation of the extent and severity of chemical contamination in land resources, including soils, groundwater, or surface water, is often conducted to identify potential risks to human health and the environment.

Soil pH: A measure of the acidity or alkalinity of the soil, which influences nutrient availability and affects the growth and development of plants.

Soil Salinity: The concentration of salts, primarily sodium chloride, in the soil, which can negatively impact plant growth and agricultural productivity.

Soil Sampling: The process of collecting representative soil samples from different locations for laboratory analysis to determine the chemical composition, fertility, and contamination levels.

Vegetation Analysis: The study of plant communities and their structure, including the identification, classification, and mapping of different vegetation types in a given area.

Vegetation Mapping: The process of creating maps that represent the spatial distribution and composition of different vegetation types within a specific area, providing valuable information for land resource management and conservation planning.

9.6 ANSWER TO CHECK YOUR PROGRESS

1. Which of the following factors is NOT considered in the geographical appraisal of land resources?

- a) Soil fertility
- b) Climate conditions
- c) Economic factors
- d) Political stability

2. What does land capability assessment evaluate?

- a) Soil erosion potential
- b) Water availability

- c) Human population density
- d) Land market value

3. Which technique is commonly used to assess land cover and land use?

- a) Remote sensing
- b) Soil sampling
- c) Interviews with local communities
- d) Laboratory analysis

4. What is the purpose of land zoning in land resource management?

- a) To promote biodiversity conservation
- b) To regulate land use and development
- c) To determine land market prices
- d) To assess the economic value of land

5. What is the term used to describe the process of converting land from one use type to another?

- a) Land degradation
- b) Land capability assessment
- c) Land cover change
- d) Land zoning

6. Which of the following is a common technique used for elemental analysis in geochemical

appraisal?

- a) Soil sampling
- b) Ecological succession
- c) Remote sensing
- d) Land zoning

7. What is the term used to describe the process of identifying and quantifying chemical

elements in soil or rock samples?

- a) Biomass assessment
- b) Organic matter content analysis
- c) Leaching
- d) Elemental analysis

8. What does soil pH measurement assess in geochemical appraisal?

- a) Heavy metal contamination
- b) Nutrient content
- c) Soil acidity or alkalinity
- d) Organic matter content

9. What is the primary objective of pollution assessment in geochemical appraisal?

- a) Determining soil salinity levels
- b) Evaluating soil fertility
- c) Assessing heavy metal contamination
- d) Measuring soil pH

10. What is the process of restoring contaminated land to a safe condition called?

- a) Ecological succession
- b) Biomass assessment
- c) Remediation
- d) Floristic composition analysis

11. Which of the following is a primary focus of ge-botanical appraisal?

- a) Soil composition
- b) Climate patterns
- c) Plant diversity and vegetation types
- d) Water availability

12. What does ecological succession refer to in ge-botanical appraisal?

- a) Changes in plant communities over time
- b) Soil erosion and degradation processes
- c) Economic factors affecting land resources
- d) Mapping of land cover and land use

13. What is the purpose of vegetation mapping in ge-botanical appraisal?

- a) Assessing soil fertility
- b) Identifying invasive species
- c) Monitoring air pollution levels
- d) Understanding plant community distribution

14. What term is used to describe plant species that indicate specific environmental conditions or ecosystem health?

- a) Indicator species
- b) Invasive species
- c) Pioneer species
- d) Endemic species

15. What is the term for using plants to mitigate or clean up contaminated soils or water bodies?

- a) Ecological restoration
- b) Vegetation analysis
- c) Phytoremediation
- d) Biomass assessment

Answers:

- 1. d) Political stability
- 2. a) Soil erosion potential
- 3. a) Remote sensing
- 4. b) To regulate land use and development
- 5. c) Land cover change
- 6. a) Soil sampling
- 7. d) Elemental analysis
- 8. c) Soil acidity or alkalinity
- 9. c) Assessing heavy metal contamination
- 10. c) Remediation
- 11. c) Plant diversity and vegetation types
- 12. a) Changes in plant communities over time
- 13. d) Understanding plant community distribution
- 14. a) Indicator species
- 15. c) Phytoremediation

9.7 REFERENCES

FAO (2021). Land Resource Planning for Sustainable Land Management. Food and Agriculture Organization. Retrieved from http://www.fao.org/3/ca9108en/ca9108en.pdf

IAIA (2021). International Association for Impact Assessment. Retrieved from https://www.iaia.org/uploads/pdf/PP_special_topic_USEIA_land_use_planning.pdf

IPCC (2019). Climate Change and Land: An IPCC Special Report on Climate Change, Desertification, Land Degradation, Sustainable Land Management, Food Security, and Greenhouse Gas Fluxes in Terrestrial E

CBD (1992). Convention on Biological Diversity. Retrieved from https://www.cbd.int/doc/legal/cbd-en.pdf

MEA (2005). Millennium Ecosystem Assessment: Ecosystems and Human Well-being. Retrieved from https://www.millenniumassessment.org/documents/document.356.aspx.pdf

UNEP (2019). Freshwater Ecosystems and Biodiversity: An Urgent Call to Action. United Nations Environment Programme. Retrieved from https://www.unenvironment.org/resources/report/freshwater-ecosystems-and-biodiversityurgent-call-action

UNESCO (2003). Convention for the Safeguarding of the Intangible Cultural Heritage. Retrieved from https://ich.unesco.org/doc/src/00015-EN.pdf

World Bank (2017). Land and Poverty: Annual Report 2017. Retrieved from https://openknowledge.worldbank.org/bitstream/handle/10986/28448/9781464810052.pdf

Batisani, N., Yarnal, B., &Leichenko, R. (2019). Geographic Information Systems (GIS) and Remote Sensing Applications in Land Degradation Studies: Progress and Challenges. Land Degradation & Development, 30(1), 3-9.

Gandhi, N., Choudhury, P., & Singh, R. D. (2020). Land Suitability Evaluation Using Geographic Information System and Multi-criteria Analysis Techniques. Geocarto International, 1-19.

Campbell, C. and Shin, K. (2020). Geospatial Analysis and Modeling of Urban Structure and Dynamics. ISPRS International Journal of Geo-Information, 9(7), 420.

Raj, R., Nampoothiri, K., and Kumar, C. (2019). Land Use Planning for Sustainable Development: An Appraisal of Kerala's Master Plans. Environmental Monitoring and Assessment, 191(11), 687.

Bahadur, K. P., Bajracharya, R. M., Shrestha, S. S., & Shrestha, M. (2018). Land Suitability Analysis for Agriculture in Nepal: A Case Study of Kathmandu Valley. Journal of Land Use Science, 13(5), 491-507.

Alcalá, F. J., de Miguel, J. M., & Monteagudo, C. (2020). GIS-based Land Suitability Analysis for Urban Planning. Sustainability, 12(20), 8545.

Esrafilzadeh, S., Torabi, S. R., & Gholami, M. (2019). Environmental Impact Assessment of Mining Activities Using GIS: A Case Study of a Gold Mine in Iran. Environmental Monitoring and Assessment, 191(12), 745.

Yengoh, G. T., Boojh, R., & Khoa, N. D. (2018). Application of Remote Sensing and GIS Techniques for Land Degradation Assessment and Monitoring: A Case Study of Nigeria. Land Degradation & Development, 29(10), 3592-3604.

Lambin, E. F., Geist, H. J., & Lepers, E. (2003). Dynamics of Land-Use and Land-Cover Change in Tropical Regions. Annual Review of Environment and Resources, 28, 205-241.

McKenzie, N. J., Ryan, P. J., & Cunningham, R. B. (2016). Soil and Landscape Field Assessment Techniques: Development and Application for Soil Resource Inventory. CSIRO Publishing.

Jensen, J. R. (2007). Remote Sensing of the Environment: An Earth Resource Perspective. Pearson Education.

Longley, P. A., Goodchild, M. F., Maguire, D. J., & Rhind, D. W. (2015). Geographic Information Science & Systems. John Wiley & Sons.

Gill, G., Shah, T., & Verma, S. (2009). Social Science Methods for Assessing Land Use Policy Impacts on Biodiversity. Land Use Policy, 26(Supplement 1), S43-S53.

Riley, S. J., DeGloria, S. D., & Elliot, R. (1999). A Terrain Ruggedness Index that Quantifies Topographic Heterogeneity. Intermountain Journal of Sciences, 5(1-4), 23-27.

Moore, I. D., Grayson, R. B., & Ladson, A. R. (1991). Digital Terrain Modelling: A Review of Hydrological, Geomorphological, and Biological Applications. Hydrological Processes, 5(1), 3-30.

Beven, K. J. (2012). Rainfall-Runoff Modelling: The Primer (2nd ed.). John Wiley & Sons.

Vigiak, O., Karymbalis, E., & Mylopoulos, N. (2019). A Review of Watershed Analysis Techniques and Applications. Environmental Monitoring and Assessment, 191(3), 156.

Alloway, B. J. (2013). Soil Chemistry and Health: Environmental Factors in the Formation and Availability of Nutrients (3rd ed.). CRC Press.

Taylor, S. R. (2010). Geochemical Exploration Methods for Mineral Deposits. Geological Association of Canada.

Langmuir, D. (1997). Aqueous Environmental Geochemistry. Prentice Hall.

Kabata-Pendias, A., & Mukherjee, A. B. (2007). Trace Elements from Soil to Human. Springer.

American Public Health Association (APHA), American Water Works Association (AWWA), & Water Environment Federation (WEF). (2017). Standard Methods for the Examination of Water and Wastewater. APHA.

Khan, I., & Mohan, D. (2019). Environmental Analytical Chemistry for Pollution Control. CRC Press.

World Health Organization (WHO). (2016). Air Quality Guidelines for Europe. WHO Regional Office for Europe.

United States Environmental Protection Agency (EPA). (n.d.). Air Monitoring. Retrieved from https://www.epa.gov/air-monitoring

Bachand, M., Béliveau, V., Boivin, F., & Boucher, Y. (2018). Mapping vegetation with multispectral and hyperspectral remote sensing: Challenges and perspectives. Remote Sensing, 10(10), 1560.

Kent, M., & Coker, P. (1992). Vegetation description and analysis: A practical approach. CRC Press.

Jongman, R. H., ter Braak, C. J., & van Tongeren, O. F. (1995). Data analysis in community and landscape ecology. Cambridge University Press.

Turner, M. G., Gardner, R. H., & O'Neill, R. V. (1995). Landscape ecology in theory and practice: Pattern and process. Springer.

Millennium Ecosystem Assessment. (2005). Ecosystems and human well-being: Synthesis. Island Press.

Mueller-Dombois, D., & Ellenberg, H. (2003). Aims and Methods of Vegetation Ecology. John Wiley & Sons.

Franklin, J. (2013). Remote Sensing for Sustainable Forest Management. CRC Press.

Goetz, S. J., & Bunn, A. G. (1998). Estimating the biomass and production of forests. In Measuring and monitoring biological diversity: Standard methods for mammals (pp. 519-523). Smithsonian Institution Press.

Hodgson, J. G., Wilson, P. J., & Hunt, R. (2011). Measuring Plant Diversity: Lessons from the Field. Oxford University Press.

Kent, M., & Coker, P. (1992). Vegetation Description and Analysis: A Practical Approach. CRC Press.

Braun-Blanquet, J. (2013). Plant Sociology: The Study of Plant Communities. Springer Science & Business Media.

Fitter, R., & Fitter, A. (2013). Wildlife of the Galápagos: Second Edition. Princeton University Press.

Spellenberg, R. W. (2018). National Audubon Society Field Guide to North American Wildflowers: Western Region. Knopf.

Kress, W. J., & Erickson, D. L. (2012). A Two-Locus Global DNA Barcode for Land Plants: The Coding rbcL Gene Complements the Non-Coding trnH-psbA Spacer Region. PLOS ONE, 7(6), e40499.

Jensen, J. R. (2016). Remote Sensing of the Environment: An Earth Resource Perspective. Pearson Education.

Long, E. C., & Yerramilli, S. (2018). GIS and Remote Sensing Applications in Biogeography and Ecology. In The Routledge Handbook of Environmental Geography (pp. 246-266). Routledge.

Goetz, S. J., & Bunn, A. G. (1998). Estimating the biomass and production of forests. In Measuring and monitoring biological diversity: Standard methods for mammals (pp. 519-523). Smithsonian Institution Press.

Brown, S., & Lugo, A. E. (1992). Aboveground biomass estimates for tropical moist forests of the Brazilian Amazon. Interciencia, 17(1), 8-18.

Running, S. W., & Coughlan, J. C. (1988). A general model of forest ecosystem processes for regional applications. I. Hydrologic balance, canopy gas exchange and primary production processes. Ecological Modelling, 42(2-4), 125-154.

Chave, J., et al. (2005). Tree allometry and improved estimation of carbon stocks and balance in tropical forests. Oecologia, 145(1), 87-99.

Reichstein, M., et al. (2005). On the separation of net ecosystem exchange into assimilation and ecosystem respiration: Review and improved algorithm. Global Change Biology, 11(9), 1424-1439.

Farquhar, G. D., et al. (1980). On the relationship between carbon isotope discrimination and the intercellular carbon dioxide concentration in leaves. Australian Journal of Plant Physiology, 7(2), 121-137.

Everitt, B. S., &Hothorn, T. (2011). An Introduction to Applied Multivariate Analysis with R. Springer.

Gotelli, N. J., & Colwell, R. K. (2011). Estimating species richness. In Biological Diversity: Frontiers in Measurement and Assessment (pp. 39-54). Oxford University Press.

Legendre, P., & Legendre, L. (2012). Numerical Ecology (3rd ed.). Elsevier.

Borcard, D., Gillet, F., & Legendre, P. (2018). Numerical Ecology with R (2nd ed.). Springer.

Anselin, L. (2020). Spatial Econometrics: Methods and Models. Springer.

De Smith, M. J., Goodchild, M. F., & Longley, P. A. (2018). Geospatial Analysis: A Comprehensive Guide to Principles, Techniques, and Software Tools (6th ed.). Troubador Publishing.

9.8 TERMINAL QUESTIONS

- 1. What is the purpose of land resource appraisal?
- 2. Explain the role of geographical factors in land resource assessment.
- 3. How does soil sampling contribute to the geochemical appraisal of land resources?
- 4. Discuss the significance of plant diversity in ge-botanical appraisal.
- 5. What are the main steps involved in vegetation mapping?
- 6. Describe the process of elemental analysis in geochemical appraisal.
- 7. How can remote sensing techniques be used in the geographical appraisal of land resources?
- 8. Discuss the importance of ecological succession in understanding land resource dynamics.
- 9. Explain the concept of indicator species and their use in ge-botanical appraisal.

- 10. What are the key parameters evaluated in soil pH measurement for land resource assessment?
- 11. How does land zoning aid in land resource management and planning?
- 12. Describe the process of phytoremediation and its potential applications.
- 13. Discuss the challenges associated with assessing and managing invasive species in land resources.
- 14. What are the major objectives of biomass assessment in land resource appraisal?
- 15. How can the integration of geographical, geochemical, and ge-botanical approaches enhance land resource assessment and management?

UNIT 10 - USE OF GIS AND REMOTE SENSING IN RESOURCE APPRAISAL

10.1 OBJECTIVES
10.2 INTRODUCTION
10.3 USE OF GIS AND REMOTE SENSING IN RESOURCE APPRAISAL
10.3.1 LAND USE/LAND COVER MAPPING
10.3.2ASSESSMENT OF WATER RESOURCES
10.3.3 MINERALS EXPLORATION
10.3.4 FOREST INVENTORY & MANAGEMENT
10.3.5 AGRICULTURAL PRACTICES
10.3.6 COASTAL AND MARINE RESOURCES
10.4SUMMARY
10.5 GLOSSARY
10.6 ANSWER TO CHECK YOUR PROGRESS
10.7 REFERENCES
10.8 TERMINAL QUESTIONS

10.1 OBJECTIVES

The reader of this unit will be able to:

- Develop an understanding of Remote Sensing and GIS technologies.
- Learn how to apply Remote Sensing and GIS in Resource Appraisal.

10.2 INTRODUCTION

This unit clarifies the definition and frameworks of GIS (Geographic Information System) and RS (Remote Sensing) and discusses their role in natural resource appraisal. GIS is a system that designed to capture, manage, store, analyse and display spatial or geographic data. GIS combines various forms of data, such as maps, satellite imagery, aerial photographs, and tabular data, to create layers of information that can be visualized and analysed. GIScience refers to the field that examines the theoretical and systematic representations of fundamental geographical ideas and principles. Its primary research framework encompasses geo-modeling, geo-analysis, and geo-computation.(Pei, T. 2021). Remote sensing refers to the collection and interpretation of information about an object, area, or phenomenon without direct physical contact. It involves the use of sensors and instruments to acquire data from a distance, typically from airborne or satellite platforms. The data collected by these platforms can be` processed and analysed using various techniques, including image interpretation, digital image processing, and data fusion. Remote sensing also involves the use of specialized software and algorithms to extract meaningful information from the captured data. Natural resource appraisal is a discipline that focuses on how natural resource management influences the quality of life for both present and future generations. There is a need for resource evaluation for the following reasons:

- The first stage in developing a sustainable resource development strategy is to assess the availability and condition of natural resources.
- Natural resources play a crucial role in the welfare of developing countries.
- Degradation, particularly of forest cover, has resulted in decreased soil fertility, soil erosion, increased severity of drought impact, and a further decline in the ability to produce food and other biological resources required by the human and animal populations.

For the management of natural resources, GIS and remote sensing provide data and methodological support. They are crucial in promoting the advancement of resources and associated technologies.

10.3 USE OF REMOTE SENSING & GIS IN RESOURCE APPRAISALS

Basic Concepts of Remote Sensing & GIS

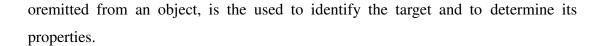
The science and art of acquiring information (spectral, geographical, or temporal) about realworld objects without actually touching them is commonly referred to as remote sensing. The term "remote sensing" was initially introduced in the United States during the 1960s and encompassed various techniques such as photogrammetry, photo-interpretation, and photogeology. Following the launch of Landsat-1, the first earth observation satellite in 1972, remote sensing gained widespread usage. In India, the utilization of remote sensing began after the successful demonstration flights of Bhaskara-1 and Bhaskara-2 satellites in 1979 and 1981 respectively. These developments led to the establishment of the indigenous Indian Remote Sensing (IRS) satellite program. The IRS satellite system was initiated with the launch of IRS-1A in 1988. Remote sensing involves the extraction of surface characteristics by analyzing the electromagnetic radiation (EMR) emitted or reflected from the Earth's surface. It encompasses the collection and interpretation of EMR measurements to determine various surface parameters.

Electromagnetic Energy: The energy that propagates in the form of an increasing interaction between electric and magnetic fields is known as electromagnetic energy, often known as electromagnetic radiation (EMR). It moves with the velocity of light. Visible light, ultraviolet rays, infrared rays, heat, radio waves, X-rays all are examples of electro-magnetic energy. Electro-magnetic energy (E) can be expressed either in terms of frequency (f) or wave length (3) of radiation as

$E = h c f or h c / \lambda$

where *h* is Planck's constant (6.626 x 10^{-34} Joules-sec), *c* is a constant that shows the celerity or speed of light (3 x 10^8 m/sec), *f* is frequency expressed in Hertz and λ is the wavelength expressed in micro meters (1µm = 10^{-6} m).

In remote sensing terminology, electromagnetic energy is generally expressed in terms of wavelength, λ . It is the measurement of electromagnetic radiation reflected



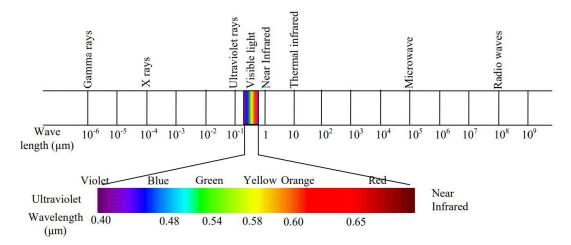


Fig.10.1 Electromagnetic radiation spectrum

• **Passive vs. Active Remote Sensing:**Remote sensing uses a sensor to capture an image. A sensor is a device designed to capture the reflected or emitted electromagnetic radiation from an object. Common examples of sensors include cameras and scanners. On the other hand, a platform refers to the vehicle that carries the sensor. Aircraft and satellites are typical examples of platforms used in remote sensing. Depending on the source of electromagnetic energy, remote sensing can be classified as passive or active remote sensing. **Passive sensors** detect natural energy emitted or reflected by the Earth's surface, such as sunlight. **Active sensors**, on the other hand, emit their own energy (e.g., microwave or laser) and measure the reflected or backscattered signals.

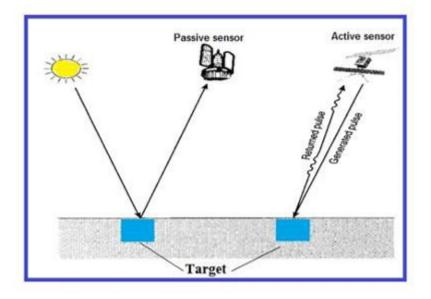


Fig10.2 Active vs. Passive sensors Source: https://gisrsstudy.com/remote-sensing-components/

• **Remote Sensing Platforms:** Remote sensing platforms can be categorized according to their placement relative to the Earth's surface, based on their elevation.

Table10.1:Types	of remote sensing platforms
-----------------	-----------------------------

Ground brone	• Ground level remote sensors are very close to the ground
platform	• They are basically used to develop and calibrate sensors
	for different features on the Earth's surface
	• Examples: Ground vehicle, Tower, Air balloon, Kite, and
	others.
	• Height: up to 50 meters.
Aerialbrone	• Downward or sideward looking sensors mounted on
platform	aircrafts are used to obtain images of the earth's surface.
	• Low altitude aerial remote sensing.
	• High altitude aerial remote sensing
	• Examples: Aeroplane, High altitude aircraft, Drone,
	Helicopters, and others.
	• Height: above 50 km.
Space borne	• In space-borne remote sensing, sensors mounted on space
platform	shuttles or satellites orbiting the Earth are used.

٠	Examples: Polar orbiting satellites
•	Geo-stationary satellites.
•	Height: around 250- 36000 km.

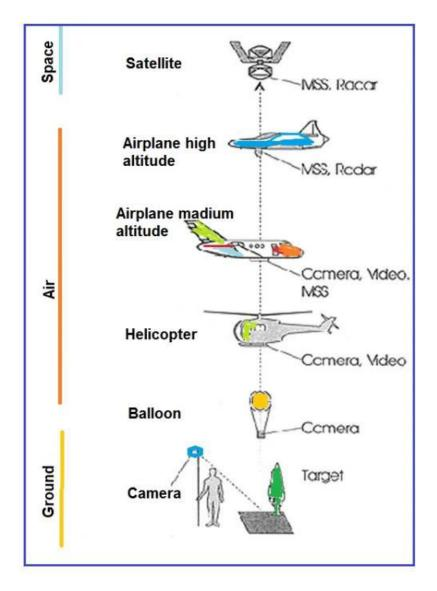


Fig.10.3Remote Sensing Platforms

Source: https://gisrsstudy.com/remote-sensing-components/

- **Stages in Remote Sensing:**Fig.4illustrates the processes used in remote sensing. These are as follows:
 - A. Source of Energy (Sun or Self emission)
 - B. Transmission of energy from the source to the surface of the earth
 - C. Interaction of Energy with the object and subsequent reflection and emission

- D. Transmission of energy from the object to the sensor
- E. Recording of energy by the sensors (Photographic or non-photographic sensors)
- F. Transmission of the recorded information to the ground station
- G. Conversion of the data into digital or hard copy image
- H. Data Analysis.

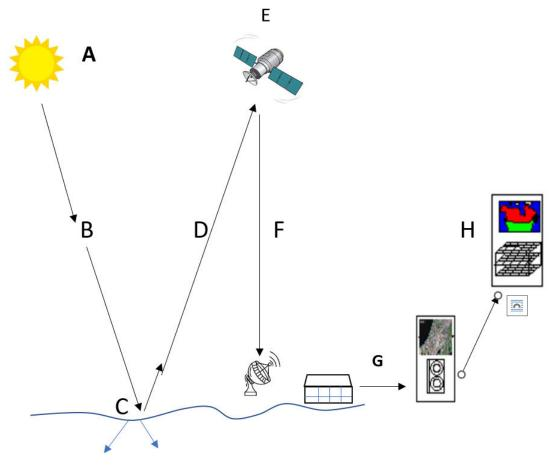


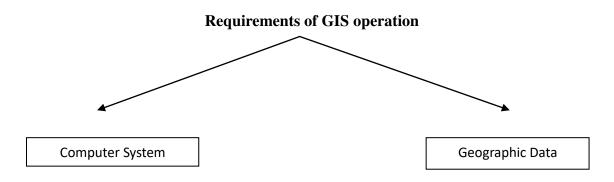
Fig10.4 Stages in Remote Sensing.

GIS (Geographic Information System)

GIS is a powerful tool used for capturing, storing, analysing, and displaying geospatial data. It combines geographic features (locations on the Earth's surface) with attribute data (information about those features) to provide a comprehensive understanding of the real world. The term GIS consist three-word Geographic, Information, and system. The term "Geographic" pertains to objects or features that have a spatial dimension and can be associated with a specific location on the Earth's surface. These objects or features can be either physical or natural, as well as cultural or man-made. Similarly, the term "Information" refers to the extensive amount of data related to a particular object on the Earth's surface.

UNIT 10 - USE OF GIS AND REMOTE SENSING......

This data encompasses various qualitative and quantitative aspects that are acquired by realworld objects. On the other hand, the term "System" represents an approach that involves breaking down the complex environment, which consists of numerous objects and features with intricate characteristics on the Earth's surface, into its constituent parts. This breakdown facilitates easier comprehension and handling, while still considering the integrated whole for the purposes of management and decision-making.During the middle of the 20th century, the field of Geographic Information Systems (GIS) emerged alongside advancements in computer science. In the 1950s and 1960s, government organizations and universities in the United States began utilizing computers to analyze geographical data. Dr. Roger Tomlison, often recognized as the 'Father of GIS,' played a significant role in its development.



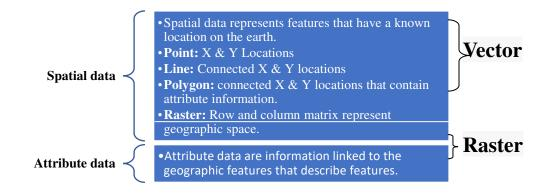
Computer system: GIS comprises both hardware and software components. To ensure effective operation of GIS, several essential elements are required. These include:

- A powerful processor capable of running the GIS software efficiently.
- Adequate memory capacity to store large volumes of data.
- A high-quality, high-resolution colour graphic screen for clear visualization.
- Input and output devices for data handling, such as digitizers, scanners, keyboards, printers, and plotters.

Furthermore, there is a wide range of software packages available for GIS analysis. Some of the notable ones include different versions of ARC View, ARC Info, Map Info, ARC GIS, AutoCAD Map, and others.

Geographic Data: GIS data can be sourced from various outlets, such as aerial photographs, satellite images, digital data, traditional maps, Census records, meteorological departments, and field data gathered through surveys or GPS. The data acquired from these diverse sources can be broadly classified into two types. The first type is spatial data, which provides

information about the location of features. The second type is attribute data, which describes the characteristics associated with those specific locations.



INTEXT QUESTIONS:

- 1. When was the first Indian Remote Sensing (IRS) satellite, IRS-1A, launched?
- 2. What is Remote Sensing?
- 3. What are the stages involved in remote sensing according to Figure 4?
- 4. Name some of the software packages available for GIS analysis.

USE OF REMOTE SENSING & GIS IN RESOURCE APPRAISALS

Natural resources are the components of the natural environment, which are the very foundation of human survival, progress and prosperity. They are not uniformly distributed but vary spatially and, in consequence, the social and economic development challenges also vary spatially. The economic, social and cultural viability of any nation is mainly determined by the land and water resources(Harahsheh, 2001). These natural resources are crucial to a country's economy since they help to create employment opportunities, provide as a source of raw materials for a variety of industries, and provide food, money, medicine, and energy. Due to the world's constantly expanding human population, the world's resources are currently being utilised to their maximum capacity. The world's forest cover has decreased due to human encroachment as a result of population pressure.

Mapping

collection of thematic and quantitative baseline data in geographic format.

Measuring

Regorous mapping process by quantifying and documenting the attributes of phenomena.

Modeling

process of describing a system under study through precise and typically mathematical relations of inputs and outputs, and to simulate the present, past or futrue behavior.

Monitoring

Regular assessment of the conditions by recording the shifts or changes in nautral phenomena and human activities.

fallen short of expectations.

Fig.10.5 Resource Assessment Method

Ultimately, the depletion of natural resources has resulted in an increase in the cost of life, changes in weather patterns, and a loss in the economic, social, and cultural benefits derived from their use (Tiwari,2017).

Given these limitations, it is crucial to effectively manage these resources. In the realm of regulated natural resources, several management practices have been proposed with the aim of achieving this objective. While some practices have been successful, others have

However, recent advancements in information technology have led natural resource managers to increasingly emphasize the utilization of remote sensing, GIS, and GPS technologies in resource management. These technologies offer a platform for managers to gather valuable data and information, enabling them to make well-informed decisions regarding long-term resource development. Remote sensing, GIS, and GPS have proven to be powerful tools for surveying, identifying, classifying, mapping, monitoring, and tracking changes in the composition and distribution of various types of Earth resources.

Table10.2 Geospatial technologies in Natural Resource Appraisal

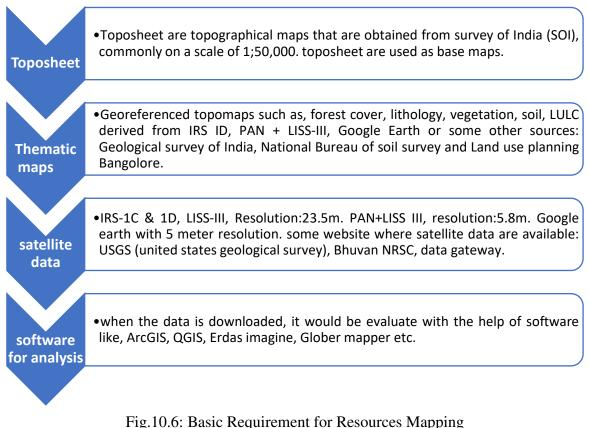
Areas	Technology and their Applications
Land	Detection of changes in land use and land cover through the utilization of maps
	and information derived from satellite data.
	Characterization and management of land resources, as well as land use
	planning, achieved by creating soil maps for districts and the entire country.
	Management of arid lands, including the mapping of deserts and arid regions

UNIT 10 - USE OF GIS AND REMOTE SENSING......

	utilizing satellite data.
	Creation of GIS maps for assessing desertification and wind erosion.
	• Characterized and delineated dryland/ rainfed areas including drought
	prone areas of the country.
	• Developed crop weather relationships and climate-based crop planning.
Soil	• Soil resource mapping using image interpretation; field mapping and
	laboratory analysis and cartography and printing.
	• Satellite /Aerial imagery-based site selection and mapping soil
	properties (texture, slope, type).
	• GIS based soil maps for analysis and assessments.
Сгор	• Drone/UAV based monitoring of crop-type and yield.
	• Onboard automated sensors for crop disease detection.
	• Hyperspectral and LIDAR imageries for early disease detection.
	• GIS based maps for crop related data.
Fertilizers	• Variable rate application for precision farming.
Pesticides	• GPS/GNSS based machineryand hand-held devices for spraying,
Insecticides	harvesting, distribution, tilling, ploughing, threshing etc.
Nutrients	• Satellite based mapping of soil health and nutrient management.
Weed	
Water and	• Satellite/ Aerial imagery-based mapping land use, drainage pattern,
Irrigation	topography etc.
	• Water management by rain water harvesting based on satellite
	mapping.
	• Hyperspectral and LIDAR imageries for irrigated area.
	Computer based automated irrigation systems
	• Watershed management by satellite-based mapping and using GIS for
	delineation.

Fig.10.6 Basic Requirement for Resources Mapping

Source: Mahesh Gaur, C.B. Pandey, & R.K. Goyal, 2016.



Source: Mahesh Gaur, C.B. Pandey, & R.K. Goyal, 2016.

10.3.1 LAND USE/LAND COVER MAPPING

GIS and remote sensing data can be used to map various types of land use and land cover, including agriculture, urban areas, forests, wetlands, etc. This information is essential for understanding resource distribution, identifying land suitability for various purposes, and assessing the impacts of land use changes on resources. Here's how they are used:

• **Data Acquisition**: The first step in mapping land use and land cover is to gather satellite images. Choosing a satellite image for mapping entirely depends on the user's needs. You must choose low resolution imagery from satellites for regional mapping. However, one must choose high resolution imagery from satellites for detailed mapping at larger scales. If necessary, a satellite image should be adjusted geometrically and radiometrically after being acquired. To enhance the quality of a satellite image, image enhancement can be done.

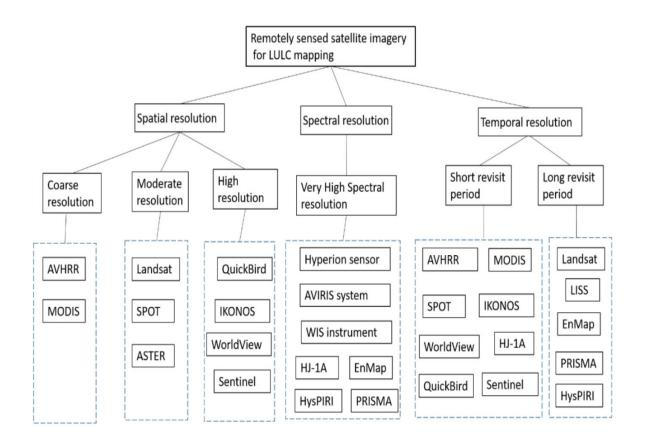


Fig.10.7 Types of Remotely satellite imagery for LULC mapping. Source: Zhang,2022.

• **Image Classification:**Different strategies are used to analyse and categorise remote sensing data.Image classification algorithms are applied to categorize pixels or image segments into different land cover classes. This step helps in identifying and mapping land use patterns and changes over time.The most commonly used classification include:

1. Unsupervised classification

This kind of classification relies solely on software analysis of an image without usersupplied sample classes. Grouping pixels with similar traits is required for this. The computer employs algorithms to identify related pixels and classify them. The user can choose the software's algorithm and the desired number of output classes, but this does not additionally assist with categorization. However, the user must have knowledge of the area being classified (such as marshy land, developed regions, coniferous forests, etc.)

UNIT 10 - USE OF GIS AND REMOTE SENSING......



Steps involved in unsupervised classification for LULC maps:

2. Supervised classification

In supervised classification, you choose training samples and categorise your image in accordance with the samples you've selected. Your training samples are essential because they will determine which class each pixel inherits in your overall image. Training samples (also known as testing sets or input classes) are selected based on the knowledge of the user. The user also sets the bounds for how similar other pixels must be to group them together. These bounds are often set based on the spectral characteristics of the training area, plus or minus a certain increment (often based on "brightness" or strength of reflection in specific spectral bands) (venukumar,2022).

steps involved in supervised classification for LULC map.



• Change detection: The primary focus in generating land use map data is on change detection. Given the ongoing increase in population and its impact on natural resources, it is crucial for governments to prioritize the monitoring and proper management of these resources. Monitoring the transition of land use and land cover from rural to urban areas is essential for both monitoring current conditions and forecasting future needs, aiding in effective planning and management. Accurate change detection analysis necessitates the use of multispectral and multi-temporal satellite images, as well as high-resolution satellite imagery tailored to project requirements.

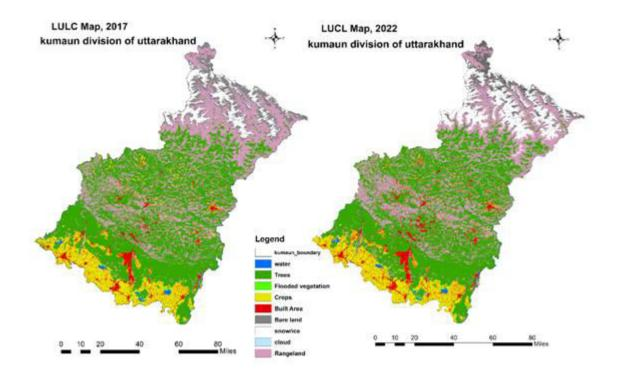


Fig.10.8 LULC change detection map.

• **Resource Assessment:**Land use and land cover mapping using remote sensing and GIS support resource appraisal activities. By understanding the distribution and extent of various land cover classes, it becomes possible to assess natural resources such as forests, agricultural lands, water bodies, and urban areas. These assessments help in evaluating the availability and potential of resources and informing planning and decision-making processes.



Fig.10.9 Application of LULC maps in different fields.

10.3.2 ASSESSMENT OF WATER RESOURCES

Remote sensing (RS) and GIS are applied in the assessment, development, and planning of available water resources. Effective consumption of water resources is important to meet future demand (khushwaha, 2022). Here are some specific applications of Remote Sensing and GIS in water resource management.

- Water Availability Assessment: Remote sensing helps monitor water bodies, such as lakes, reservoirs, and rivers, by providing data on water levels, surface area, and changes over time. GIS can integrate this information with hydrological models to assess water availability and predict water scarcity or floods.
- **Drought Monitoring and Assessment:** Remote sensing data, including satellite imagery and meteorological data, can be used to monitor vegetation health, soil moisture, and water stress indicators. GIS tools can integrate and analyse this data to identify areas affected by drought, assess the severity, and support decision-making for water allocation and conservation measures.
- Flood Mapping and Prediction: Remote sensing techniques, such as radar and optical imagery, enable the mapping of flood-prone areas and the monitoring of flood extents during extreme events. GIS-based flood models and real-time monitoring systems help in flood prediction, evacuation planning, and emergency response.
- Water Quality Monitoring: Remote sensing can detect and monitor water quality parameters, including turbidity, chlorophyll-a concentration, and algal blooms. GIS enables the spatial analysis of water quality data, identifying pollution sources, and assisting in the design of water treatment strategies.
- Watershed Management: Remote sensing and GIS facilitate the delineation and characterization of watersheds, including land use/land cover mapping, slope analysis, and hydrological modeling. This information aids in identifying critical areas for conservation, managing erosion, and planning the optimal location of reservoirs, dams, and irrigation systems.

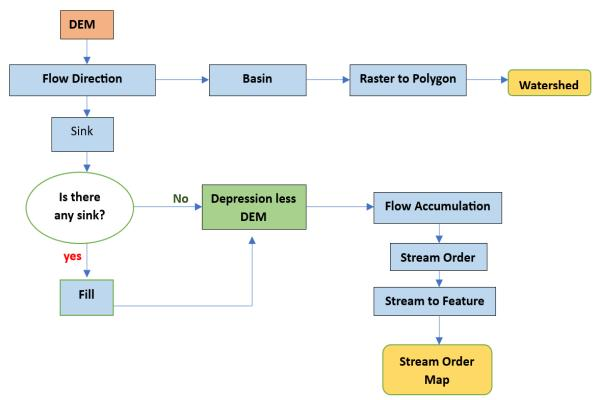


Figure:10Methodology for watershed delineation in ArcGIS software. Fig.10.10 Methodology for watershed delineation in ArcGIS software.

- Water Infrastructure Planning: GIS supports the planning and design of water infrastructure projects, such as pipelines, canals, and water supply networks. It helps optimize routing, assess the impact on the environment and socio-economic factors, and enables efficient maintenance and asset management.
- Wetland Conservation: Remote sensing data and GIS provide valuable information for mapping and monitoring wetland ecosystems. This includes assessing wetland extent, biodiversity mapping, and tracking changes over time. It supports the conservation and management of wetlands for water purification, flood control, and habitat preservation.
- Groundwater Management: Remote sensing techniques, such as satellite-based radar interferometry, can monitor changes in land surface elevation and subsidence, indicating groundwater depletion or recharge. GIS tools can integrate these measurements with hydrological models to support sustainable groundwater management practices.

INTEXT QUESTIONS:

- 5. Why is change detection important in creating land use maps.
- 6. How can remote sensing and GIS contribute to drought monitoring and assessment?

10.3.3 MINERALS EXPLORATION

Remote sensing and GIS are extensively used in mineral exploration to identify and map potential mineral deposits. The following methodology outlines the key steps involved:

- Data Acquisition: Remote sensing data, including satellite imagery and aerial photographs, are acquired for the study area. High-resolution multispectral or hyperspectral imagery is preferred to capture detailed spectral information. Additionally, airborne LiDAR data may be obtained to derive topographic features.
- **Pre-processing:** The acquired remote sensing data undergo preprocessing steps to enhance their quality and usability. This includes radiometric and atmospheric corrections, georeferencing, mosaicking (if multiple images are used), and resampling to a consistent spatial resolution.
- Geological and Structural Analysis: Remote sensing data are analysed to identify geological and structural features relevant to mineral deposits. Visual interpretation of the imagery can help identify lithological variations, fault lines, fractures, and other geological indicators. Image enhancements, such as band ratioing or principal component analysis (PCA), can highlight subtle mineral signatures.
- Mineral Mapping: Spectral analysis techniques are applied to identify mineral signatures from the remote sensing data. Spectral libraries and spectral angle mapping (SAM) are commonly used to match the spectral signatures of known minerals. Spectral indices, such as the Normalized Difference Vegetation Index (NDVI) or the Iron Oxide Index (IOI), can help detect specific minerals, such as vegetation or iron oxides.
- Image Classification: Supervised or unsupervised image classification is performed to categorize the land cover into mineral classes. Training samples are selected based on known mineral occurrences, and classification algorithms, such as maximum likelihood or support vector machines (SVM), are used to classify the pixels or image segments into different mineral classes.

- Integration with Geological and Geophysical Data: The mineral mapping results from remote sensing data are integrated with geological and geophysical data, such as geological maps, geophysical surveys, and drilling data. This helps validate and refine the identified mineral potential zones and assists in target prioritization.
- Field Validation: Field surveys are conducted to validate the remote sensing and GIS-based findings. Geological mapping, rock sampling, and geochemical analysis are performed in the identified mineral potential zones to confirm the presence of minerals and assess their economic viability.
- **Spatial Analysis and Targeting:** GIS tools are utilized to analyse the spatial relationships between the identified mineral potential zones and other relevant spatial data, such as infrastructure, land tenure, and environmental considerations. This helps in prioritizing exploration targets and optimizing exploration planning.
- **Reporting and Decision-Making:** The results of the remote sensing and GIS analysis, along with the field validation findings, are compiled into reports for stakeholders, including mining companies and regulatory agencies. The information generated through remote sensing and GIS analysis aids decision-making processes related to mineral exploration investments and resource assessment.

10.3.4 FOREST INVENTORY AND MANAGEMENT

Geospatial technologyprovides valuable tools and techniques for collecting, analysing, and visualizing data related to forests. Here are some detailed analyses where remote sensing and GIS are utilized in forest resources:

- Forest Cover Mapping: Remote sensing data, particularly satellite imagery, can be used to map and monitor forest cover over large areas. Using different spectral bands and indices, such as Normalized Difference Vegetation Index (NDVI), vegetation density, and forest type can be identified and classified.
- Change Detection: Remote sensing allows for the comparison of different time periods to detect changes in forest cover and land use. By analysing multispectral imagery, GIS can help identify deforestation, forest degradation, regrowth, or land conversion, providing essential information for forest management planning.
- Forest Health Assessment: Remote sensing data, such as hyperspectral imagery, can provide valuable information about the health and condition of forests. By analysing

specific spectral signatures, GIS can help identify stressed or diseased trees, invasive species, or areas affected by pests and diseases.

- **Biomass Estimation:** Remote sensing data, such as LiDAR (Light Detection and Ranging) and synthetic aperture radar (SAR), can be used to estimate forest biomass. By capturing the vertical and structural information of forests, these techniques assist in quantifying the amount of carbon stored in trees, aiding in carbon accounting and climate change mitigation efforts.
- Forest Inventory Planning: GIS can be used to design and optimize forest inventory networks. By considering various factors such as accessibility, topography, and existing forest information, GIS-based tools can help determine the most effective sample plots or transects for ground-based inventory data collection.
- Forest Fire Mapping and Management: Remote sensing and GIS can be employed to detect and monitor forest fires in real-time. Satellite imagery and thermal sensors can identify active fire locations, monitor fire spread, and assist in post-fire analysis, enabling timely responses for fire suppression and management activities.
- Habitat Analysis and Biodiversity Mapping: GIS can integrate remote sensing data with other environmental data, such as topography, climate, and soil characteristics, to assess habitat suitability for various species. By mapping biodiversity hotspots and identifying key ecological corridors, these tools aid in conservation planning and sustainable forest management.
- Forest Planning and Decision Support: GIS-based spatial analysis provides a platform for integrating diverse datasets and generating actionable insights for forest management decision-making. By overlaying information on land ownership, infrastructure, socioeconomic factors, and ecological considerations, GIS can support forest planning, zoning, and optimizing resource allocation.

10.3.5 AGRICULTURE PRACTICES

Remote sensing and Geographic Information Systems (GIS) play crucial roles in agriculture by providing valuable tools for mapping and monitoring agricultural practices. Here are some key applications of remote sensing and GIS in agriculture:

• **Crop Monitoring:** Remote sensing allows the collection of data about crop health, growth, and vigor. Satellite imagery and aerial photography can capture spectral information, which helps assess crop conditions, identify nutrient deficiencies, detect

diseases, and monitor irrigation needs. GIS platforms can integrate these remote sensing data with field data, weather data, and historical records to create comprehensive crop monitoring systems.

- Land Use Mapping: Remote sensing and GIS can be used to classify and map agricultural land use. Satellite imagery with high spatial resolution can identify different crop types, distinguish between cultivated and fallow land, and detect land cover changes over time. These maps help in land management decisions, crop rotation planning, and estimating agricultural productivity.
- **Precision Agriculture:** Remote sensing and GIS enable precision agriculture techniques, which optimize input usage and increase efficiency. By integrating remote sensing data with GIS, farmers can create prescription maps for variable rate application of fertilizers, pesticides, and water. This targeted approach reduces costs, minimizes environmental impact, and maximizes yield.
- **Yield Estimation:** Remote sensing, coupled with GIS, facilitates accurate and timely yield estimation. By analysing crop characteristics such as canopy cover, biomass, and chlorophyll content from satellite or drone imagery, GIS models can estimate crop yields at different spatial scales. This information helps farmers in decision-making processes related to harvest planning, storage, and marketing.
- Soil Analysis and Mapping: Remote sensing and GIS assist in soil analysis and mapping by integrating satellite or airborne imagery with ground truth data. By capturing spectral signatures related to soil properties like moisture, organic matter content, and nutrient levels, GIS models can create soil maps. These maps aid in soil resource management, site-specific nutrient application, and precision farming practices.
- Pest and Disease Monitoring: Remote sensing and GIS technologies are valuable for detecting and monitoring pests and diseases in agricultural fields. Remote sensing data can identify specific spectral signatures associated with infestation or disease outbreaks, enabling early detection and targeted interventions. GIS platforms integrate these data with geographic and climatic information, helping farmers implement effective pest management strategies.
- Water Management: Remote sensing and GIS assist in monitoring and managing water resources in agriculture. By analysing satellite data and using GIS models, farmers can assess soil moisture levels, track water usage, and detect irrigation

inefficiencies. This information enables efficient irrigation scheduling, water conservation, and drought mitigation.

10.3.6 COASTAL AND MARINE RESOURCES

Remote sensing and Geographic Information Systems (GIS) play crucial roles in the assessment, management, and conservation of coastal and marine resources. Here is a detailed analysis of their uses in these domains:

- Coastal and Marine Resource Mapping: Remote sensing data, such as satellite imagery, aerial photography, and LiDAR, can be utilized to create detailed maps of coastal and marine environments. These maps provide valuable information about shoreline dynamics, bathymetry, seafloor characteristics, coastal vegetation, and land use/land cover patterns. GIS is then used to integrate and analyse these spatial datasets, enabling better decision-making for resource management.
- Habitat Mapping: Remote sensing and GIS are used to map and monitor various marine habitats, including coral reefs, seagrass meadows, and mangrove forests. By analysing satellite imagery and aerial photographs, scientists can identify and classify these habitats, assess their health, and track changes over time. This information aids in conservation efforts, identifying areas of vulnerability, and guiding habitat restoration projects.
- Coastal Erosion and Flooding Studies: Remote sensing data is instrumental in studying coastal erosion and flooding processes. Satellite imagery helps track shoreline changes, erosion hotspots, and areas prone to flooding. Combined with GIS analysis, it enables the identification of vulnerable coastal areas, helps in coastal zone management, and assists in developing strategies to mitigate erosion and flooding impacts.
- Water Quality Monitoring: Remote sensing sensors can detect water quality parameters, such as chlorophyll-a concentration, turbidity, and sea surface temperature. By using satellite imagery, researchers can assess the spatial and temporal variations in water quality, monitor harmful algal blooms, identify pollution sources, and support the management of coastal ecosystems.
- **Fisheries Management**: Remote sensing data and GIS are valuable tools for fisheries management. Satellite imagery helps identify potential fishing zones by detecting oceanographic features such as temperature fronts, upwellings, and plankton blooms.

GIS is used to integrate this information with other spatial data, such as fishing vessel location, catch data, and oceanographic models, allowing for better understanding of fish distribution patterns, predicting fish stocks, and implementing sustainable fishing practices.

- Marine Protected Area (MPA) Planning: Remote sensing and GIS assist in the design and management of MPAs. Satellite imagery can be used to identify areas of high biodiversity, coral reef ecosystems, and other important marine habitats. GIS analysis is then employed to assess the connectivity between different protected areas, evaluate potential threats, and optimize the location and size of MPAs for maximum ecological effectiveness.
- Oil Spill Monitoring: Remote sensing data, such as synthetic aperture radar (SAR) imagery, is widely used for oil spill detection and monitoring in coastal and marine environments. SAR sensors can detect oil slicks and track their movement, assisting in emergency response efforts and minimizing the environmental impact of oil spills.

INTEXT QUESTIONS:

7. What techniques are commonly used for mineral mapping using remote sensing data?

8. How is remote sensing data, particularly synthetic aperture radar (SAR) imagery, used in oil spill monitoring?

10.4 SUMMARY

Remote sensing and GIS technologies play a crucial role in facilitating the efficient acquisition, analysis, visualization, and decision-making processes in resource assessment. They enhance our understanding of Earth's resources and support the implementation of sustainable resource management practices. With the growing human population and increasing demands on natural resources, remote sensing and GIS serve as valuable tools for effectively and optimally managing these limited and invaluable assets. Geospatial data plays a significant role in identifying and evaluating the factors that affect resource utilization. By comprehensively understanding these factors, responsible decisions can be made to ensure the sustainable utilization of natural resources, meeting the needs of both current and future generations.

10.5GLOSSARY

Change Detection: Change detection is a geographic information system (GIS) technique used to analyse and compare the alterations that have occurred in a particular geographical area between two different time periods.

Digital Image Processing: Digital image processing involves the numerical manipulation of digital values associated with an image, with the objective of extracting valuable information about the surface phenomena it represents.

Electromagnetic Radiation (EMR): Electromagnetic radiation (EMR) is the energy that travels through space or a medium at the speed of light.

Electromagnetic Spectrum: The continuum of EMR that ranges from short wave high frequency cosmic radiations to long wavelength low frequency radio waves.

GPS:The Global Positioning System (GPS) is a utility owned by the United States that offers positioning, navigation, and timing services to users. The system is comprised of three segments: the space segment, the control segment, and the user segment.

Lidar Imagery:Light Detection and Ranging (lidar) is a technology utilized for generating detailed models of ground elevation, achieving a vertical accuracy of 10 centimetres (4 inches).

Sensor: A sensor refers to any device, whether imaging or non-imaging, that receives electromagnetic radiation (EMR) and converts it into a signal that can be captured and displayed as either a photographic or digital image.

Spectral Band: The range of the wavelengths in the continuous spectrum such as the green band ranges from 0.5 to .6 μ and the range of NIR band 0.7 to 1.1 μ .

Synthetic Aperture Radar: Synthetic Aperture Radar (SAR) is a form of active data collection in which a sensor emits its own energy and measures the amount of energy reflected back upon interaction with the Earth.

UAV: An unmanned aerial vehicle, is an aircraft that carries no human pilot or passengers on board.

10.6 ANSWER TO CHECK YOUR PROGRESS

The first Indian Remote Sensing (IRS) satellite, IRS-1A, was launched in 1988.

Remote sensing is the process of gathering information about the Earth's surface and atmosphere using sensors and instruments located at a distance from the target area. It involves the detection and measurement of electromagnetic radiation reflected or emitted by objects on the Earth's surface.

A. Source of Energy (Sun or Self emission)

B. Transmission of energy from the source to the surface of the earth

- C. Interaction of Energy with the object and subsequent reflection and emission
- D. Transmission of energy from the object to the sensor
- E. Recording of energy by the sensors (Photographic or non-photographic sensors)
- F. Transmission of the recorded information to the ground station
- G. Conversion of the data into digital or hard copy image

H. Data Analysis.

Some notable software packages for GIS analysis include different versions of ARC View, ARC Info, Map Info, ARC GIS, AutoCAD Map, and others.

Change detection is important in creating land use maps because it helps monitor and manage natural resources, particularly in response to population growth and urbanization. By detecting changes in land use and land cover, governments can better plan and manage resources and forecast future needs.

Remote sensing data, including satellite imagery and meteorological data, can be used to monitor vegetation health, soil moisture, and water stress indicators. GIS tools can integrate and analyze this data to identify areas affected by drought, assess severity, and support decision-making for water allocation and conservation measures.

Spectral analysis techniques, such as spectral libraries and spectral angle mapping (SAM), are used to identify mineral signatures. Spectral indices, such as the Normalized Difference Vegetation Index (NDVI) or the Iron Oxide Index (IOI), can also help detect specific minerals.

Remote sensing data, such as SAR imagery, is widely used for oil spill detection and monitoring in coastal and marine environments. SAR sensors can detect oil slicks and track

their movement, aiding in emergency response efforts and minimizing the environmental impact of oil spills.

10.7 REFERENCES

Gaur, M., Pandey, C.B., and Goyal R.K, (2016). *Remote sensing for Natural Resource Management and Monitoring*. Scientific Publishers, India. pp. 64-66.

Harahsheh, H. 2001. Development of Environmental GIS database and its application to Desertification study in Middle east- A remote sensing and GIS application.Graduate School of Science and Technology. Chiba University, Japan.

Tao Pei, Jun Xua, Yu Liub, Xin Huangc, Liqiang Zhang, Weihua Dong, Chengzhi Qina, Ci Songa, Jianya Gong, and Chenghu Zhou, (2021). GIScience and remote sensing in natural resource and environmental research: Status quo and future perspectives. *Geography and Sustainablility, Elesevier*.

Tiwari, M., katare, V., 2017. Natural Resource Mapping for Development Plan Using Geospatial Technology. *Journal of Resources Development and Management*. ISSN 2422-8397.vol.32. pp.38-45.

Zhang, C., et.al. 2022.Land Use and Land cover Mapping in the Era of Big Data. *Land*, *MDPI*.

10.8 TERMINAL QUESTIONS

- 1. What is the definition of GIS (Geographic Information System) and RS (Remote Sensing), and how do they contribute to natural resource appraisal?
- 2. What is the role of electromagnetic energy in remote sensing, and how is it measured in terms of wavelength or frequency?
- 3. What are the steps involved in the acquisition of satellite images for land use and land cover mapping, and how does the choice of satellite imagery depend on the mapping requirements?
- 4. In the assessment, development, and planning of water resources, what are the specific applications of remote sensing and GIS?
- 5. What are the key steps involved in mineral exploration using remote sensing and GIS?

BLOCK-4 RESOURCE DEVELOPMENT & POLICY MAKING

UNIT 11 - GENDER ISSUES AND LIVELIHOOD ISSUES IN NATURAL RESOURCE MANAGEMENT

11.1 OBJECTIVES

11.2 INTRODUCTION

11.3 GENDER ISSUES AND LIVELIHOOD ISSUES IN NATURAL RESOURCE MANAGEMENT

11. 4SUMMARY

11.5 GLOSSARY

11.6 ANSWER TO CHECK YOUR PROGRESS

11.7 REFERENCES

11.8 TERMINAL QUESTIONS

11.1 OJECTIVES

After studying this unit, you would be able to:

- To explore how diverse approaches to natural resource management affect livelihood strategies, with a special emphasis on vulnerable populations.
- To detect and investigate current gender gaps in natural resource access and control, with the goal of promoting equal opportunities and rights for both genders.
- To examine and understand how gendered dynamics and perspectives affect decisionmaking in the regulation of natural resources
- To offer policy ideas and guidance for incorporating livelihood and gender issues into resource governance frameworks. The aim is to guarantee equity and sustainability in resource management.

11.2 INTRODUCTION

The role of gender and livelihood issues is of utmost importance when it comes to the management of natural resources. As societies grapple with the intricate challenges of sustainable development and environmental conservation, it is increasingly clear that the dynamics of gender and considerations related to livelihood significantly impact how natural resources are utilized, distributed, and managed. Recognizing the interconnections between gender, livelihoods, and natural resource management is essential in order to achieve inclusive and fair outcomes that promote both environmental sustainability and social justice.

In the past, natural resource management has often disregarded the diverse roles, needs, and perspectives of women, men, and gender minorities, adopting a gender-blind approach. However, this lack of attention undermines the effectiveness of resource management strategies, perpetuates existing inequalities, and fails to harness the full potential of all members of a community. Gender inequality, unequal access to resources, and the marginalization of certain groups can hinder efforts towards sustainable development and worsen environmental degradation.

On the other hand, livelihoods encompass the various ways in which individuals and communities secure their basic needs, economic opportunities, and social well-being. The availability and sustainable use of natural resources play a fundamental role in shaping livelihood strategies, which may involve activities such as agriculture, forestry, fishing, and other resource-dependent practices. However, the management, allocation, and control of

these resources can have significant implications for different genders and livelihood groups, particularly for those who heavily rely on natural resources for their sustenance and economic stability.

This unit examines the intricate relationship between gender, livelihoods, and natural resource management. It explores the gendered aspects of accessing and controlling resources, as well as decision-making processes, highlighting the existing disparities and their consequences for sustainable development. Additionally, it explores the intersectionality of livelihoods and natural resource management, recognizing the diverse livelihood strategies pursued by different gender groups and the challenges they face in the context of changing environmental conditions.

By shedding light on these issues, this unit aims to contribute to a more comprehensive understanding of the complexities involved in natural resource management. It emphasizes the importance of integrating gender perspectives and livelihood considerations into policy and decision-making processes in order to foster inclusive, sustainable, and equitable outcomes for both people and the environment. Through such an integrated approach, we can strive towards a future where natural resources are managed in a way that respects gender rights, promotes livelihood resilience, and safeguards the well-being of both current and future generations.

11.3 GENDER AND LIVELIHOOD ISSUE IN NATURAL RESOURCE MANAGEMENT

The existing literature extensively traces the origins of discussions surrounding the intersection of gender and the environment. In general, two main threads can be identified, which align with (1) efforts to address gender-blindness in development policy and practice through liberal approaches, and (2) relational perspectives that highlight power dynamics between men and women. Both perspectives acknowledge that gender influences individuals' environmental experiences due to the distinct daily activities and responsibilities undertaken by men and women. Consequently, men and women have different interests in natural resource management due to their specific roles, responsibilities, and knowledge. Accordingly, gender is recognized as a crucial factor in shaping ecological changes, sustainable livelihoods, and prospects for sustainable development.

There are several challenges of gender and livelihood in the perspective of natural resource management include gender disparities in access to and control over resources, Gendered division of labour, gender-based violence and insecurity, climate change impacts and many more. To tackle these challenges, it is necessary to incorporate a gender lens into policies, programs, and institutions related to natural resource management. This entails promoting equality between genders and empowering women, while acknowledging and appreciating their expertise and contributions. It also involves ensuring that women have a meaningful say in decision-making processes. Additionally, it is important to invest in initiatives that are responsive to gender issues, granting women access to resources, facilitating skills development, and offering alternative livelihood options. Such investments can contribute to strengthening women's resilience and improving their overall welfare amidst evolving resource conditions.

Unveiling Gender Disparities: Revealing Inequalities in Access and Control of Natural Resources

In the field of resource management, the existence of gender disparities in accessing and controlling natural resources has long been disregarded. However, it is imperative to acknowledge and comprehend these disparities in order to achieve sustainable development, environmental conservation, and social justice. This section explores the profound gender inequalities surrounding the access and control of natural resources, shedding light on their implications for individuals and communities.

Gendered Obstacles to Resource Access

Accessing natural resources often presents significant barriers for women and gender minorities. Cultural norms, discriminatory practices, and limited decision-making power frequently constrain their participation in resource-dependent activities. Traditional gender roles and divisions of labour confine women to domestic realms, denying them access to economic opportunities and involvement in resource governance processes.

Control and Ownership of Resources

Gender disparities also manifest in the domain of resource control and ownership. Men tend to exert greater control over critical resources such as land, forests, and water, while women's rights to property and resource ownership are often restricted or disregarded. This unequal distribution of resource control perpetuates gender inequality and reinforces power imbalances within communities.

Impacts on Livelihoods

Gender disparities in resource access and control have profound consequences for livelihoods. Women, who frequently serve as primary providers of food and income for their families, may experience reduced access to land, credit, and technology, thereby limiting their agricultural productivity and economic opportunities. Gender-based inequalities in resource allocation can result in disparities in income generation, exacerbating poverty and impeding livelihood sustainability.

Environmental Stewardship and Gender

Gender disparities in resource management also impact environmental stewardship. Research has demonstrated that women possess extensive traditional knowledge and skills related to resource management, playing a vital role in sustainable resource use and conservation. However, their contributions are often undervalued, and their voices are marginalized in decision-making processes, leading to suboptimal resource management practices.

Addressing Gender Disparities

Addressing gender disparities in resource access and control necessitates a multifaceted approach. This includes empowering women and marginalized groups by providing education, legal rights, and access to resources and decision-making platforms. Encouraging gender-responsive policies and programs that promote equitable resource access and ensure meaningful participation of women in resource management processes is crucial. Engaging men and challenging gender norms and stereotypes are also vital for achieving transformative change.

Thus, unveiling gender disparities in natural resource access and control is essential for promoting inclusive and equitable resource management. Recognizing and addressing these disparities not only advances gender equality but also enhances outcomes in sustainable development. By fostering gender-responsive policies, empowering women, and challenging traditional gender roles, we can pave the way for more inclusive and sustainable resource governance, benefiting individuals, communities, and the environment as a whole.

Examining Livelihood Vulnerabilities: Understanding the Impact of Natural Resource Management on Livelihood Strategies

The realm of natural resource management significantly influences how individuals and communities secure their fundamental needs, economic prospects, and overall social wellbeing. This section explores the vulnerabilities that arise in livelihood strategies due to the practices of natural resource management, emphasizing the importance of comprehending these impacts for the sake of sustainable development and fair resource governance.

Dependence on Natural Resources

Numerous communities worldwide heavily rely on natural resources for their livelihoods. Activities like agriculture, forestry, fishing, and other endeavours reliant on resources form the backbone of their economic stability and overall welfare. However, the availability and sustainable utilization of these resources can be influenced by various factors, including policies regarding resource management, the impact of climate change, and competing interests, ultimately affecting the strategies employed to sustain livelihoods.

Resource Degradation and Impaired Livelihoods

Practices of unsustainable resource management, such as deforestation, overfishing, and land degradation, can have detrimental effects on livelihoods. Depletion of resources and environmental degradation directly impact the productivity and viability of livelihood activities. For example, deforestation can decrease the availability of timber for construction and fuelwood, thereby impacting livelihoods dependent on these resources. Reduced access to resources undermines the resilience and sustainability of livelihood strategies.

Displacement and Land Loss

Large-scale projects involving resource extraction or conservation initiatives can result in the displacement of communities and the loss of their access to land and natural resources. Displacement disrupts established livelihood strategies, leading to income loss, food insecurity, and social dislocation. Additionally, land seizures and the allocation of resources to powerful entities often marginalize local communities, further exacerbating vulnerabilities associated with livelihoods.

Inequitable Allocation of Resources

The allocation of natural resources often exhibits inequalities, particularly concerning access and control. Power imbalances and discriminatory practices put marginalized groups, including women, indigenous communities, and small-scale farmers, at a disadvantage. Unequal access to resources limits livelihood opportunities and perpetuates poverty and social disparities, underscoring the necessity of addressing these inequities in the allocation of resources.

Climate Change and Changing Environmental Conditions

Climate change and environmental degradation pose additional challenges to livelihood strategies. Shifting weather patterns, an increased frequency of natural disasters, and the decline of natural resources disrupt traditional livelihood activities and diminish productivity. Vulnerable groups, such as small-scale farmers and coastal communities, are particularly affected, necessitating adaptive strategies and support to maintain their livelihoods in the face of changing environmental conditions.

Developing Resilient Livelihood Strategies

To address vulnerabilities in livelihood strategies, it is crucial to cultivate resilience within communities. This entails diversifying livelihood approaches, promoting sustainable resource management practices, and providing access to alternative income-generating opportunities. Support for education, training, and technology transfer can enhance the adaptive capacity of communities, enabling them to withstand shocks and adapt to evolving environmental conditions.

Thus, examining the vulnerabilities in livelihood strategies resulting from practices of natural resource management is imperative for promoting sustainable development and equitable resource governance. Addressing these vulnerabilities necessitates a comprehensive approach encompassing sustainable resource management, equitable allocation of resources, and support for resilient livelihood strategies. By acknowledging and mitigating the impacts of natural resource management on livelihoods, we can strive towards inclusive and sustainable development that enhances the well-being of communities and ensures a more equitable distribution of benefits derived from natural resources.

Recognizing Intersectionality: Exploring Diverse Livelihood Experiences across Gender Groups

Livelihood experiences are influenced not only by gender but also by various intersecting factors like race, class, ethnicity, disability, and other social identities. It is essential to grasp the intricacies of intersectionality to fully comprehend the diverse obstacles and opportunities faced by different gender groups regarding their livelihoods.

Intersectionality and Gender

Intersectionality recognizes that individuals possess multiple social identities that intersect and interact to shape their experiences. When examining the relationship between gender and livelihoods, it is crucial to consider how other aspects of identity, such as race or class, intersect with gender, leading to distinct challenges and advantages for different groups.

Gender and Livelihoods

Gender significantly shapes livelihood opportunities and outcomes. Traditional gender roles often restrict women's access to education, resources, and economic opportunities. Women may encounter discrimination and exclusion in the labor market, resulting in lower wages, limited job options, and precarious working conditions. Conversely, men's roles and expectations also impact their livelihood experiences, including responsibilities to provide for their families and the pressure to engage in physically demanding or high-risk occupations.

Intersectionality and Livelihood Experiences

Intersectionality emphasizes that gender experiences are not uniform for all women or all men. For instance, women from marginalized racial or ethnic groups may face multiple layers of discrimination, making it even more challenging for them to access resources and secure decent livelihoods. Similarly, men from economically disadvantaged backgrounds may encounter unique barriers to achieving economic stability. Recognizing these intersecting dimensions is crucial for understanding and addressing the diverse needs and experiences of different gender groups.

Implications for Policy and Programming

Intersectional approaches necessitate policymakers and practitioners to move beyond a onesize-fits-all perspective and develop customized interventions that consider the specific challenges faced by different gender groups. This involves acknowledging and addressing structural inequalities that intersect with gender, such as racial discrimination, economic disparities, and unequal access to resources. Inclusive policies and programs should promote equal opportunities, dismantle discriminatory practices, and provide targeted support to marginalized groups.

Empowerment and Collaboration

Intersectionality calls for empowering individuals and communities across gender groups through fostering collaborations and partnerships. This includes involving marginalized groups in decision-making processes, amplifying their voices, and recognizing their expertise. By embracing diverse perspectives and experiences, stakeholders can work together to design inclusive strategies that tackle the complex challenges faced by different gender groups.

Data Collection and Research

Thorough data collection and research are crucial for understanding the intersectional dynamics of gender and livelihoods. Gathering disaggregated data based on gender, race, ethnicity, and other relevant dimensions can provide insights into the specific challenges faced by different groups. Additionally, research studies should explore the intersecting factors that shape livelihood experiences to inform evidence-based policies and interventions.

By acknowledging intersectionality and gaining an understanding of the diverse livelihood experiences across gender groups, policymakers, practitioners, and researchers can develop more inclusive and effective approaches to promote gender equality, social justice, and sustainable livelihoods for everyone.

Decoding Decision-Making: Uncovering Gender Perspectives in Natural Resource Governance

Comprehensive comprehension of gender perspectives is crucial for effective governance of natural resources. By analysing how gender influences resource management, valuable insights can be uncovered to enhance the inclusivity and sustainability of governance initiatives.

Gendered Power Dynamics

Gender intersects with power dynamics in natural resource governance. Historically, decision-making structures have been dominated by men, resulting in the marginalization and

exclusion of women. Addressing these power imbalances is essential to promote gender equality in resource governance and ensure the consideration of women's voices.

Diverse Knowledge and Expertise

Gender influences individuals' knowledge and expertise in natural resource management. Women often possess unique insights derived from their roles as primary caregivers, their close connection to local ecosystems, and their traditional knowledge. Integrating this diverse knowledge into decision-making processes can lead to more comprehensive and sustainable resource governance strategies.

Access to Resources

Gender inequalities can restrict women's access to and control over natural resources. Discriminatory norms, laws, and practices often limit women's land rights, access to water sources, and participation in forest management. Ensuring equitable access to resources is vital for promoting gender-responsive governance and enabling women's meaningful participation.

Livelihood Opportunities

Natural resource governance significantly impacts livelihood opportunities, and gender plays a crucial role in shaping these outcomes. Women's livelihoods are often closely linked to natural resources such as agriculture, fisheries, or forest-based activities. Gender-responsive governance should consider the specific needs and priorities of women's livelihoods, including access to markets, credit, and technical support.

Vulnerabilities and Impacts

Gender intersects with vulnerabilities and impacts related to natural resource management. Women, particularly those in marginalized communities, face distinct challenges due to their gender, including increased risks of violence, displacement, or loss of livelihoods during resource conflicts or environmental changes. Gender-informed governance must address these vulnerabilities and ensure the protection of women's rights and well-being.

Participation and Representation

Inclusive decision-making processes necessitate meaningful participation and representation of diverse gender groups. Engaging women and other marginalized genders in resource governance initiatives fosters inclusive and effective decision-making. It is crucial to create spaces that encourage and support women's participation through measures such as genderbalanced committees, quotas, and capacity-building initiatives.

Gender-Responsive Policies and Institutions

Gender-responsive natural resource governance requires policies and institutions explicitly addressing gender inequalities and promoting women's empowerment. This includes integrating gender perspectives into legal frameworks, developing gender-specific guidelines for resource management, and establishing mechanisms to monitor and enforce gender equality in governance processes.

Collaboration and Partnerships

Gender-inclusive resource governance necessitates collaboration and partnerships among stakeholders, including government agencies, civil society organizations, and local communities. By working together, these actors can share knowledge, resources, and responsibilities to promote gender equality in decision-making and implement sustainable practices.

By examining decision-making processes through a gender lens, natural resource governance can become more equitable, inclusive, and sustainable. Recognizing the influence of gender on power dynamics, knowledge systems, resource access, livelihood opportunities, vulnerabilities, and participation is crucial for promoting gender-responsive policies, institutions, and partnerships that ensure effective and fair management of natural resources.

Environmental Degradation and its Gendered Effects: Evaluating the Impact on Livelihoods

Environmental degradation presents significant challenges to people's livelihoods, and its consequences differ based on gender. Recognizing the gendered aspects of environmental degradation is vital for assessing its impact on livelihoods and designing effective interventions.

Gendered Vulnerability

Environmental degradation affects men and women unequally due to existing gender roles and inequalities. Women often bear the greatest burden of environmental changes because they heavily rely on natural resources for their livelihoods and domestic responsibilities. Limited access to resources, information, and decision-making exacerbates women's vulnerability to environmental degradation.

Economic Disparities

Environmental degradation can exacerbate existing economic disparities between genders. Women, particularly in rural areas, heavily depend on natural resources for income generation. However, degradation can lead to resource scarcity, reducing women's earning opportunities and worsening poverty. Strategies that consider gender disparities should aim to address these issues and create alternative income sources.

Access to Resources

Environmental degradation can further restrict women's access to crucial resources such as land, water, and forests. Discriminatory practices, legal barriers, and cultural norms often impede women's ownership and control over resources, making it challenging for them to adapt to environmental changes. Promoting gender-equitable resource management and land rights is crucial to mitigate the gendered impacts of environmental degradation.

Health and Well-being

Environmental degradation affects the health of both men and women, but women may face specific health challenges due to their roles as primary caregivers and their close interactions with the environment. Addressing women's health needs and ensuring access to healthcare services and information are essential for mitigating the gendered health impacts of environmental degradation.

Coping Strategies

Men and women employ different coping strategies in response to environmental degradation. While men may seek employment opportunities outside affected areas, women often engage in informal and subsistence activities. Understanding these gendered coping strategies is vital for developing interventions that support both men and women in adapting to environmental changes and building resilient livelihoods.

Knowledge and Participation

Women possess valuable knowledge and traditional ecological wisdom that can contribute to sustainable resource management and adaptation strategies. Gender-responsive approaches should recognize and incorporate women's knowledge, expertise, and decision-making power

in environmental governance processes. Ensuring women's meaningful participation in decision-making and providing them with access to information and skill development opportunities are crucial for sustainable livelihoods.

Gender-Responsive Interventions

Effective responses to environmental degradation require interventions that consider gender dynamics. These interventions should address the specific needs and priorities of both men and women, promote gender equality, and improve women's access to resources, technology, and financial services. They should also foster women's leadership and empowerment, enabling their active participation in environmental conservation and livelihood restoration efforts.

Collaborative Partnerships

Addressing the gendered impacts of environmental degradation necessitates collaboration among governments, civil society organizations, and local communities. By working together, stakeholders can combine resources, share knowledge, and coordinate efforts to mitigate environmental degradation and build resilient livelihoods that account for gender considerations.

By evaluating the gendered effects of environmental degradation on livelihoods, policymakers, practitioners, and researchers can develop targeted and gender-responsive strategies to protect vulnerable communities, promote sustainable resource management, and ensure equitable and resilient livelihoods for everyone.

Fostering Inclusivity in Resource Management: Promoting Gender Equity and Resilient Livelihoods

In resource management, it is crucial to prioritize inclusivity and gender equity in order to achieve sustainable and fair results. Recognizing the significance of gender dynamics in resource management practices can lead to resilient livelihoods and ensure an equitable distribution of benefits. This article examines key strategies for fostering inclusivity and promoting gender equity in resource management, ultimately resulting in more effective and sustainable outcomes.

Gender-Sensitive Policies and Frameworks

Developing gender-sensitive policies and frameworks is a fundamental step towards inclusivity in resource management. These policies should address gender disparities, provide equal opportunities and rights for individuals of all genders, and protect women's land and resource rights. By incorporating gender analysis into policy development processes, specific gender gaps and challenges can be identified and addressed.

Gender-Sensitive Policies and Frameworks

Developing gender-sensitive policies and frameworks is a fundamental step towards inclusivity in resource management. These policies should address gender disparities, provide equal opportunities and rights for individuals of all genders, and protect women's land and resource rights. By incorporating gender analysis into policy development processes, specific gender gaps and challenges can be identified and addressed.

Gender-Responsive Institutions and Governance

Establishing gender-responsive institutions and governance structures is pivotal for fostering inclusivity in resource management. This entails promoting gender equality within resource management institutions, establishing gender-balanced committees, and integrating gender considerations into decision-making processes. By institutionalizing gender-responsive practices, resource management becomes more inclusive and effective.

Equitable Access to Resources and Economic Opportunities

Ensuring equitable access to resources and economic opportunities is vital for gender equity in resource management. Women often encounter barriers such as limited access to land, credit, technology, and markets. Addressing these barriers through targeted interventions, such as securing land rights, improving access to financial services, and supporting women's entrepreneurship, enhances their participation in sustainable resource management and livelihood activities.

Knowledge Sharing and Capacity Building

Promoting knowledge sharing and capacity building among diverse gender groups is key to inclusive resource management. Training programs, workshops, and mentoring initiatives can enhance the skills and capacities of both men and women. Sharing best practices and lessons

learned fosters a stronger collective knowledge base, contributing to more sustainable resource management outcomes.

Addressing Gender-Based Violence and Challenging Norms

Gender-based violence and harmful social norms hinder inclusive resource management. Tackling these challenges involves creating safe spaces, raising awareness about genderbased violence, and challenging discriminatory norms. Engaging men and boys as allies in promoting gender equality is crucial for transforming social norms and fostering inclusivity.

Integrating Indigenous and Local Knowledge:

Integrating indigenous and local knowledge systems is paramount for inclusive resource management. Indigenous and local communities possess valuable traditional ecological knowledge that can contribute to sustainable resource practices. Respecting and integrating their perspectives and practices leads to more resilient livelihoods and improved resource management outcomes.

Promoting inclusivity and gender equity in resource management is crucial for achieving sustainable and fair outcomes. By adopting gender-sensitive policies, empowering women, fostering inclusive governance, ensuring equitable resource access, promoting knowledge sharing, challenging harmful norms, and integrating indigenous knowledge, we can establish resource management practices that benefit everyone. Through these efforts, we can achieve resilient livelihoods and contribute to the long-term conservation and sustainable use of our natural resources.

Empowerment Strategies for Women and Marginalized Groups: Enhancing Participation in Natural Resource Management

Promoting the empowerment of women and marginalized groups is crucial to achieve natural resource management that is inclusive and sustainable. By enhancing their participation and addressing the challenges they face, we can unlock their potential, promote fair decision-making, and ensure the long-term preservation of our natural resources. This article explores effective strategies for empowering women and marginalized groups, as well as ways to increase their involvement in natural resource management.

Increasing Awareness and Building Capacity

Creating awareness about the importance of gender equality and the valuable contributions of women and marginalized groups in natural resource management is vital. Conducting educational campaigns, workshops, and training programs can help build capacity and empower individuals with the knowledge and skills needed to actively engage in decision-making processes.

Ensuring Equitable Access to Resources

Equal access to resources such as land, water, and forests is a fundamental aspect of empowerment. By addressing discriminatory practices and policies that restrict access for women and marginalized groups, we can establish a level playing field. Securing land tenure rights, improving access to credit and financial services, and providing technological resources are critical in enabling active participation in natural resource management.

Enhancing Representation and Participation:

Establishing platforms and mechanisms that enable meaningful participation of women and marginalized groups in decision-making processes is crucial. This can be achieved by establishing inclusive committees, task forces, and community-based organizations. It is essential to ensure that their voices are heard, their opinions are valued, and their perspectives are integrated into resource management plans and policies.

Promoting Networking and Collaboration:

Encouraging networking and collaboration among women, marginalized groups, and relevant stakeholders is key to empowerment. Creating spaces for knowledge sharing, exchanging experiences, and offering mutual support can strengthen their collective capacity and open opportunities for collaboration in natural resource management initiatives. Engaging with civil society organizations, academic institutions, and government agencies can further enhance their influence and impact.

Developing Financial Support Mechanisms

Access to financial resources often poses significant challenges for women and marginalized groups. Developing financial support mechanisms such as microfinance programs, grants, and tailored loans can empower them to undertake sustainable resource management projects.

Additionally, providing technical assistance and mentoring programs can help build their entrepreneurial skills and increase their chances of success.

Advocating for Gender-Responsive

Policies and Legislation: Advocacy for gender-responsive policies and legislation at local, national, and international levels is crucial for empowering women and marginalized groups. These policies should address gender disparities, ensure equal rights and opportunities, and promote inclusive decision-making processes in natural resource management. Engaging with policymakers, civil society organizations, and advocacy groups can drive policy changes and institutionalize gender equality.

Addressing Social and Cultural Barriers

Social and cultural norms often hinder the participation of women and marginalized groups in resource management. It is important to challenge and transform these norms through community dialogues, awareness campaigns, and educational programs. Engaging men and community leaders as allies and advocates for gender equality can help dismantle barriers and foster more inclusive practices.

Empowering women and marginalized groups is essential for achieving sustainable and inclusive natural resource management. By implementing strategies such as increasing awareness, ensuring equitable resource access, enhancing representation, promoting collaboration, developing financial support mechanisms, advocating for gender-responsive policies, and addressing social and cultural barriers, we can enhance their participation and establish resource management systems that are more equitable and resilient. Empowered individuals contribute their unique perspectives, knowledge, and skills, leading to better decision-making processes and the sustainable conservation of our natural resources.

Policy Implications: Integrating Gender and Livelihood Considerations for Sustainable Resource Governance

Incorporating gender and livelihood considerations into resource governance policies is vital for attaining sustainable and fair results. It is crucial to acknowledge the distinct roles, needs, and experiences of men and women in communities dependent on resources, ensuring that policies and practices address their specific challenges and contribute to their well-being. This article examines the policy implications of integrating gender and livelihood considerations into resource governance, with a focus on promoting sustainable development and fostering inclusive decision-making processes.

Policy Development Responsive to Gender

Policy makers should adopt a gender-responsive approach during the formulation of resource governance policies. This involves conducting gender analysis to identify and comprehend the differing impacts of policies on men and women. By integrating gender considerations from the outset, policies can address gender disparities, promote gender equality, and ensure that both men and women equally benefit from resource governance initiatives.

Facilitating Meaningful Participation

Facilitating the meaningful participation of women and marginalized groups in decisionmaking processes is crucial for sustainable resource governance. Policies should include mechanisms to ensure their inclusion and representation in governance structures, committees, and decision-making forums. This can be achieved through quotas, targeted outreach programs, capacity-building initiatives, and the creation of safe and supportive spaces to encourage their engagement.

Supporting Diversification of Livelihoods

Resource governance policies should acknowledge the significance of diversifying livelihoods, particularly for women in resource-dependent communities. Policies should support the development of alternative income-generating activities, vocational training, and entrepreneurship opportunities to reduce reliance on finite natural resources. This can enhance economic resilience, improve gender equality, and contribute to long-term sustainable development.

Ensuring Secure Land and Resource Rights

Securing land and resource rights is pivotal for gender equality and sustainable resource governance. Policies should address gender disparities in land ownership, access, and control, ensuring that women have equal rights and opportunities in resource management. Establishing legal frameworks to safeguard women's land and resource rights, including inheritance rights, communal tenure systems, and mechanisms to resolve land disputes, is essential.

Investing in Social Infrastructure and Services:

Resource governance policies should prioritize investments in social infrastructure and services that benefit women and marginalized groups. This includes providing access to education, healthcare, clean water, and sanitation facilities. Improved social infrastructure enhances their well-being, reduces the burden of unpaid care work, and creates opportunities for their active participation in resource governance and decision-making processes.

Enhancing Data Collection and Analysis

Policies should give priority to the collection and analysis of gender-disaggregated data to inform evidence-based decision-making in resource governance. This includes data on resource use patterns, employment, income, and access to services. Robust data collection methods and monitoring systems assist policymakers in understanding gender-specific needs, tracking progress, and identifying areas that require targeted interventions and policy adjustments.

Building Capacity and Raising Awareness

Investing in capacity-building programs and awareness campaigns is critical for effectively implementing gender-responsive resource governance policies. This encompasses training programs on gender mainstreaming, gender analysis, and inclusive decision-making processes. Building the capacity of policymakers, government officials, civil society organizations, and community leaders fosters a deeper understanding of gender issues and ensures the effective implementation of policies sensitive to gender concerns.

Integrating gender and livelihood considerations into resource governance policies is indispensable for achieving sustainable and inclusive outcomes. By adopting genderresponsive policy development, ensuring meaningful participation, supporting livelihood diversification, securing land and resource rights, investing in social infrastructure and services, enhancing data collection and analysis, and building capacity and awareness, policymakers can promote gender equality, enhance livelihoods, and foster sustainable resource governance. These policy implications lay the foundation for inclusive and equitable resource management that benefits all members of resource-dependent communities and contributes to long-term sustainable development.

Advancing Environmental Justice: Bridging Gaps between Gender, Livelihoods, and Resource Management

To achieve equitable and sustainable outcomes, it is crucial to bridge the gaps between gender, livelihoods, and resource management in the pursuit of environmental justice. This article explores the importance of integrating these elements to promote environmental justice by addressing systemic inequalities and empowering marginalized communities.

Understanding the Gendered Dimensions of Environmental Justice

Environmental justice involves addressing environmental challenges and their unequal impacts on different genders. It acknowledges that women and marginalized groups often experience the greatest consequences of environmental degradation and face limited access to resources and decision-making processes. To advance environmental justice, policies and practices must adopt a gendered perspective that recognizes the unique needs, experiences, and contributions of different genders in resource management and livelihood activities.

Promoting Livelihoods in Harmony with the Environment

Sustainable livelihoods lie at the heart of environmental justice. Policies and initiatives should create opportunities for marginalized communities to engage in environmentally sustainable and economically viable livelihood activities. This entails promoting alternative income-generating endeavours, supporting sustainable agricultural practices, and fostering entrepreneurship in sectors that prioritize environmental stewardship. By integrating gender considerations into livelihood programs, we can address the specific challenges faced by women and marginalized groups and empower them to become agents of change.

Ensuring Access to Resources and Decision-Making

Equitable access to resources and decision-making processes is essential for achieving environmental justice. Policies should strive to eliminate gender-based barriers that hinder access to land, water, forests, and other natural resources. Additionally, it is crucial to enhance the representation and participation of women and marginalized communities in resource management and governance structures. This can be accomplished by implementing inclusive policies, establishing gender-balanced committees, and providing capacity-building opportunities to ensure their meaningful involvement in decision-making processes.

Addressing Intersectionality and Multiple Forms of Discrimination

Environmental justice must acknowledge and address the intersections between gender and other forms of discrimination, such as race, ethnicity, socioeconomic status, and indigenous identity. Policies should be designed to tackle the compounded challenges faced by individuals who experience multiple layers of marginalization. By adopting an intersectional approach, we can ensure that environmental justice initiatives are inclusive and responsive to the diverse needs and experiences of all affected communities.

Promoting Environmental Education and Awareness

Promoting environmental education and awareness is closely intertwined with environmental justice. Policies should prioritize educational programs that enhance environmental literacy, particularly among women and marginalized groups. This includes providing access to information, training on sustainable practices, and awareness campaigns that highlight the interconnections between environmental issues, gender inequalities, and livelihoods. Empowering communities with knowledge and awareness is crucial for their active participation in environmental decision-making and the pursuit of sustainable resource management practices.

Collaborating with Communities and Stakeholders

True environmental justice necessitates collaborative efforts involving communities, civil society organizations, academia, and policymakers. Policies should facilitate partnerships and platforms for meaningful engagement and collaboration. By including diverse perspectives, local knowledge, and traditional practices, we can foster inclusive and community-led approaches to resource management and environmental justice.

Bridging the gaps between gender, livelihoods, and resource management is paramount in advancing environmental justice. By integrating gender considerations, promoting sustainable livelihoods, ensuring access to resources and decision-making, addressing intersectionality, promoting environmental education, and fostering collaboration, policies can contribute to equitable and sustainable outcomes. Environmental justice requires acknowledging and addressing the specific challenges faced by marginalized communities, empowering them as active participants in decision-making processes, and promoting sustainable practices that benefit both people and the environment.

Paving the Way for a Gender-Inclusive Future: Pathways to Transform Natural Resource Management.

To create a future that is inclusive of all genders, it is crucial to explore strategies that can bring about transformation in the management of natural resources. This article examines the importance of integrating gender perspectives and promoting gender equality in natural resource management, with a focus on identifying key pathways for change.

Recognizing Gender Inequality in Natural Resource Management

Gender inequality is widespread in the management of natural resources, often resulting in women facing obstacles and limited opportunities for participation. Acknowledging this disparity is essential for establishing an approach to resource management that is inclusive and equitable. By recognizing the specific challenges faced by women and acknowledging their unique contributions, we can lay the groundwork for transformative shifts.

Promoting Gender Equality and Empowerment

Gender equality is at the core of a future that embraces all genders in natural resource management. Policies and practices should aim to dismantle discriminatory norms, practices, and barriers that hinder women's full engagement. By empowering women through access to resources, involvement in decision-making processes, and leadership positions, we can foster a more diverse and balanced natural resource management sector.

Establishing Gender-Responsive Institutions and Policies

Transforming natural resource management requires the establishment of institutions and policies that are responsive to gender considerations. This entails integrating gender perspectives into the design, implementation, and evaluation of policies, programs, and projects. By incorporating gender perspectives across all levels of decision-making, we can ensure that women's voices are heard, and their needs are effectively addressed.

Enhancing Women's Participation and Representation

Increasing the participation and representation of women in decision-making processes is vital for an inclusive future. This can be achieved through measures such as implementing quotas, providing targeted capacity-building programs, and offering mentoring initiatives. By creating an enabling environment that values and supports women's engagement, we can leverage their knowledge, skills, and perspectives for more effective and sustainable natural resource management.

Investing in Gender-Responsive Research and Data

Investing in research and data collection that takes gender into account is crucial for making informed decisions and developing policies. By generating data that is disaggregated by sex and conducting gender analysis, we can gain a better understanding of the specific needs and challenges faced by women in natural resource management. This knowledge can inform evidence-based interventions and ensure that policies are tailored to address gender disparities.

Promoting Gender-Responsive Practices and Technologies

Integrating gender perspectives into practices and technologies is instrumental in transforming natural resource management. This involves promoting approaches to resource extraction, conservation, and restoration that are responsive to gender considerations. By taking into account gender-specific needs and capabilities in the design and implementation of practices and technologies, we can enhance their effectiveness and promote sustainable outcomes.

Fostering Gender-Responsive Partnerships and Collaboration

Collaboration and partnerships play a crucial role in driving transformative change in natural resource management. By fostering partnerships that are responsive to gender considerations among government agencies, civil society organizations, academia, and communities, we can leverage collective knowledge and resources. Collaborative efforts can lead to the co-creation of solutions that address gender disparities, shared learning, and the scaling up of successful interventions.

Creating a gender-inclusive future in natural resource management requires dedicated efforts to address gender inequality and promote gender equality. By recognizing gender disparities, promoting empowerment, establishing gender-responsive institutions and policies, enhancing women's participation and representation, investing in gender-responsive research, promoting gender-responsive practices and technologies, and fostering collaborative partnerships, we can transform natural resource management into a field that is more inclusive, sustainable, and equitable. Embracing a gender-inclusive future holds the potential to unlock the full potential of women, foster resilient ecosystems, and ensure the long-term well-being of communities and the environment.

11.4 SUMMARY

The examination of gender and livelihood issues in the management of natural resources exposes significant disparities in access, control, and decision-making processes. These disparities underscore the pressing need to address inequalities and promote equal opportunities across genders. Implementing measures that enhance resilience and support sustainable livelihoods, particularly for vulnerable populations, becomes imperative. Recognizing the diverse experiences of different gender groups, considering intersecting factors, becomes crucial in adopting inclusive approaches tailored to address the specific challenges faced by marginalized communities.

Unravelling the gendered perspectives and dynamics that shape natural resource governance becomes essential in establishing more inclusive and equitable decision-making structures. Assessing the gendered impacts of environmental degradation on livelihoods emphasizes the importance of developing strategies that alleviate these consequences and foster sustainable practices. The promotion of gender equity and livelihood resilience becomes pivotal in facilitating sustainable development and enhancing the well-being of communities.

Empowering women and marginalized groups through active involvement in resource management processes, decision-making, and benefit-sharing is vital for their empowerment and the achievement of inclusive and sustainable outcomes. Integrating gender and livelihood considerations into resource governance frameworks is indispensable to ensure sustainability, equity, and the realization of environmental objectives.

To bridge the gap between gender, livelihoods, and resource management, it becomes necessary to address unequal power relations, advocate for fair distribution of resources, and safeguard the well-being of both society and the environment. Advancing a gender-inclusive approach to the management of natural resources becomes fundamental in attaining gender equality, promoting sustainable livelihoods, and conserving natural resources.

Exploring future pathways that prioritize these objectives will shape the trajectory of resource management practices, paving the way for a more equitable, resilient, and sustainable future for all. Recognizing the interconnectedness of gender, livelihoods, and resource management

is crucial, prompting transformative actions that drive social, economic, and environmental justice.

11.5 GLOSSARY

Gender equality: The principle of equal rights, opportunities, and treatment for all genders, without discrimination or bias.

Resilient livelihoods: Livelihoods that are adaptable, sustainable, and able to withstand and recover from shocks, disruptions, or changes in the environment or socio-economic conditions.

Social justice: The fair and equitable distribution of resources, opportunities, and privileges in society, ensuring that all individuals have equal rights and access to basic needs.

Vulnerability: The susceptibility of individuals or groups to harm, risks, or negative impacts due to various factors, such as socio-economic status, gender, or environmental changes.

11.6 ANSWER TO CHECK YOUR PROGRESS

- 1. How can gender disparities in natural resource management be addressed?
 - a) By disregarding gender issues and focusing solely on resource management
 - b) By promoting equality between genders and empowering women
 - c) By restricting women's access to resources to maintain balance
 - d) By excluding women from decision-making processes
 - Ans: b
- 2. How can policymakers address gender disparities in resource access and control?
- a) By focusing on economic disparities and income generation.
- b) By implementing gender-blind policies and frameworks.
- c) By promoting gender-responsive policies and institutions.
- d) By restricting women's access to resources for environmental conservation.

Ans: C

- 3. How does gender impact livelihood opportunities?
- a) Gender restricts women's access to education and economic opportunities.
- b) Gender influences men's roles and expectations in livelihood experiences.

c) Gender exacerbates economic disparities in resource-dependent communities.

d) Gender shapes knowledge and expertise in natural resource management.

Ans: a

4. What role can women play in sustainable resource management in India?

a) Women have no significant role in sustainable resource management in India.

b) Women's contributions to sustainable resource use and conservation in India are undervalued.

c) Women are solely responsible for resource management decisions in India.

d) Women's voices are marginalized in decision-making processes in India due to lack of expertise.

Ans: b

5. What is the goal of integrating gender perspectives in natural resource management to promote environmental justice?

a) Address systemic inequalities

b) Increase resource exploitation

c) Maintain existing power imbalances

d) Exclude marginalized communities

Ans: a

11.7 REFERENCES

Adeola, O. (2020). *Empowering African women for sustainable Development*. Palgrave Macmillan.

Retrieved from https://www.iiste.org/Journals/index.php/JCSD/article/view/54040.

11.8 TERMINAL QUESTIONS

1. What are the challenges related to gender and livelihood in the context of natural resource management? Discuss the gender disparities in access to and control over resources, the gendered division of labor, gender-based violence and insecurity, and the impacts of climate change.

2. How does environmental degradation impact livelihoods differently based on gender?

3. What are the implications of intersectionality for policy and programming? Discuss the need for customized interventions that consider the specific challenges faced by different gender groups.

4. How can resilient livelihood strategies be developed to address vulnerabilities in natural resource-dependent livelihoods?

UNIT 12 - COMMUNITY BASED NATURAL RESOURCE MANAGEMENT

12.1 OBJECTIVES

12.2 INTRODUCTION

12.3COMMUNITY BASED NATURAL RESOURCE MANAGEMENT

12. 4SUMMARY

12.5 GLOSSARY

12.6 ANSWER TO CHECK YOUR PROGRESS

12.7 REFERENCES

12.8 TERMINAL QUESTIONS

12.1 OBJECTIVES

After studying this unit, you would be able to:

- 1. To examine in detail the theoretical aspects of Community Based Natural ResourceManagement.
- To illustrate the key characters and typology of Community Based Natural Resource Management.
- 3. To examine in brief the strategies to develop Community Based Natural Resource Management.

12.2 INTRODUCTION

Community Based Natural Resource Management (CBNRM) is an approach that prioritizes the involvement of local communities in the governance of natural resources such as water, forests, rangeland, fisheries, wildlife, and biodiversity. The main objective of CBNRM is to create favorable conditions and incentives for local resource users to benefit economically while ensuring the sustainable conservation of natural resources. The unit begins by providing a concise overview of the definition, goals, key assumptions, aims, objectives, and historical background of CBNRM. It then delves into the different types of CBNRM participation and strategies for improving its effectiveness. The unit also highlights the challenges faced in implementing CBNRM and discusses the advantages and limitations associated with this approach. Additionally, it explores the role of gender in natural resource management and presents success stories exemplifying the positive outcomes of CBNRM. The unit concludes with a brief summary of CBNRM, followed by a glossary, references, and terminal questions for further exploration.

12.3 COMMUNITY BASED NATURAL RESOURCE MANAGEMENT

To study the Community Based Natural Resource Management it is mandatory to go through the Natural resource Management. Natural resource Management is a discipline that deals with issues related with exploitation of natural resources such as land, water, soil, plants and animals, emphasizing on how these affects the quality of present generation as well as the future ones. It is intricately interrelated with the concept of sustainable development, a principle that should form the basis for land management and environmental governance throughout the world in the coming years to ensure sustainability of human kind and other species. Thus natural resource management is the optimum utilization of natural resource by maintaining the balance of natural environment for sustainable utilization and development. The management of these resources is essential due to their limited availability and the rapid growth of the population. It is crucial to mitigate the detrimental impacts on the environment caused by the excessive exploitation and utilization of these resources.

Target 9, Goal 7 of the Millennium Development Goals "Ensures Environmental Sustainability". The indicators linked to this target are: Forest cover and biodiversity, Sustainable energy, water depletion and water pollution. The approaches applied to Natural resource Management are: Integrated Approach, Adaptive Approach and Precautionary Approach. In Integrated Approach one has to adopt all the integrations ranging from molecular level, genetic level, regional level as well as the climatic level. In this we have to integrate all kind of strategies to save ecological system. Adaptive Approach is related with adaptive point of view. It deals with how the changes in management are introduced for considering which are predicted in the future. Precautionary Approach like developing various institutes and developing planning at regional and national level results in precautionary Approach.

Conservation of natural resources is mainly achieved by the establishment of national parks. These national parks fail to protect the resources having fences and guard. While the natural resources protected by the local people of the region results in better conservation of the resources. But protectionist conservation assumes that local people use natural resources destructive and irrational ways, and causes degradation of environment. Thusto conserve natural resource there is need that the local people should be educated and should have knowledge of the environment. So, the Community Based Natural Resource Management (CBNRM) is the better alternative to conserve the environment. In Community Based Natural Recourse Management the conservation is done by the local people of the community. The CBNRM is a people-centered approach to natural resource governance like conservation of water, forests, rangeland, fisheries, wildlife and other biodiversity. Community Based Natural Resource Management (CBNRM) is a participatory approach to managing natural resources that emphasizes the active

involvement of indigenous peoples, local communities, and resource users in decision-making processes. This approach promotes the establishment of community-based monitoring systems and information networks, led by indigenous peoples and local community organizations. These systems enable communities to assess their well-being and monitor the condition of their territories and natural resources, using a combination of traditional knowledge and innovative tools and methods. CBNRM not only empowers people but also fosters the preservation of cultural and natural diversity. It recognizes the interdependence between the physical environment and the community, acknowledging that the well-being of both is interconnected.

The CBNRM approach was developed as a solution to address the issue of the tragedy of the commons in rural communities of developing countries. Its primary objective is to combine conservation goals with the generation of economic benefits for these communities. Essentially, CBNRM involves the management of natural resources in rural areas by a collective group of individuals who share a distinct identity and utilize communal facilities.

The overarching aim of CBNRM is to achieve three main objectives in rural areas: environmental conservation, community empowerment, and economic development. This approach operates on several key assumptions:

- Local people possess a deeper understanding of their local environment's ecology, making them more inclined to engage in resource conservation efforts.
- Conservation activities will only be undertaken by communities if the benefits derived from such efforts outweigh the costs associated with conservation.
- People are more likely to conserve resources that directly impact their quality of life and well-being.

CBNRM was designed to address the challenges faced by rural communities in developing countries by combining conservation efforts with economic benefits. By actively involving Indigenous peoples, local communities, and resource users, this approach seeks to achieve environmental sustainability, empower communities, and foster economic growth. When the local people's quality of life is enhanced, their efforts and commitment to ensure the future well-being of the resource are also enhanced(Ahir, 2007).

History

CBNRM is not new, but rather, what rural societies have been doing for protection and development of their environment is all included as the Community Based Natural Resource Management Program. For generation, local people and local rural people have look after their natural environment as forest, fisheries, agricultural land, grasslands etc. Since 1970s and 80s academics emphasized that rural people are familiar with the local environment so they are most suited to conserve their environment, with some extra-government support. Thus we can say that that CBNRM is not new but it is active since the historical time periods. Although CBNRM is active since long time but still yet to take off to its full capacity there is need of awareness and building of strategy that could benefit the environment and also rural people.

Aim of Community Based Natural Resource Management

Community Based Natural Resource Management deals with overall use of natural resources in rural areas by a group of people with a distinct and self defined identity. The major objectives of CBNRM are:

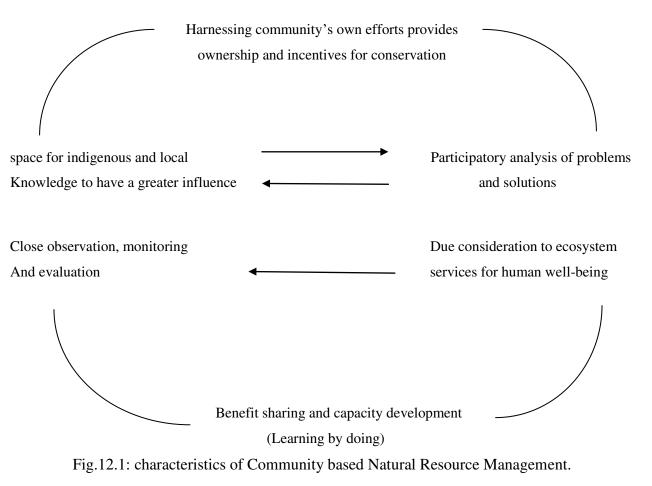
- 1. Achieve the charitable contribution of communities in a program that include long-term solution to problems arising from the use of natural resources.
- 2. Provide suitable institutions in which resources can be lawfully managed and exploited by local people for their own benefit like income, employment and production of meat.
- 3. The management of wildlife resources is placed under the custody and control of resident peoples.
- 4. Provide technical and financial assistance to communities that join the program.

The essential characteristics of CBNRM that ensure long-term sustainability and success across various contexts are as follows:

- i. **Decentralization:** The transfer of decision-making authority and control over natural resources from central government to local communities is crucial. Local rural groups should be actively involved in the planning, monitoring, and implementation of initiatives.
- ii. Environmental Facilitation: Communities must have legislative rights over their land and resources to effectively make management decisions. It is essential to ensure that

their rights are secure and protected by the government. Additionally, law enforcement support is necessary to combat illegal encroachment and other threats to the environment.

- iii. **Strong Management:** The success of CBNRM depends on the presence of clear and robust rules that govern the use of natural resources. These rules should specify how, when, and in what quantities the resources can be utilized.
- iv. **Mutual Partnership:** CBNRM requires collaboration and engagement of multiple stakeholders at regional, national, and international levels. Partnerships facilitate resource influence, provide support for implementation, and foster collective action.
- v. Balanced Costs and Benefits: To sustain the effectiveness of CBNRM, it is vital to establish appropriate incentives and conditions for resource users. The costs associated with managing the resources should not exceed the benefits derived from the initiatives. This balance ensures that the local community remains engaged and motivated, preventing them from abandoning the project or resorting to more exploitative activities that yield higher profits (Hussain, 2008).



Types of Participation of CBNRM

- 1. Passive Participation
- 2. Participation in Information giving
- 3. Consultation participation proceedings
- 4. Participation for Material Incentives
- 5. Interactive participation
- 6. Functional Participation
- 7. Self-Participation

1. **Passive Participation**: People being told what has happened and what is going to happen. There is unilateral announcement without listening to peoples responses.

2. **Participation in Information Giving**: In this there are questionnaire surveys and in this local people are usesonly to give answers. People do not influence proceedings.

3. **Participation by Consultation**: In this people are consulted and external agent or expert listens to views. External agentdefines both problems and solution and may modify these in the view of people's responses.

4. **Participation for Material Encouragement**: People provide resources-for example, labour -in return for food, cash or other material incentives. Much in-situ research comes under this category.

5. **Interactive Participation**: Interceptive participation as the name suggest is the joint analysis, leads to formation of plans and formation of new local groups or strengthening the existing ones. Involve use of interdisciplinary methodology, learning process and multiple perspectives. These groups take control over local decision.

6. **Functional Participation**: In this people form groups and also some externally initiated committees that work according to the objectives assigned in the beginning of the assigned project. In this participation people join the project in the middle not in the initial stages.

7. **Self Mobilization**: In this external institution are involved. They look after the unequal distribution of resources and challenges (Khullar, 2003).

Strategies to Improve Community Based Natural Resource Management

- 1. Understand and Describe Socio-ecological System
- 2. Set Up and Communicate a Clear Vision
- 3. Build on Local Association
- 4. Plan Ahead
- 5. Develop Rules for Resource Use
- 6. Converse the Vision plan and Rules
- 7. Develop Management Capability
- 8. Investment in Initial Stages of Initiatives
- 9. Observe and Learn all the Time
- 10. Build Lasting Incentives

1. Understand and Describe Socio-ecological System: Baseline studies should be conducted to understand the local history, dynamics, ecological and economic strength and weaknesses of CBNRM. Local capacity of region is developed by involving local people.

2. Set Up and Communicate a Clear Vision: Clear vision facilitates mutual understanding and gives purpose.

3. **Build on Local Association**: Work on local association results in development of knowledge networks and results in knowledge exchange and learning and increases the flexibility of local organizations.

4. **Plan Ahead**: Setting goals and engaging in strategic planning is a crucial component of the adaptive management cycle. It is necessary to create a comprehensive conservancy management plan, a land-use plan, and a management and development plan. These plans should incorporate valuable input from stakeholders and employ a combination of advanced technology and simpler, traditional methods.

5. **Develop Rules for Resource Use**: In areas with weak property rights, rules are there that excludes "outsiders" from using local resources. So in this situation rules could be made along with penalties when they are broken. Rules and code of conduct are key components of common property management system.

6. **Converse the Vision plan and Rules**: Communication vision, plan and rules take place at four levels: a) Dialogue, b) reflection on history like folk culture, drama, music etc. c) diffusion of new knowledge. Frequent communication and information meeting with local people should be conducted time to time.

7. **The Develop Management Capability**: The capability for ecosystem management is essential for the development of good governance structure. These capabilities could be developed by training courses, planning processes etc.

8. **Investment in Initial Stages of Initiatives**: Though CBNRM should be independent of donor fund but still in the initial stages there is need of funding that should be done from the national governments grants.

9. **Observe and learn all the Time**: Observing and monitoring is essential in CBNRM. There are three main objectives: a) to learn about ecosystem management by feedback and adaptation, b) to monitor the process and activities of local people and investors, c) to assess the outcomes, strategies, and human well-being.

10. **Build Lasting Incentives**: Solid incentives are essential for on-going natural resource management and continuous function of local institutions (Gautam, 2021)

Challenges of Community Based Natural Resource Management Incomplete

Information:There is complication system, it is difficult to collect and analyze all the information that might influence a given initiatives.

Complex System: Natural resource managementis highly complex and interconnected. These systems are influenced by a variety of ecological, geophysical, social, cultural, political and economic factors.

Change in Environmental Conditions: Owing to changing climates, environmental damage from the overuse of pesticides, slash and burn farming and many other causes, people who depend on the land for their livelihoods are suffering. Altering circumstances make ecosystems less expected, leaving people that rely on those ecosystems helpless (Reid, 2016)

Advantages of Community Based Natural Resource Management

- 1. Local people and communities participation in natural resource management results in the maintenance or growth of stocks of natural resources.
- 2. Communities Based Natural resource Management results in the development of employment among the local people.
- 3. Communities Based Natural resource Management projects results in the Capacitybuilding of the society of the whole.
- 4. Community Based Natural resourceManagement offer direct benefits (mostly cash benefit) to the members and also to local people of the community.
- 5. Majority of the Community participation in Natural Resource Management programs are conducted in rural areas this result in increase in investment in rural areas.
- 6. CBNRM makes possible the use of local language and opinion and designing plans, programmes and projects.
- 7. CBNRM results in the enhancement of employment of opportunities with private sector.
- 8. Community Based Natural resource Management produce opportunities to expand local economy, and integration into the market place.
- 9. Community Based Natural Resource Management assists in facilitating the integration of marginalized section.
- 10. Community Based Natural Resource Management enhances empowers marginalized section of society and local ownership by providing opportunities to acquire skills, knowledge and experience.

Limitations of Community Based Natural Resource Management

- 1. The number of people agreeing to join the CBNRM is very less
- 2. To demarcate the boundaries of resources that are to be looked after in CBNRM are very difficult.
- 3. The administrative structure of CBNRM program is very intricate which often creates hurdles in execution of such programs.
- 4. Local people participation in such CBNRM is long-term engagement of the society which is often very difficult.

5. Engagement of community people is possible only when people of the community follow the leader direction. It is very difficult for a leader to lead a group for a long time.

In spite of the limitation, the advantages of community-based natural resource management are very capable to help and move forward both conservation and poverty-reduction goals (World Neighbour, 2022).

Gender Role in Natural Resource Management

Women face disparities in accessing information and resources and are underrepresented in policy development and decision-making processes. Gender analysis in Natural Resource Management (NRM) focuses on understanding the distinct roles that men, women, boys, and girls play in relation to accessing, managing, and controlling natural resources. Women, particularly those from marginalized backgrounds, bear a greater burden from the negative consequences of resource mismanagement. It is crucial for all NRM initiatives to consider the ecological and sociological aspects, specifically addressing gender dynamics within NRM. Women in rural areas across the developing world play a significant role in utilizing natural resources. Enhancing the education of rural women can be instrumental in effectively managing natural resources.

The objective of attaining sustainable use and management of natural resources can only be accomplished by empowering and building the capacity of women through initiatives such as education, healthcare provision, accessible technology, and employment opportunities. To achieve this, policymakers, planners, and development workers need to have a comprehensive understanding of the varying roles of men and women in agriculture and Natural Resource Management (NRM). They should also recognize the importance of incorporating traditional knowledge, division of labor, and traditional practices between men and women in decisionmaking processes. A holistic approach to NRM is essential, one that addresses gender differences and needs while ensuring the sustainable utilization of land, water, and forest resources. (Hardin, 1968)

Success stories of Community Based Natural Resource Management

1) Amrita Devi Bishnoi award for wildlife conservation: She belonged to the Khejrali village and made a group of 363 people in 1731 who sacrificed their lives for the protection of Khejri trees. These khejri trees provides shades to the people, fodder for the animals, its pods are edible and wood is used as fuel by the villagers, its roots fix nitrogen and other nutrient in the soil thus increase fertility of the soil and acts as barrier in further desertification of Thar desert. Thus, these Khejri trees acts as life line for the Thar desert. 11 September is a very important landmark in the history of the India's movement of environment. In 1730, in a small desert village near Jodhpur, about 363 courageous Bishnoi tribal women resisted the cutting down of Khejri trees, by the king's men who would use its wood in construction purpose of Mahrangarh fort of Maharaja Abhay Singh. The morning of September 11, The Amrita Devi with her three daughters rushed out of their house and protested against them. Then Amrita Devi and her three daughters hold the Khejri trees and declared that even if she sacrificed her life to save just one tree, it would be a good deal. The firm men chopped through her body and her daughter's body to cut the trees. The news spread like wildfire and 363 Bishnois from 49 villages became martyrs that day. When the king came to know about this dreadful news, he ordered his men to stop the felling of trees. He apologized to the community and ordered prohibiting forever the cutting of trees and hunting of animal in the Khejri Village. Protection is still valid today and Bishnoi people are fiercely guiding their environment.

2) Chipko Movement of Tehri Garwal: Founder of Chipko Movement was Sunder Lal Bahuguna. He covered the length and breadth of India to spread awareness about "Save Himalayas". He started the movement in 1970s to save forests of HenvalGhati region. He also emphasized on protection of sustainable livelihood and anti-liquor movement and Dalit assertion movement. It was started against the reckless deforestation which resulted in devastation in Alaknananda River and also Landslides and Land Subsidence. In this both male and female played an important role including Gaura Devi, Suraksha Devi, Sudesha Devi, Virushka Devi etc. This movement was inspired from Amrita Devi Bishnoi Movement and further inspired the whole world. This movement slows down the rapid deforestation. Increase the social-awareness and the need to save trees. In Chipko Movement women participated

actively and also known as **eco-feminist** movement. This leads to rise in same type of movement in other parts of India. Appiko movement is one of it's kind started in Uttara Kannada district of Karnataka, Silent Valley movment in Palakkad district of Kerala, Narmada BachaoAndolan in Gujrat and Anti-Tehri Dam movement.

a) **Appiko Movement**: The Chipko Andolan of Uttarakhand inspired the people of Uttara Kannada district of Karnataka Province and started the same movement to save the forest and environment. In September 1983 women, men and children hugged the trees. In local language known as appiko means to get stick. This movement brings the awareness in the whole of the south India

b) **Silent Valley Movement**: started in Silent Valley in the Palakkad district of Kerala of evergreen Tropical Forest. Movement was started in 1973 by an NGO Kerala Satra Sahitya Prasad to save Silent Valley from uncontrolled construction of hydroelectric project.

c) **Narmada BachaoAndolan**: It was started in 1980s, organized by farmers, environmentalist, native tribe and human right activist of Madhya Pradesh against the projects of Narmada River. Sardar Sarovar Dam was the first point form where this movement started. In this movement there was hunger strike, rallies, court action etc.

d) **Tehri Dam Conflict**: This was led by Sunder Lala Bahuguna as an anti Tehri Dam movement in 1980s till 2004. It was against the displacement of inhabitants and environmental consequences.

3) **A.K.Banerjee- Arbari Forest Range**: Arabari forests are found in Midnapore district of West Bengal. The policing and surveillance methods for the protection of Sal forests were totally failed. Then in 1972 a forest officer came, he was a good visionary, he joined the local people with the conservation process of the Arabari forest range of about 1,272 hectares forest land. In return villagers were given employment in silviculture and were given 25% benefit from the forest products. They were allowed to gather firewood and fodder against nominal payment. Due to active participation of the local community people with the movement there was remarkable revival of the Arabari Sal forest range. The value of forest products increases to 12.5 crore.

Challenges faced by activist advocating environmental Conservation

1) **Increasing Deforestation:** Large scale deforestation of the forest led to shortage of firewood, water for drinking and irrigation.

2) **Lack of Mass Support**: Listeners were available but the hard workers for the movement were not readily available.

3) **Resistance from Government**: The biggest challenge for most of the environmentalist was the attitude of the government agencies and loop hole form the side of the government in implementing the environmental laws.

4) **Criminal Prosecution**: One of the biggest problems is that, these environmentalists are arrested during their agitation on the charges of unlawful assembly and put behind the bars.

Way Forward:

1) Any environmentalist if wants to be successful in conserving the environment then there is need that he should cross the ideological barriers in outreach.

2) For the local people to save their environment then they should look after their agriculture and livelihood as they are likened with the forest. So, there is need that the community people should draw support from various groups as ecology is the permanent economy.

3) If someone wants to be a popular and active environmentalist as Sunder Lal Bahuguna and Amrita Devi then one need to be rooted and bring difference in the environment of their respective region in which he or she is living.

12.4 SUMMARY

Community-Based Natural Resource Management (CBNRM) is an approach to natural resource governance that involves the full participation of indigenous peoples, local communities, and resource users. It aims to achieve environmental conservation, community empowerment, and economic development in rural areas. CBNRM recognizes the importance of local knowledge and traditional practices in sustainable resource management. Natural resource management is the discipline that deals with the exploitation of natural resources and its impact on the present and future generations. It emphasizes sustainable development and the need to balance resource utilization and environmental conservation. The Millennium Development

Goals, particularly Goal 7 on environmental sustainability, highlight the importance of indicators such as forest cover, biodiversity, sustainable energy, and water management. CBNRM overcomes the "tragedy of the commons" by combining conservation objectives with economic benefits for rural communities. It relies on the active participation of local people who are familiar with the local environment and have a vested interest in its preservation. CBNRM employs various approaches, including integrated, adaptive, and precautionary approaches to resource management. The establishment of national parks for conservation purposes has limitations, as they often fail to protect resources due to inadequate fencing and guarding. CBNRM, on the other hand, involves the local community in resource conservation, resulting in better outcomes. However, there is a need for education and awareness among local people to ensure sustainable resource management. CBNRM faces challenges such as incomplete information, complex systems, and changing environmental conditions. Strategies to improve CBNRM include understanding the socio-ecological system, setting a clear vision, building on local associations, planning ahead, developing rules for resource use, and investing in the initial stages of initiatives. CBNRM has several advantages, including the maintenance or growth of natural resource stocks, employment generation, capacity building, and direct benefits to community members. It also promotes investment in rural areas, local language and knowledge integration, and the empowerment of marginalized sections of society. Gender plays a crucial role in natural resource management, and gender analysis is important to address the unequal access and participation of women. Sustainable resource management requires capacity building and empowerment of women through education, healthcare, technology, and employment opportunities.CBNRM has been successful in various cases, such as the Amrita Devi Bishnoi movement for tree conservation, the Chipko Movement in Tehri Garhwal, and the Arabari Forest Range conservation in West Bengal. These success stories demonstrate the power of community involvement in natural resource management.

In conclusion, CBNRM is an effective approach to natural resource management that involves the full participation of local communities, indigenous peoples, and resource users. It promotes environmental conservation, community empowerment, and economic development while recognizing the importance of local knowledge and gender equity. Despite challenges, CBNRM has proven successful in various contexts and holds great potential for sustainable resource management.

12.5 GLOSSARY

CBNRM: Community Based Natural Resource Management.

Chipko Movement: A grassroots environmental movement that originated in the Tehri Garhwal region of India in the 1970s. The movement aimed to protect forests, promote sustainable livelihoods, and raise awareness about environmental issues.

Eco-feminist: Eco-feminist is one of the branches of Feminism and political ecology. The feminist thinker thinks that the participation of women in the program and movement of environment degradation programs is the need of the hour.

Khejri Trees: These are most common in desert areas. It can easily grow without much water. Its bark is used in medicine, leaves and wood as fuel and fodder, increase the fertility of soil by adding nutrient from its roots and hold the soil by its roots thus acts as barrier in further increase of desert.

Self-Mobilization: Involves the involvement of external institutions to address challenges and address unequal distribution of resources in CBNRM.

Silviculture: Silviculture is the art and science of manipulating the products of forest and increasing the wild life.

12.6 ANSWER TO CHECK YOUR PROGRESS

Q.1 In CBNRM, C stands for

a) Community

b) Consumer

d) Collective

c) Communal

Ans. a) Community

Q.2 In Millennium Development Goal which Target is related with CBNRM

a) Target 8	b) Target 7
c) Target 9	d) Target 10

Ans. c) Target 9		
Q.3 Among the goals mentioned belo, which goal is associated with CBNRM		
a) Public Dealing	b) Environment Conservation	
c) Water Resource Development	d) Animal Life.	
Ans. b) Environment Conservation.		
Q.4 Among the various key characteristic, which characteristic belong to CBNRM		
a) Mutual Partnership	b) Asian Studies	
c) Urban development	d) Rural development	
Ans. a) Mutual Partnership		
Q. 5 Which one is not the part of strategies to improve the CBNRM		
a) Plan Ahead	b) Build on Local association	
c) Build Lasting Incentives	d) Resource Enhancement	
Ans. d) Resource Enhancement		
Q.6 Complex System is a?		
a) Key Characteristic of CBNRM	b) Goal of CBNRM	
c) Challenges of CBNRM	d) Strategies of CBNRM	
Ans.c) Challenges of CBNRM		
Q.7 Founder of Chipko Movement		
a) Sunder Lal Bahuguna	b) Amrita Devi Bishnoi	
c) A.K. Banerjee	d) T.R. Sharma	
Ans. a) Sunder Lal Bahuguna		

Q. 8 Khejri Tree is related with	
a) A.K.Banerjee	b) Suder Lal Bahuguna
c) Kamal Tripathi	d) Amrita Devi Bishnoi
Ans.d) Amrita Devi Bishnoi	
Q. 9 A.K. Banerjee is related with	
a) Dry Deciduous Forest	b) Arbari Forest Range
c) Mountainous Forest	d) Tea Plantation
Ans. b) Arbari Forest Ranges	
Q.10 CBNRM mainly works for	
a) Rural people	b) Urban people
c) Suburb people	c) Senior Citizens
Ans. a) Rural people	

12.7 REFERENCES

Ahir, R. (2007). Geography, Spectrum Books Publication Pvt. Ltd. (New Delhi), Pp. 560-567.

Gautam, A (2021). Geography of Resources: Exploitation. Conservation and Management, Sharda Pustak Bhawan Pryagraj Publication, pp. 545-548.

Hardin G. (1968). Tragedy of the commons. *Science* **162**, pp.1243–1248.

Hulme D. and Murphree M. (1999). Communities, wildlife and the "new conservation" in

Africa. Journal for International Development 11, pp. 277–285.

Hussai, M. (2008). *Geography of India*, McGraw Hill Education (India) Private Limited, pp. 15.21 to 15.25.

Khullar, D.R. (2003). ISC Geography, New Delhi, Kalyani Publishers, pp. 320-324

Reid, (2016). Ecosystem and Community- Based Adaptation: Learning form community development, 8 (1), 4-9. http://doi/10.1080/17565529,2023.1034233.

World Neighbour (2022), Community-based Natural Resources Management, https://www.wn.org/what-we-do/community-based-natural-resource-mangemnet/ Retrieved on 20/06/2023.

12.8 TERMINAL QUESTIONS

Q.1 Briefly discuss various characteristic and strategies of Community Based Natural Resource Management.

Q.2 Discuss the typology of Community Based Natural Resource Management.

Q.3 Examine the various Strategies and Challenges of Community Based Natural Resource Management.

Q.4 What are the various advantages of Community Based Natural Resource Management?

Q.5 Discuss the limitation and success stories of Community Based Natural Resource Management.





UTTARAKHAND OPEN UNIVERSITY

Teenpani Bypass Road, Behind Transport Nagar, Haldwani- 263139, Nainital (Uttarakhand) Phone: 05946-261122, 261123; Fax No. 05946-264232 Website: www.uou.ac.in; e-mail: info@uou.ac.in Toll Free No.: 1800 180 4025